

#### ATTACHMENTS DISTRIBUTED UNDER SEPARATE COVER

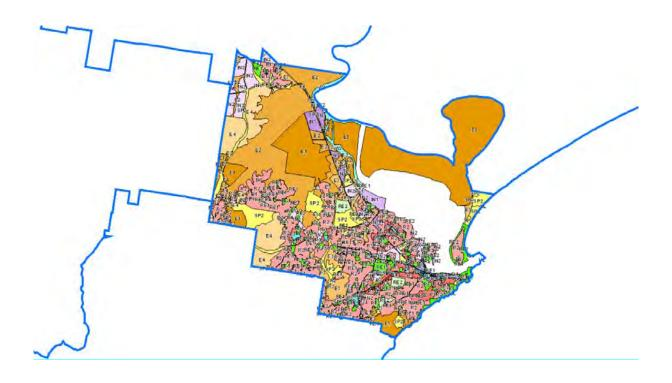
# CCL 27/10/2020 - ENDORSEMENT OF HERITAGE AMENDMENTS TO NEWCASTLE LOCAL ENVIRONMENTAL PLAN 2012

PAGE 3 ITEM-78 Attachment A: Planning Proposal – Heritage

Amendments

# Ordinary Council Meeting 27 OCTOBER 2020





# Planning Proposal –Amendments to Schedule 5 Environmental Heritage

Proposed Amendments to Newcastle Local Environmental Plan 2012
Instrument | Schedule | Mapping

Version 1 | Council endorsement

October 2020



## **CONTENTS**

Summary of p	proposal1
Background.	1
Site	1
Part 1 - Objec	tives or intended outcomes2
Part 2 - Expla	nation of provisions2
Part 3 - Justif	ication21
Section A	A - Need for the planning proposal21
Section	B - Relationship to strategic planning framework21
Section (	C - Environmental, social and economic impact27
Section	D - State and Commonwealth interests27
Part 4 - Mappi	ing28
Part 5 - Comn	nunity consultation29
Part 6 - Projec	ct timeline29
Appendices	
Appendix A:	Removal of Items from Part 1 of the Heritage Schedule
Appendix B:	Amendment to Items in Part 1 of the Heritage Schedule
Appendix C:	Additional Items to Part 1 of the Heritage Schedule
Appendix D:	Table of Heritage items of 'State nominated' significance listed on Schedule 5 of the Newcastle LEP 2012, Heritage NSW, 5 July 2019

- Appendix E: Heritage Council State Heritage Register Committee Minutes Special Meeting of 28 September 2017
- Appendix F: Plan of Subdivision of Lot 401 DP 1197237 & Lot 1 DP1221878, Registered 08.01.2019
- Appendix G Letter from Heritage NSW confirming listing of Toll Cottage on SHR, 26 June 2020
- Appendix H: Plan of Subdivision of Lot 2, 4 & 6 DP 1226551 and Lot 1000 DP 1095836, Registered 01.03.2019
- Appendix I: Letter from Heritage NSW confirming listing of Segenhoe Flats on SHR, 2 July 2020
- Appendix J: Plan of Subdivision of Lot 128 DP 773588 & Lot 20 DP 1217043, Registered 22.08.2016.
- Appendix K: Development application referral response letter to DA2016/2015 from Katrina Stankowski, NSW Office of Environment & Heritage, 22 July 2016
- Appendix L: Heritage Impact Statement, Landscape Management Plan & Archaeological Excavation Reports for 3 Murray Dwyer Circuit, Mayfield West
- Appendix M: Plan of Subdivision of Lot 51 DP270249, Registered 21.09.2017 & Plan of Subdivision of Lot 105 DP270249, Registered 2.03.2018
- Appendix N: Plan of Subdivision of Lot 71 DP1257089 and Lot 72, DP1257089, Registered 12.12.2019

### **Heritage Amendments**

#### **Summary of Proposal**

This Planning Proposal aims to correct various anomalies, errors and misdescriptions in Schedule 5 Environmental Heritage of the Newcastle Local Environmental Plan (NLEP) 2012. The heritage maps are updated where relevant.

#### **Background**

The NLEP 2012 lists almost 700 heritage items, eight heritage conservation areas and 23 archaeological sites within Schedule 5 Environmental Heritage.

Since gazettal of the NLEP in 2012, incorrect property descriptions and item names have become apparent in the schedule. The listing of a number of items are required to be amended to be consistent with their new listing on the State Heritage Register (SHR) or require removal due to the heritage significance being compromised or lost with demolitions to the buildings.

A new item is also recommended to be included in the NLEP 2012 to ensure the instrument accurately reflects the current heritage in Newcastle.

#### **Site**

The planning proposal applies to multiple parcels of land, all of which are identified in 'Part 2-Explanation of Provisions' and attached to this planning proposal. 'Part 4 – Mapping' of this planning proposal indicates which LEP maps will be required to be amended.

#### Part 1 - Objectives or Intended Outcomes

The intent of the planning proposal is to correct anomalies, errors and misdescriptions where present and update Schedule 5 Environmental Heritage of NLEP 2012 to reflect the current heritage of Newcastle. The schedule will be updated so that certain items will be made consistent with the SHR or removed if they no longer hold heritage significance. In addition, the planning proposal recommends a new item for inclusion in the schedule to the NLEP 2012.

#### **Part 2 - Explanation of Provisions**

The planning proposal includes an amendment to Schedule 5 Environmental Heritage of NLEP 2012.

There are four main components to this Planning Proposal:

- Removal of five items from Part 1 of Schedule 5
- Amendment to a number of existing Part 1 Heritage listings including:
  - change in the level of significance of items (ie local, State nominated or State) to reflect the State Heritage Register
  - amendment to various item names or descriptions to better reflect the item
  - changes to the maps of some items to better reflect the item.
- A new item proposed to be included as new Part 1 Heritage Items to reflect the State Heritage Register.
- Amendment to one item from "Part 3 Archaeological Sites" in Schedule 5 of the NLEP 2012

### 1. Summary of Amendments to Schedule 5 of the Newcastle LEP 2012

Schedule 5 of the Newcastle LEP is required to be amended to better reflect the item and to be consistent with the listings in the State Heritage Register (SHR) and the State Heritage Inventory (SHI).

The proposed amendments are summarised as follows:

Change to	Sch	nedu	le 5 l	NLE	<b>20</b> 1	12 Ite	em N	o (He	erita	ge ite	ems	of 'S	tate'	and	<b>'Sta</b>	te no	omin	ated	' sig	nific	ance	on t	he S	HR)			
Heritage Item	46	126	369	370	371	372	374	375	376-386	387	400	417	418	433	434	443	450	455	465 - 472	476	478	501	506	579	692	705	A7
1. Change to Item Name	X	X	X	X	X	X	X	X	X	X	X	X	X	X	X	X	X		X	X	X		X	X			X
2. Change to Address									X								X		X						X		X
3. Change to Property Description			X	X					X								X	X	X			X			X		X
4. Change to Significance				X																	X						
5. Change to Item No									X										X								
6. Change to LEP Heritage Map			X	X					X				X	X			X	X	X			X				X	
7. Create new heritage item in LEP																										X	

Change to Heritage Item	Sche	edule s	5 NLEP	2012	ltem r	o (Her	ritage i	tems	of 'Loc	cal' sig	gnifica	nce or	the S	HI)				
	29	88	201	291	356	357	389	390	415	430	432	498	504	555	683	684	692	703
8. Remove heritage item	X										X		X		X	X		
9. Change to Address					X	X			X								X	X
10. Change to Property Description					X	X			X	X							X	X
11. Change to Significance		X	X	X			X	X				X		X				
12. Change to LEP Heritage Map	X				X				X	X	X		X		X	X	X	

### 2. Amendment to Part 1 of Schedule 5 Environmental heritage (see Appendix A for mapping)

The following items are proposed to be removed from the schedule:

Item No	Current Item Name	Current Item Suburb	Current Item Address	Map Sheet	Justification
Item 29	Residence	Bar Beach	10 Parkway Avenue	Remove item from Map Sheet HER_004G	The heritage significance of the building has been compromised by its demolition.
Item 432	TPI House (former Mackie's Warehouse)	Newcastle	231 King Street	Remove item from Map Sheet HER_004G	The heritage significance of the building has been compromised by its demolition.
Item 504	Former Newcastle Co-operative Store	Newcastle West	854 Hunter Street	Remove item from Map Sheet HER_004G	The heritage significance of the building has been compromised by its demolition.
Item 683	Wickham Railway Station	Wickham	Hannell Street	Remove item from Map Sheet HER_004G	The heritage significance of the building has been compromised by its demolition.
Item 684	Wickham Signal Box	Wickham	Hannell Street	Remove item from Map Sheet HER_004G	The heritage significance of the building has been compromised by its demolition.

# 3. Amendment to Part 1 of Schedule 5 Environmental heritage (see Appendix B for any items requiring mapping)

The following items require amendments:

Item No	Current Item Name	Current Item Suburb	Current Item Address	Proposed Changes	Justification
Item 46	Broadmeadow Locomotive Depot	Broadmeadow	25 and 35 Cameron Street	Change "Item name" to be "Broadmeadow Railway Locomotive Depot".	Make consistent with SHR.  The item name should be amended to correct description and make consistent with SHR (database ID: 5011955): <a href="https://www.environment.nsw.gov.au/heritageapp/ViewHeritageItemDetails.aspx?ID=5011955">https://www.environment.nsw.gov.au/heritageapp/ViewHeritageItemDetails.aspx?ID=5011955</a>
Item 88	Former signalman's cottage	Cooks Hill	12 Laman Street	Change "Significance" from "State nominated" to "Local"	<ul> <li>Item not nominated by NSW Heritage Council as State significant.</li> <li>Make consistent with SHR.</li> <li>APPENDIX D - refer to attached table provided by Heritage NSW on 5 July 2019 which confirms in red text that the item is 'Not nominated' on the State Heritage Register.</li> <li>The heritage item meets SHR assessment criteria for local significance.</li> </ul>
Item 126	AA Company House	Hamilton	195 Denison Street	Change "Item name" to be " <u>Australian</u> <u>Agricultural Company</u> <u>Mine Manager's</u> House".	Make consistent with SHR.  The item name should be amended to correct anomaly and make consistent with SHR (database ID: 5056743): <a href="https://www.environment.nsw.gov.au/heritageapp/ViewHeritageItemDetails.aspx?ID=5056743">https://www.environment.nsw.gov.au/heritageapp/ViewHeritageItemDetails.aspx?ID=5056743</a>
Item 201	Former Regent Picture Theatre	Islington	80 Maitland Road	Change "Significance" from "State nominated" to "Local"	Item not nominated as State significant - Refused by NSW Heritage Council  Make consistent with SHR.  • APPENDIX E - refer to Point 3.5, Item 3.h on p.9 of Heritage Council State Heritage Register Committee Minutes – Special Meeting of 28 September 2017 which confirms its removal from the deferred nominations list.  The heritage item meets SHR assessment criteria for local significance.

Item No	Current Item Name	Current Item Suburb	Current Item Address	Proposed Changes	Justification
Item 291	Former migrant camp	Mayfield West	609 Maitland Road	Change "Significance" from "State nominated" to "Local"	<ul> <li>Item not nominated by NSW Heritage Council as State significant.</li> <li>Make consistent with SHR.</li> <li>APPENDIX D - refer to attached table provided by Heritage NSW on 5 July 2019 which confirms in red text that the item is 'Not nominated' on the State Heritage Register.</li> <li>The heritage item meets SHR assessment criteria for local significance.</li> </ul>
Item 356	Rankin Park Hospital	New Lambton Heights	2 Lookout Road	<ul> <li>Change "Address" to be "38 Lookout Road"</li> <li>Change "Property description" to be "Lot 2, DP 1228246".</li> <li>Change site boundary of item on map sheet HER_004F.</li> </ul>	Incorrect property description.  The item is located on land which has been recently subdivided into separate lots with new property addresses. The resultant lot created for the Hunter Medical Research Institute at 29 Kookaburra Circuit, New Lambton Heights (Lot 1, DP 1228246) is not within the curtilage of the item and needs to be outside the boundary of the heritage listing.  • APPENDIX F - refer to Plan of Subdivision of Lot 401 DP 1197237 & Lot 1 DP1221878, Registered 08.01.2019.  The item address, property description and the boundary should be amended to correct anomaly and make consistent with SHI number 2170885. <a href="https://www.environment.nsw.gov.au/heritageapp/ViewHeritageItemDetails.aspx?ID=2170885">https://www.environment.nsw.gov.au/heritageapp/ViewHeritageItemDetails.aspx?ID=2170885</a>
Item 357	Remnant garden – Croudace House	New Lambton Heights	2, 14 and 20 Lookout Road	<ul> <li>Change "Address" to be "38, 14 and 20 Lookout Road"</li> <li>Change "Property description" to be "Lot 2, DP 1228246; SP 60845; Lot 1, DP 1240695".</li> </ul>	Incorrect property description.  The item is located on land which has been recently subdivided into separate lots with new property addresses.  • APPENDIX F - refer to Plan of Subdivision of Lot 401 DP 1197237 & Lot 1 DP1221878, Registered 08.01.2019.  The item address and property description should be amended to correct anomaly and make consistent with SHI number 2171586. <a href="https://www.environment.nsw.gov.au/heritageapp/ViewHeritageItemDetails.aspx?ID=2171586">https://www.environment.nsw.gov.au/heritageapp/ViewHeritageItemDetails.aspx?ID=2171586</a>

Item No	Current Item Name	Current Item Suburb	Current Item Address	Proposed Changes	Justification
Item 369	Former David Cohen & Co Warehouse	Newcastle	50 Bolton Street	<ul> <li>Change "Item name" to be "Former David Cohen &amp; Co Warehouse (Bolton Street Car Park Facade &amp; Side Wall)".</li> <li>Change "Property description" to be "Part Lot 1, DP 601267".</li> <li>Change site boundary of item on map sheet HER_004K.</li> </ul>	Incorrect property description.  Make consistent with SHR.  The item name, property description and the boundary should be amended to correct anomaly and make consistent with SHR and its associated curtilage plan (database ID: 5044991): <a href="https://www.environment.nsw.gov.au/heritageapp/ViewHeritageItemDetails.aspx?ID=5044991">https://www.environment.nsw.gov.au/heritageapp/ViewHeritageItemDetails.aspx?ID=5044991</a> • With reference to the SHR, the curtilage of this heritage item does not include the section of car park located on the same lot immediately south of the Former David Cohen & Co Warehouse building, and the SHR item name is quite different and so should be included in Schedule 5 of the NLEP 2012.
Item 370	Toll Cottage (former Rose Cottage)	Newcastle	51 Bolton Street	<ul> <li>Change "Item name" to be "Toll Cottage (formerly Rose Cottage)"</li> <li>Change "Property description" to be "Part Lot 394, DP 747410".</li> <li>Change "Significance" from "Local" to "State"</li> <li>Change site boundary of item on map sheet HER_004K.</li> </ul>	Incorrect property description.  Make consistent with SHR.  The item name, heritage significance, property description and the boundary should be amended to correct anomaly and make consistent with SHR and its associated curtilage plan (database ID: 5050461): <a href="https://www.environment.nsw.gov.au/heritageapp/ViewHeritageItemDetails.aspx?ID=5050461">https://www.environment.nsw.gov.au/heritageapp/ViewHeritageItemDetails.aspx?ID=5050461</a> • Appendix G – refer to copy of the letter from Heritage NSW dated 26 June 2020 confirming listing on the SHR.  Note: The existing car parking area at the eastern part of the lot, directly adjacent to Toll Cottage and the sunken courtyard area is within the curtilage of the heritage item and so remains mapped as Item 370 by LEP map sheet HER_004K.
Item 371	Former Newcastle East Public School	Newcastle	58 Bolton Street	Change "Item name" to be "Former Newcastle East Public School (Newcastle Annexe)".	Make consistent with SHR.  The item name should be amended to correct anomaly and make consistent with SHR (database ID: 5011939): https://www.environment.nsw.gov.au/heritageapp/ViewHeritageItemDetails.aspx?ID=5011939

Item No	Current Item Name	Current Item Suburb	Current Item Address	Proposed Changes	Justification
Item 372	Customs House	Newcastle	1 Bond Street	Change "Item name" to be "Newcastle Customs House".	Make consistent with SHR.  The item name should be amended to correct anomaly and make consistent with SHR (database ID: 5051282): <a href="https://www.environment.nsw.gov.au/heritageapp/ViewHeritageItemDet_ails.aspx?ID=5051282">https://www.environment.nsw.gov.au/heritageapp/ViewHeritageItemDet_ails.aspx?ID=5051282</a>
Item 374	Macquarie House	Newcastle	8 Church Street	Change "Item name" to be "Macquarie House (Church and Watt Street Terrace Group)".	Make consistent with SHR.  The item name should be amended to correct anomaly and make consistent with SHR and its associated curtilage plan (database ID: 5053343): <a href="https://www.environment.nsw.gov.au/heritageapp/ViewHeritageItemDetails.aspx?ID=5053343">https://www.environment.nsw.gov.au/heritageapp/ViewHeritageItemDetails.aspx?ID=5053343</a> • With reference to the SHR, this heritage item forms part of a group, and so this name should be included in Schedule 5 of the NLEP 2012.
Item 375	Courthouse	Newcastle	9 Church Street	Change "item name" to be "Former Newcastle Court House".	Make consistent with SHR.  The item name should be amended to correct anomaly and make consistent with SHR (database ID: 5045560): <a href="https://www.environment.nsw.gov.au/heritageapp/ViewHeritageItemDetails.aspx?ID=5045560">https://www.environment.nsw.gov.au/heritageapp/ViewHeritageItemDetails.aspx?ID=5045560</a> Need to add 'former' to item name to avoid confusion with new replacement courthouse that opened in 2015 at 343 Hunter Street, Newcastle. The former Newcastle Court House has been vacant since its replacement opened and is currently being repurposed as an international campus for the Tokyo based Nihon University.

Item No	Current Item Name	Current Item Suburb	Current Item Address	Proposed Changes	Justification
Item 376, 377, 378, 379, 380, 381, 382, 383, 384, 385 and 386	Buchanan Terrace and footpath	Newcastle	10 Church Street 12 Church Street 14 Church Street 16 Church Street 20 Church Street 22 Church Street 24 Church Street 26 Church Street 28 Church Street 30 Church Street	<ul> <li>Change "Item name" to be "Buchanan Terraces and footpath (Church and Watt Street Terrace Group)".</li> <li>Change "Address" to be "10, 12, 14, 16, 18, 20, 22, 24, 26, 28 and 30 Church Street"</li> <li>Change "Property Description" to be "Lots 1-9, DP 24188; Lots A and B DP 420090".</li> <li>Change "Item no" to be "I376".</li> <li>Change site boundary to combine items together under "I376" on map sheet HER_004K.</li> </ul>	Combine items together consistent with SHR.  Group the items together into one item and the item name should be amended to correct anomaly and make consistent with SHR and its associated curtilage plan (database ID: 5053343): <a href="https://www.environment.nsw.gov.au/heritageapp/ViewHeritageItemDetails.aspx?ID=5053343">https://www.environment.nsw.gov.au/heritageapp/ViewHeritageItemDetails.aspx?ID=5053343</a> • With reference to the SHR, this heritage item forms part of a group, and so this name should be included in Schedule 5 of the NLEP 2012.
Item 387	Grand Hotel	Newcastle	32 Church Street	Change "Item name" to be "Grand Hotel (Church and Watt Street Terrace Group)".	Make consistent with SHR.  The item name should be amended to correct anomaly and make consistent with SHR and its associated curtilage plan (database ID: 5053343): <a href="https://www.environment.nsw.gov.au/heritageapp/ViewHeritageItemDetails.aspx?ID=5053343">https://www.environment.nsw.gov.au/heritageapp/ViewHeritageItemDetails.aspx?ID=5053343</a> • With reference to the SHR, this heritage item forms part of a group, and so this name should be included in Schedule 5 of the NLEP 2012.

Item No	Current Item Name	Current Item Suburb	Current Item Address	Proposed Changes	Justification
Item 389	No 1 Lee Wharf Building A	Newcastle	3C Honeysuckle Drive	Change "Significance" from "State nominated" to "Local"	<ul> <li>Item not nominated by NSW Heritage Council as State significant.</li> <li>Make consistent with SHR.</li> <li>APPENDIX D - refer to attached table provided by Heritage NSW on 5 July 2019 which confirms in red text that the item is 'Not nominated' on the State Heritage Register.</li> <li>The heritage item meets SHR assessment criteria for local significance.</li> </ul>
Item 390	No 2 Lee Wharf Building C	Newcastle	13 Honeysuckle Drive	Change "Significance" from "State nominated" to "Local"	Item not nominated by NSW Heritage Council as State significant.  Make consistent with SHR.  APPENDIX D - refer to attached table provided by Heritage NSW on 5 July 2019 which confirms in red text that the item is 'Not nominated' on the State Heritage Register.  The heritage item meets SHR assessment criteria for local significance.
Item 400	Post Office and War Memorial Statue	Newcastle	96-100 Hunter Street	Change "Item name" to be " <u>Former Newcastle</u> Post Office and War Memorial Statue".	Make consistent with SHR.  The item name should be amended to correct anomaly and make consistent with SHR (database ID: 5051298): <a href="https://www.environment.nsw.gov.au/heritageapp/ViewHeritageItemD">https://www.environment.nsw.gov.au/heritageapp/ViewHeritageItemD</a> etails.aspx?ID=5051298  • Need to add 'former' to item name to avoid confusion. This building has been replaced by a new post office facility at 1 Market Street, Newcastle. The site has remained vacant since and is proposed to be adaptively reused for a new commercial use.

Item No	Current Item Name	Current Item Suburb	Current Item Address	Proposed Changes	Justification
Item 415	Remains of AA Co., bridge and fence	Newcastle	280 Hunter Street	<ul> <li>Change "Address" to be "280 and 280A Hunter Street"</li> <li>Change "Property description" to be "Lot 8, DP 1251435; Lot 1, DP 1226551".</li> <li>Change site boundary of item on map sheet HER_004G.</li> </ul>	Incorrect property description.  The item is located on the former Great Northern Railway corridor which has been recently subdivided into separate lots with new property addresses.  • APPENDIX H - refer to Plan of Subdivision of Lot 2, 4 & 6 DP 1226551 and Lot 1000 DP 1095836, Registered 01.03.2019.  The item address, property description and the boundary should be amended to correct anomaly and make consistent with SHI number 2172035. <a href="https://www.environment.nsw.gov.au/heritageapp/ViewHeritageItemDetails.aspx?ID=2172035">https://www.environment.nsw.gov.au/heritageapp/ViewHeritageItemDetails.aspx?ID=2172035</a>
Item 417	Former Frederick Ash Building	Newcastle	357 Hunter Street	Change "Item name" to be "Frederick Ash Building".	Make consistent with SHR.  The item name should be amended to correct anomaly and make consistent with SHR (database ID: 5055387): <a href="https://www.environment.nsw.gov.au/heritageapp/ViewHeritageItemDetails.aspx?ID=5045387">https://www.environment.nsw.gov.au/heritageapp/ViewHeritageItemDetails.aspx?ID=5045387</a>
Item 418	Civic Theatre	Newcastle	373 Hunter Street	Change "Item name" to be "Civic Theatre (Newcastle City Hall and Civic Theatre)".  Change site boundary of item on map sheet HER_004G.	Make consistent with SHR.  The item name and the boundary should be amended to correct anomaly and make consistent with SHR and its associated curtilage plan (database ID: 5052988): <a href="https://www.environment.nsw.gov.au/heritageapp/ViewHeritageItemDetails.aspx?ID=5052988">https://www.environment.nsw.gov.au/heritageapp/ViewHeritageItemDetails.aspx?ID=5052988</a> • With reference to the SHR, the curtilage of this item includes slightly less of Wheeler Place and not any part of 282 King Street. Also, this heritage item forms part of a group, and so this name should be included in Schedule 5 of the NLEP 2012.

Item No	Current Item Name	Current Item Suburb	Current Item Address	Proposed Changes	Justification
Item 430	Civic Park	Newcastle	201 King Street	<ul> <li>Change "Property description" to be "Lot 300, DP 604071; Lot 91, DP 521033; Lot 8, PD 150031, Lots 2, 3 and 4, DP 1237349".</li> <li>Change site boundary of item on map sheet HER_004G.</li> </ul>	Incorrect property description  Lots to be added currently excluded from the mapped item yet are within the curtilage of the item as they form a cohesive part of Civic Park.  The property description and the boundary should be amended to correct anomaly and make consistent with SHI number 2170200 and LEP Schedule 5 Site Address. <a href="https://www.environment.nsw.gov.au/heritageapp/ViewHeritageItemDetails.aspx?ID=2170200">https://www.environment.nsw.gov.au/heritageapp/ViewHeritageItemDetails.aspx?ID=2170200</a>
Item 430	Civic Park	Newcastle	201 King Street	<ul> <li>Change "Property description" to be "Lot 300, DP 604071; Lot 91, DP 521033; Lot 8, PD 150031, Lots 2, 3 and 4, DP 1237349".</li> <li>Change site boundary of item on map sheet HER_004G.</li> </ul>	Incorrect property description  Lots to be added currently excluded from the mapped item yet are within the curtilage of the item as they form a cohesive part of Civic Park.  The property description and the boundary should be amended to correct anomaly and make consistent with SHI number 2170200 and LEP Schedule 5 Site Address. <a href="https://www.environment.nsw.gov.au/heritageapp/ViewHeritageItemDetails.aspx?ID=2170200">https://www.environment.nsw.gov.au/heritageapp/ViewHeritageItemDetails.aspx?ID=2170200</a>
Item 433	City Hall and lamp posts	Newcastle	290 King Street	<ul> <li>Change "Item name" to be "Newcastle City Hall and lamp posts (Newcastle City Hall and Civic Theatre)".</li> <li>Change site boundary of item on map sheet HER_004G.</li> </ul>	Make consistent with SHR.  The item name and the boundary should be amended to correct anomaly and make consistent with SHR and its associated curtilage plan (database ID: 5052988): <a href="https://www.environment.nsw.gov.au/heritageapp/ViewHeritageItemDetails.aspx?ID=5052988">https://www.environment.nsw.gov.au/heritageapp/ViewHeritageItemDetails.aspx?ID=5052988</a> • With reference to the SHR, the curtilage of this heritage item also includes the lamp posts along King Street. Also, this heritage item forms part of a group, and so this name should be included in Schedule 5 of the NLEP 2012.

Item No	Current Item Name	Current Item Suburb	Current Item Address	Proposed Changes	Justification
Item 434	Christie Place (including fountain)	Newcastle	292 King Street	Change "Item name" to be "Christie Place (including fountain — Newcastle City Hall and Civic Theatre)".	Make consistent with SHR.  The item name should be amended to correct anomaly and make consistent with SHR (database ID: 5052988): <a href="https://www.environment.nsw.gov.au/heritageapp/ViewHeritageItemDetails.aspx?ID=5052988">https://www.environment.nsw.gov.au/heritageapp/ViewHeritageItemDetails.aspx?ID=5052988</a> • With reference to the SHR, this heritage item forms part of a group, and so this name should be included in Schedule 5 of the NLEP 2012.
Item 443	Former Nurses' Home	Newcastle	30 Pacific Street	Change "Item name" to be "Former Nurses" Home (Royal Newcastle Hospital – The Club Building)".	Make consistent with SHR.  The item name should be amended to correct anomaly and make consistent with SHR (database ID: 5045481): <a href="https://www.environment.nsw.gov.au/heritageapp/ViewHeritageItemD">https://www.environment.nsw.gov.au/heritageapp/ViewHeritageItemD</a> etails.aspx?ID=5045481  • With reference to the SHR, the item name is quite different and so should be included in Schedule 5 of the NLEP 2012.
Item 450	Former Coutts Sailor Home	Newcastle	16 Bond Street and 88A Scott Street	<ul> <li>Change "Item name" to be "Enterprise Park and former Coutt's Sailors Home".</li> <li>Change "Address" to be "16 Bond Street, 88 and 104 Scott Street".</li> <li>Change "Property description" to be "Lots 1 and 3 DP 1156117; Part Lot 1, DP 706760".</li> <li>Change site boundary of item on map sheet HER_004K.</li> </ul>	Incorrect property description.  Make consistent with SHR.  The item name, address, property description and the boundary should be amended to correct anomaly and make consistent with SHR and its associated curtilage plan (database ID: 5054876): <a href="https://www.environment.nsw.gov.au/heritageapp/ViewHeritageItemDetails.aspx?ID=5054876">https://www.environment.nsw.gov.au/heritageapp/ViewHeritageItemDetails.aspx?ID=5054876</a> • With reference to the SHR, the curtilage of this heritage item also includes Enterprise Park immediately to the south of Newcastle Customs House, and the SHR item name is quite different and so should be included in Schedule 5 of the NLEP 2012.  • Lot 3 DP 1156117 – 88A Scott Street has recently be renumbered 88 Scott Street.

Item No	Current Item Name	Current Item Suburb	Current Item Address	Proposed Changes	Justification
Item 455	Newcastle Railway Station	Newcastle	110 Scott Street	Change "Property description" to be "Part Lot 13 DP 1251435". Change site boundary of item on map sheet HER_004K.	Incorrect property description.  Make consistent with SHR.  The property description and the boundary should be amended to correct anomaly and make consistent with SHR and its associated curtilage plan (database ID: 5044973): <a href="https://www.environment.nsw.gov.au/heritageapp/ViewHeritageItemDetails.aspx?ID=5044973">https://www.environment.nsw.gov.au/heritageapp/ViewHeritageItemDetails.aspx?ID=5044973</a> • With reference to the SHR, the curtilage of this heritage item only includes the station buildings fronting Scott Street and the covered section of the southern platform.  • This heritage item should not include the rest of Newcastle Railway Station to the north and west and the Newcastle Signal Box further to the west which are subject of a separate SHR listing (database ID: 5012122). See proposed new heritage item 705 in section 4 below for further details.
Item 465, 466, 467, 469, 470, 471 and 472	Terrace	Newcastle	50 Watt Street 52 Watt Street 54 Watt Street 56 Watt Street 58 Watt Street 60 Watt Street 62 Watt Street	<ul> <li>Change "Item name" to be "Watt Street terraces (Church and Watt Street Terrace Group)".</li> <li>Change "Address" to be "50, 52, 54, 56, 58, 60 and 62 Watt Street"</li> <li>Change "Property Description" to be "Lots 12-18, DP 24188".</li> <li>Change "Item no" to be "I465".</li> <li>Change site boundary to combine items together under "I465" on map sheet HER_004K.</li> </ul>	Combine items together consistent with SHR.  Group items together into one item and the item name should be amended to correct anomaly and make consistent with SHR and its associated curtilage plan (database ID: 5053343): <a href="https://www.environment.nsw.gov.au/heritageapp/ViewHeritageItemDetails.aspx?ID=5053343">https://www.environment.nsw.gov.au/heritageapp/ViewHeritageItemDetails.aspx?ID=5053343</a> • With reference to the SHR, this heritage item forms part of a group, and so this name should be included in Schedule 5 of the NLEP 2012.

Item No	Current Item Name	Current Item Suburb	Current Item Address		Proposed Changes	Justification
1tem 476	Argyle House	Newcastle	311 Wharf Road	•	Change "Item name" to be "Argyle House (Fanny's Tavern, Australian Agricultural Company Headquarters)".	Make consistent with SHR.  The item name should be amended to correct anomaly and make consistent with SHR (database ID: 5044990): <a href="https://www.environment.nsw.gov.au/heritageapp/ViewHeritageItemDetails.aspx?ID=5044990">https://www.environment.nsw.gov.au/heritageapp/ViewHeritageItemDetails.aspx?ID=5044990</a> • With reference to the SHR, the item name is quite different and so should be included in Schedule 5 of the NLEP 2012.
Item 478	Segenhoe (residential units)	Newcastle	50 Wolfe Street	•	Change "item name" to be "Segenhoe <u>Flats</u> " Change "Significance" from "Local" to " <u>State</u> "	Make consistent with SHR.  The item name and heritage significance should be amended to correct anomaly and make consistent with SHR (database ID: 5061284): <a href="https://www.environment.nsw.gov.au/heritageapp/ViewHeritageItemDetails.aspx?ID=5061284">https://www.environment.nsw.gov.au/heritageapp/ViewHeritageItemDetails.aspx?ID=5061284</a> Appendix I – refer to copy of the letter from Heritage NSW dated 2 July 2020 confirming listing on the SHR.
Item 498	Theatre Royal	Newcastle West	669 Hunter Street	•	Change "Significance" from "State nominated" to "Local"	Item not nominated as State significant - Refused by NSW Heritage Council in Deferred list review  Make consistent with SHR.  APPENDIX E - refer to Point 3.4, Item 3.b on p.8 of Heritage Council State Heritage Register Minutes – Special Meeting of 28 September 2017 which confirms its removal from the deferred nominations list.  The heritage item meets SHR assessment criteria for local significance.

Item No	Current Item Name	Current Item Suburb	Current Item Address	Proposed Changes	Justification
Item 501	Former Castlemaine Brewery	Newcastle West	787 Hunter Street	Change "Property description" to be "Lot 103 DP 1191992". Change site boundary of item on map sheet HER_004G.	Incorrect property description.  The item is located on land which has been recently subdivided into separate lots with new property addresses. The resultant lot created for 12 Stewart Avenue, Newcastle West (Lot 200, DP 1222338) and the new commercial building on which it sits is not within the curtilage of the item and needs to be outside the boundary of the heritage listing. The site boundary of the heritage item should be extended to include the car parking area at the southern end of Lot 103 DP 1191992 as this is within its curtilage.  • APPENDIX J - refer to Plan of Subdivision of Lot 128 DP 773588 & Lot 20 DP 1217043, Registered 22.08.2016.  The property description and the boundary should be amended to correct anomaly and make consistent with SHR (database ID: 5001219): https://www.environment.nsw.gov.au/heritageapp/ViewHeritageItemD etails.aspx?ID=5001219
Item 506	Miss Porter's Residence	Newcastle West	434 King Street	Change "Item name" to be "Miss Porter's <u>House</u> ".	Make consistent with SHR.  The item name should be amended to correct anomaly and make consistent with SHR (database ID: 5051310): <a href="https://www.environment.nsw.gov.au/heritageapp/ViewHeritageItemDetails.aspx?ID=5051310">https://www.environment.nsw.gov.au/heritageapp/ViewHeritageItemDetails.aspx?ID=5051310</a>
Item 555	St Ronans (residence)	The Hill	18 Bingle Street	Change "Significance" from "State nominated" to "Local"	<ul> <li>Item not nominated by NSW Heritage Council as State significant.</li> <li>Make consistent with SHR.</li> <li>APPENDIX K - refer to attached development application referral response letter to DA2016/2015 from Katrina Stankowski, NSW Office of Environment &amp; Heritage dated 22 July 2016 which confirms 'the subject site is not listed on the NSW State Heritage Register and the Division has no record of it being subject to a current or past nomination for State Heritage Register.'</li> <li>The heritage item meets SHR assessment criteria for local significance.</li> </ul>

Item No	Current Item Name	Current Item Suburb	Current Item Address	Proposed Changes	Justification
Item 579	King Edward Park Group (Bogey Hole Public Baths)	The Hill	1A Ordnance Street	Change "Item name" to be " <u>Bogey Hole Public</u> <u>Baths</u> ".	Make consistent with SHR.  The item name should be amended to correct anomaly and make consistent with SHR (database ID: 5053928): <a href="https://www.environment.nsw.gov.au/heritageapp/ViewHeritageItemD">https://www.environment.nsw.gov.au/heritageapp/ViewHeritageItemD</a> etails.aspx?ID=5053928  The item is listed on the SHR separate to the King Edward Park Group on the SHI and so 'King Edward Park Group' should be omitted from the item name in Schedule 5 of the NLEP 2012.
Item 692	Remnant Garden	Mayfield West	1, 2, 4, 5A-5D and 6, 7 and 8 Murray Dwyer Circuit	<ul> <li>Change "Address" to be "2 and 4 Murray Dwyer Circuit"</li> <li>Change "Property description" to be "Lots 103 and 104, DP270249"</li> <li>Change site boundary of item on map sheet HER_004A.</li> </ul>	The heritage significance of the site has been further refined by heritage impact assessment, landscape management plan and archaeological excavation reports related to recent DA approvals for 1 into 10 lot subdivision and associated works. These reports read together confirm that the curtilage of the heritage item should be reduced to only include Lots 103 and 104 of DP270249.  • APPENDIX L – refer to Heritage Impact Statement prepared by Heritas dated January 2014, Landscape Management Plan prepared by Moir Landscape Architecture dated January 2014, and Archaeological Excavation Report prepared by Ecological dated July 2017.  • APPENDIX M - refer to Plan of Subdivision of Lot 51 DP270249, Registered 21.9.2017 & Plan of Subdivision of Lot 105 DP270249, Registered 2.3.2018.
Item 703	Former Civic Railway Station	Newcastle	430 Hunter Street	<ul> <li>Change "Address" to be "430 and 430A Hunter Street"</li> <li>Change "Property description" to be "Lot 71, DP1257089" and "Lot 72, DP1257089"</li> </ul>	Incorrect property description.  The item is located on the former Newcastle Railway corridor which has been recently subdivided into separate lots with new property addresses.  • APPENDIX N - refer to Plan of Subdivision of Lot 71 DP1257089 and Lot 72, DP1257089, Registered 12.12.2019.  The item address and property description should be amended to correct anomaly and make consistent with SHI number 5066927. https://www.environment.nsw.gov.au/heritageapp/ViewHeritageItemDetails.aspx?ID=5066927

#### 4. Additional items to Part 1 of Schedule 5 Environmental Heritage (see Appendix C)

The following items are proposed to be included in the schedule:

Item No.	Suburb	Item Name	Address	Property Description	Significance	Map Sheet
Item	Newcastle	Newcastle Railway	110, 110A, 130, 150 and 150A Scott	Part Lot 13 DP 1251435; Lot 12 DP	State	HER_004K
705		Station (additional	Street and 155 Wharf Road	1251435; Lot 5 DP 1226551; Part Lot 3 DP		
		group)		1226551; Part Lots 10 and 11 DP 1251435		
	Justification:	Create new item in New	castle LEP 2012 to correct anomaly an	d make consistent with existing SHR item and	its associated cu	ırtilage plan
	(database ID: 5	5012122):				
	https://www.en	vironment.nsw.gov.au/h	neritageapp/ViewHeritageItemDetails.as	spx?ID=5012122		
	<ul> <li>The curtil</li> </ul>	age plan of this existing	SHR heritage item includes the parts of	of Newcastle Railway Station (buildings, platfor	ms, former rail tra	ack and former
	Newcastl	e Bus Station) located to	o the north and west of the station build	ings fronting Scott Street and the covered sec	tion of the southe	rn platform. This
	area of th	e subject site proposed	for LEP heritage item 705 is currently in	ncluded in existing LEP heritage item no.455.		•
	<ul> <li>This new</li> </ul>	LEP heritage item 705	also proposes to include a small section	n of recently landscaped area of former rail tra-	ck immediately to	the west of the
				. Although within the curtilage plan of this exis		
			currently identified as a heritage item by		5 5	,
				new LEP heritage item 705 does not include t	he new additions	of the Newcastle
			elevation of the host building.			
	_		· · · · · · · · · · · · · · · · · · ·	g Scott Street and the covered section of the	southern platform	which are

section 3 above for further details.

subject of a separate SHR listing (database ID: 5044973) and are proposed to be retained in the amended Item no.455 in Schedule 5 of the NLEP. See

The item is located on the former Great Northern Railway corridor which has been recently subdivided into separate lots with new property addresses.

• APPENDIX H - refer to Plan of Subdivision of Lot 2, 4 & 6 DP 1226551 and Lot 1000 DP 1095836, Registered 01.03.2019.

### 5. Amendment to Part 3 of Schedule 5 Environmental heritage

The following item requires amendments:

Item No	Current Item Name	Current Item Suburb	Current Item Address	Proposed Changes	Justification
Item A7	Convict lumber yard – stockade site (Coal River Precinct)	Newcastle	92 Scott Street	<ul> <li>Change "item name" to be "Convict Lumber Yard or Stockade Site".</li> <li>Change "Address" to be "92 and 104 Scott Street and 18 Bond Street".</li> <li>Change "Property Description" to be "Part Lot 2, DP 706760; Part Lot 1, DP 706760; Lot 4, DP 11156117".</li> </ul>	Incorrect property description.  Make consistent with SHR.  The item name, address and property description should be amended to correct anomaly and make consistent with SHR (database ID: 5044978): <a href="https://www.environment.nsw.gov.au/heritageapp/ViewHeritageItemDetails.aspx?ID=5044978">https://www.environment.nsw.gov.au/heritageapp/ViewHeritageItemDetails.aspx?ID=5044978</a>

#### Part 3 – Justification

#### **Section A - Need for the planning proposal**

#### 1. Is the planning proposal a result of any strategic study or report?

The subject heritage listings and recommendations were the result of various heritage study reports prepared on behalf of Council by heritage consultants. The studies include the City-Wide Heritage Study 1997. One of the heritage items proposed to be amended was assessed by the Heritage Impact Statement prepared by Heritas dated January 2014, the Landscape Management Plan prepared by Moir Landscape Architecture dated January 2014, and the Archaeological Excavation Report prepared by Ecological dated July 2017. Each of these studies has applied the best practice guidelines of the NSW Heritage Council and the items are assessed against the NSW State Heritage Criteria.

## 2. Is the planning proposal the best means of achieving the objectives or intended outcomes, or is there a better way?

Yes, the planning proposal is the best means of achieving the objectives and outcomes. Amending NLEP 2012 is the only way of altering the schedule and maps. All the matters covered by this planning proposal relate to statutory issues under Part 3 of the *Environmental Planning and Assessment Act*.

#### Section B - Relationship to strategic planning framework

3. Is the planning proposal consistent with the objectives and actions contained within the applicable regional or sub-regional strategy (including the Sydney Metropolitan Strategy and exhibited draft strategies)?

#### **Hunter Regional Plan 2036**

The Hunter Regional Plan 2036 (HRP) is the NSW Government's plan to guide land use planning and infrastructure priorities and decisions over the next 20 years. The plan identifies regionally important natural resources, transport networks and social infrastructure and provides a framework to guide more detailed land use plans, development proposals and infrastructure funding decisions. The plan includes overarching directions, goals and actions as well as specific priorities for each local government area in the Hunter region.

The planning proposal is consistent with Direction 19 of the HRP which seeks to identify and protect the region's heritage. The plan notes cultural heritage is considered important to communities by providing tangible connections to the past and heritage items can also attract tourism, which can contribute to local economies.

#### **Greater Newcastle Metropolitan Plan**

The Greater Newcastle Metropolitan Plan (GNMP) aims to deliver a collaborative framework to achieve a significant part of the Hunter Regional Plan 2036 by identifying the strategies and actions needed to create an integrated metropolitan city, as well as identify and prioritise infrastructure and services needed in catalyst areas.

The Planning Proposal is consistent with strategies and actions to facilitate Outcome 2 — Enhance environment, amenity and resilience for quality of life. In particular, the protection of heritage buildings and places will help retain the distinctiveness of Greater Newcastle's neighbourhoods and celebrate their history and character. It will support Strategy 10 - Create better buildings and great places to 'promote innovative approaches to the creative-use of heritage places, ensuring good urban design preserves and renews historic buildings and places'.

4. Is the planning proposal consistent with the local council's Community Strategic Plan, or other local strategic plan?

#### **Newcastle 2030 Community Strategic Plan**

The Newcastle Community Strategic Plan (CSP) reflects the community's vision for the city and is Council's guide for action. It contains the strategies to be implemented and the outcomes that will indicate achievement of the defined goals. Council adopted the Newcastle 2030 Community Strategic Plan in February 2011. It was revised and updated in 2018. The following relevant strategic directions and their objectives from the Newcastle CSP are addressed in relation to this planning proposal.



Vibrant and Activated Public Places

The planning proposal primarily aligns to the strategic direction 'Vibrant, Safe and Active Public Places' identified within the Newcastle 2030 Community Strategic Plan. In particular, 'Culture, heritage and place are valued, shared and celebrated'. The plan recognises the cultural value of the city and the historic and cultural aesthetics which make it unique. The plan aims to maintain and enhance these qualities as a reflection of civic pride and creative expression.



A Liveable and Distinctive Built Environment

An objective of the planning proposal is to correct anomalies and update the Heritage map and Schedule 5 of the Newcastle LEP 2012 to reflect the current heritage of Newcastle, which supports this direction for 'a built environment that maintains and enhances our sense of identity'.

The planning proposal is consistent with these objectives.

#### **Newcastle Local Strategic Planning Statement**

The Local Strategic Planning Statement (LSPS) was adopted by Council in 2020. It was prepared consistent with the Community Strategic Plan.

The LSPS is a comprehensive land use strategy prepared to guide the future growth and development in Newcastle to 2040 and beyond. It underpins the Local Environmental Plan.

The planning proposal is consistent with the Principles of Priority 10 which seeks to 'ensure known and potential heritage places and values are conserved and contribute to local character and sense of place.'

#### **Newcastle Heritage Policy (2013)**

The Heritage Policy underpins the identification, preservation, conservation, celebration and promotion of the City's rich cultural heritage, based on the principles of the Burra Charter and best practice.

The Policy recognises the importance and diversity of heritage, including: Aboriginal heritage, buildings, structures, precincts, streetscapes, monuments, memorials, moveable heritage, industrial and maritime relics, trees, archaeological sites and artefacts, items in institutional collections, and the cultural landscapes that comprise the environment of the Newcastle local government area.

The Policy is aligned with the Newcastle 2030 Community Strategic Plan, the Heritage Council of NSW *Local Government Heritage Guidelines* 2002, the NSW Heritage Office *Recommendations for Local Council Heritage Management* 2001 (revised 2009) and the Department of Environment and Climate Change NSW *Due Diligence Code of Practice for the Protection of Aboriginal Objects in NSW* 2010.

The planning proposal is consistent with Council's Heritage Policy and NSW legislation.

#### **Newcastle's Heritage Strategy 2020-2030**

The vision for heritage in Newcastle is:

"In 2030, the City of Newcastle will be a leader in local government heritage management by providing outstanding services to the community in a manner which is economically and environmentally sustainable and respects the diversity and significance of local heritage to the people of Newcastle. The City of Newcastle's heritage assets under its care and control will be well regulated and managed with identification, preservation, conservation, celebration and promotion of the city's rich cultural heritage, based on the principles of the Burra Charter and best practice. Thereby reinforcing the city's attractiveness as a heritage tourism destination and strengthening its reputation as a smart, liveable and sustainable global city."

The Heritage Strategy includes actions in relation to assessing potential heritage items on a bi-annual basis and report to council for consideration for exhibition and community consultation. It also requires annual housekeeping reviews of the Heritage Schedule in the LEP and the preparation of planning proposals to keep the LEP heritage schedule up to date as required.

The planning proposal is consistent with Council's Heritage Strategy.

## 5. Is the planning proposal consistent with applicable State Environmental Planning Policies?

Consistency (of the planning proposal) with State Environmental Planning Policies is outlined in the table below.

Table 1 - Consideration of State Environmental Planning Policies

SEPP (Aboriginal Land)	Name of SEPP	Applicable	Consistency
SEPP (Activation Precincts) 2020 SEPP (Affordable Rental Housing) 2009 SEPP (Building Sustainability Index: BASIX) 2004 SEPP (Concurrences and Consents) 2018 SEPP (Concurrences and Consents) 2018 SEPP (Concurrences and Consents) 2018 SEPP (Educational Establishments and Child Care Facilities) 2017 SEPP (Exempt and Complying Development Codes) 2008  SEPP (Gosford City Centre) 2018 SEPP (Housing for Seniors or People with a Disability) 2004 SEPP (Koala Habitat Protection) 2019 SEPP (Koala Habitat Protection) 2019 SEPP (Korein Resorts) 2007 SEPP (Kurnell Peninsular) 1989 SEPP (Major Infrastructure Coordiors) 2020 SEPP (Mining, Petroleum Production and Extractive Industries) 2007 SEPP No 19 (Bushland in Urban Areas) SEPP No 33 (Hazardous and Offensive Development) SEPP PNo 36 (Manufactured No N/A			
SEPP (Activation Precincts) 2020   N/A	` ,		
SEPP (Building Sustainability Index: BASIX) 2004 SEPP (Coastal Management) 2018 SEPP (Concurrences and Consents) 2018 SEPP (Educational Establishments and Child Care Facilities) 2017 SEPP (Educational Codes) 2008  SEPP (Educational Establishments and Child Care Facilities) 2017 SEPP (Exempt and Complying Development Codes) 2008  SEPP (Gosford City Centre) 2018 SEPP (Housing for Seniors or People with a Disability) 2004 SEPP (Infrastructure) 2007 SEPP (Infrastructure) 2007 SEPP (Kurnell Peninsular) 1989 SEPP (Kurnell Peninsular) 1989 SEPP (Major Infrastructure Codes) 2002 SEPP (Mining, Petroleum Production and Extractive Industries) 2007 SEPP No 19 (Bushland in Urban Areas) SEPP No 33 (Hazardous and Offensive Development) SEPP PNo 36 (Manufactured No N/A)		No	N/A
SEPP (Affordable Rental Housing) 2009   SEPP (Building Sustainability Index: BASIX) 2004   SEPP (Coastal Management) 2018   SEPP (Concurrences and Consents) 2018   SEPP (Educational Establishments and Child Care Facilities) 2017   SEPP (Exempt and Complying Development Codes) 2008   SEPP (Goosford City Centre) 2018   SEPP (Gosford City Centre) 2018   SEPP (Housing for Seniors or People with a Disability) 2004   SEPP (Infrastructure) 2007   SEPP (Kocala Habitat Protection) 2019   SEPP (Kosciuszko National Park—Alpine Resorts) 2007   SEPP (Major Infrastructure Corridors) 2020   SEPP (Major Infrastructure Corridors) 2020   SEPP (Mining, Petroleum Production and Extractive Industries) 2007   SEPP No 33 (Hazardous and Offensive Development)   SEPP No 36 (Manufactured)   No N/A   N/A   N/A   N/A   N/A   SEPP No 36 (Manufactured)   No N/A			
Housing) 2009 SEPP (Building Sustainability Index: BASIX) 2004 SEPP (Coastal Management) 2018 SEPP (Concurrences and Consents) 2018 SEPP (Educational Establishments and Child Care Facilities) 2017 SEPP (Exempt and Complying Development Codes) 2008  SEPP (Gosford City Centre) 2018 SEPP (Housing for Seniors or People with a Disability) 2004 SEPP (Kosala Habitat Protection) 2019 SEPP (Kosciuszko National Park—Alpine Resorts) 2007 SEPP (Mijor Infrastructure Corridors) 2020 SEPP (Mijor Infrastructure Corridors) 2030 SEPP No 19 (Bushland in Urban Areas) SEPP No 33 (Hazardous and Offensive Development) SEPP No 36 (Manufactured) No N/A		No	N/A
SEPP (Building Sustainability Index: BASIX) 2004 SEPP (Coastal Management) 2018 SEPP (Concurrences and Consents) 2018 SEPP (Concurrences and Consents) 2018 SEPP (Educational Establishments and Child Care Facilities) 2017 SEPP (Exempt and Complying Development Codes) 2008  SEPP (Building) SEPP (Gosford City Centre) 2018 SEPP (Gosford City Centre) 2018 SEPP (Housing for Seniors or People with a Disability) 2004 SEPP (Infrastructure) 2007 SEPP (Kosciuszko National Park—Alpine Resorts) 2007 SEPP (Kongell Peninsular) 1989 SEPP (Mijor Infrastructure Corridors) 2020 SEPP N 19 (Bushland in Urban Areas) SEPP No 33 (Hazardous and Offensive Development) SEPP No 36 (Manufactured) No N/A			1.47.
Sustainability Index: BASIX) 2004  SEPP (Coastal Management) 2018  SEPP (Concurrences and Consents) 2018  SEPP (Educational Establishments and Child Care Facilities) 2017  SEPP (Exempt and Complying Development Codes) 2008  SEPP (Exempt and Complying Development Codes) 2008  SEPP (Gosford City Centre) No N/A  SEPP (Housing for Seniors or People with a Disability) 2004  SEPP (Infrastructure) 2007  SEPP (Kosla Habitat No No N/A  SEPP (Kosciuszko National Park—Alpine Resorts) 2007  SEPP (Major Infrastructure Corridors) 2020  SEPP (Mining, Petroleum Production and Extractive Industries) 2007  SEPP No 19 (Bushland in Urban Areas)  SEPP No 36 (Manufactured No N/A		No	N/A
SEPP (Coastal Management) 2018 SEPP (Concurrences and Consents) 2018 SEPP (Educational Establishments and Child Care Facilities) 2017 SEPP (Exempt and Codes) 2008  SEPP (Educational Establishments and Child Care Facilities) 2017 SEPP (Exempt and Codes) 2008  This planning proposal includes the change of address of some items listed within Schedule 5 Environmental Heritage, which may impact on the land to which the Exempt and Complying Development Codes apply. Furthermore, this planning proposal removes five current items, meaning these sites may have additional codes applying.  SEPP (Gosford City Centre) 2018 SEPP (Housing for Seniors or People with a Disability) 2004 SEPP (Koala Habitat No N/A SEPP (Koala Habitat No N/A SEPP (Kosciuszko National Park—Alpine Resorts) 2007 SEPP (Kurnell Peninsular) 1989 SEPP (Major Infrastructure Corridors) 2020 SEPP (Mining, Petroleum Production and Extractive Industries) 2007 SEPP No 19 (Bushland in Urban Areas) SEPP No 21 (Caravan Parks) SEPP No 33 (Hazardous and Offensive Development) SEPP No 36 (Manufactured No N/A			
SEPP (Coastal Management) 2018 SEPP (Concurrences and Consents) 2018 SEPP (Educational Establishments and Child Care Facilities) 2017 SEPP (Exempt and Complying Development Codes) 2008  SEPP (Gostord City Centre) 2018 SEPP (Housing for Seniors or People with a Disabilitry) 2004 SEPP (Infrastructure) 2007 SEPP (Kosla Habitat Protection) 2019 SEPP (Kosla Habitat Protection) 2019 SEPP (Kosla Herinsular) 1989 SEPP (Major Infrastructure Corridors) 2020 SEPP (Mining, Petroleum Production and Extractive Industries) 2007 SEPP No 19 (Bushland in Urban Areas) SEPP No 33 (Hazardous and Offensive Development) SEPP No 36 (Manufactured No Ni/A SEPP No 36 (Manufactur			
Management) 2018   SEPP (Concurrences and Consents) 2018		No	N/A
SEPP (Concurrences and Consents) 2018 SEPP (Educational Establishments and Child Care Facilities) 2017 SEPP (Exempt and Complying Development Codes) 2008  SEPP (Exempt and Complying Development Codes) 2008  SEPP (Gosford City Centre) No N/A  SEPP (Housing for Seniors or People with a Disability) 2004  SEPP (Kosciuszko National Park—Alpine Resorts) 2007 SEPP (Korrell Peninsular) 1989 SEPP (Major Infrastructure Corridors) 2020 SEPP (Mining, Petroleum Production and Extractive Industries) 2007 SEPP No 19 (Bushland in Urban Areas) SEPP No 33 (Hazardous and Offensive Development) SEPP No 36 (Manufactured No N/A  This planning proposal includes the change of address of some items listed within Schedule 5 Environmental Heritage, which may impact on the land to which the Exempt and Complying Development)  No N/A  This planning proposal includes the change of address of some items listed within Schedule 5 Environmental Heritage, which may impact on the land to which the Exempt and Complying Development)  No N/A  N/A  No N/A  N/A  No N/A  No N/A  No N/A  No N/A  SEPP No 33 (Hazardous and Offensive Development)  SEPP No 36 (Manufactured No No N/A			1477
Consents   2018   SEPP (Educational Establishments and Child Care Facilities) 2017   SEPP (Exempt and Complying Development Codes) 2008   This planning proposal includes the change of address of some items listed within Schedule 5 Environmental Heritage, which may impact on the land to which the Exempt and Complying Development Codes apply. Furthermore, this planning proposal removes five current items, meaning these sites may have additional codes applying.			
SEPP (Educational Establishments and Child Care Facilities) 2017  SEPP (Exempt and Complying Development Codes) 2008  SEPP (Exempt and Complying Development Codes) 2008  SEPP (Gosford City Centre) 2018  SEPP (Gosford City Centre) 2018  SEPP (Housing for Seniors or People with a Disability) 2004  SEPP (Infrastructure) 2007  SEPP (Koala Habitat Protection) 2019  SEPP (Kosciuszko National Park—Alpine Resorts) 2007  SEPP (Murnell Peninsular) 1989  SEPP (Major Infrastructure Corridors) 2002  SEPP (Mining, Petroleum Production and Extractive Industries) 2007  SEPP (Mining, Petroleum Production and Extractive Industries) 2007  SEPP No 19 (Bushland in Urban Areas)  SEPP No 33 (Hazardous and Offensive Development)  SEPP No 36 (Manufactured No N/A  This planning proposal includes the change of address of some items listed within Schedule 5 Environmental Heritage, of some items listed within Schedule 5 Environmental Heritage, which may impact on the land to which the Exempt and Complying Development)  SEPP (Sala Habitat Production Size of some items listed within Schedule 5 Environmental Heritage, which may impact on the land to which the Exempt and Complying Development Sepp No 36 (Manufactured No N/A  This planning proposal includes the change of address of some items listed within Schedule 5 Environmental Heritage, which may impact on the land to which the Exempt and Complying Development Sepp No 30 includes the change of some items listed within Schedule 5 Environmental Heritage, which may impact on the land to which the Exempt and Complying Development Sepp No 30 includes the change of some items listed within Schedule 5 Environmental Heritage, which may impact on the land to which the Exempt and Complying Development Sepp No 30 includes the change of some items listed within Schedule 5 Environmental Heritage, which may impact on the land to which the Exempt and Complying Development Sepp No 3 includes to should heritage, some items listed withits for some items listed withits for some items listed withits for exempt			
Establishments and Child Care Facilities) 2017  SEPP (Exempt and Complying Development Codes) 2008  SEPP (Gosford City Centre) 2018  SEPP (Housing for Seniors or People with a Disability) 2004  SEPP (Kosciuszko National Park—Alpine Resorts) 2007  SEPP (Kurnell Peninsular) No SEPP (Major Infrastructure Corridors) 2020  SEPP (Major Infrastructure Industries) 2007  SEPP (Major Infrastructure) No SEPP No 19 (Bushland in) Urban Areas) SEPP No 19 (Bushland in) No N/A SEPP No 33 (Hazardous) No N/A SEPP No 36 (Manufactured) No N/A SEPP No 36 (Manufactured) No N/A			
Care Facilities) 2017  SEPP (Exempt and Complying Development Codes) 2008  SEPP (Gosford City Centre) 2018  SEPP (Housing for Seniors or People with a Disability) 2004  SEPP (Koala Habitat Prark—No) 2019  SEPP (Korunell Peninsular) 1989  SEPP (Murnell Peninsular) 1989  SEPP (Major Infrastructure Corridors) 2020  SEPP (Mining, Petroleum Production and Extractive Industries) 2007  SEPP No 19 (Bushland in Urban Areas) SEPP No 33 (Hazardous and Offensive Development)  SEPP No 36 (Manufactured No) N/A  This planning proposal includes the change of address of some items listed within Schedule 5 Environmental Heritage, which may impact on the land to which the Exempt and Complying Development Codes apply. Furthermore, this planning proposal includes the change of address of some items listed within Schedule 5 Environmental Heritage, which may impact on the land to which the Exempt and Complying Development Codes apply. Furthermore, this planning proposal includes the change of address of some items listed within Schedule 5 Environmental Heritage, which may impact on the land to which the Exempt and Complying Development Step No 30 includes the change of some items listed within Schedule 5 Environmental Heritage, which may impact on the land to which the Exempt and Complying Development Step No 30 includes the change of some items listed within Schedule 5 Environmental Heritage, which may impact on the land to which the Exempt and Complying Development Step No 30 includes the change of some items listed within Schedule 5 Environmental Heritage, which may impact on the land to which the Exempt and Complying Development Step No 30 includes the change of some items listed within Schedule 5 Environmental Heritage, which may impact on the land to which the Exempt and Complying Development Step No 30 includes the change of some items listed within Schedule 5 Environmental Heritage, which may impact on the land to which the Exempt and Complying.  The first planting proposal removes the particular development in the proposal p			
SEPP (Exempt and Complying Development Codes) 2008  This planning proposal includes the change of address of some items listed within Schedule 5 Environmental Heritage, which may impact on the land to which the Exempt and Complying Development Codes apply. Furthermore, this planning proposal removes five current items, meaning these sites may have additional codes applying.  SEPP (Gosford City Centre) 2018  SEPP (Housing for Seniors or People with a Disability) 2004  SEPP (Infrastructure) 2007 No N/A  SEPP (Koala Habitat Protection) 2019  SEPP (Kosciuszko National Park—Alpine Resorts) 2007  SEPP (Kurnell Peninsular) 1989  SEPP (Major Infrastructure Corridors) 2020  SEPP (Mining, Petroleum Production and Extractive Industries) 2007  SEPP No 19 (Bushland in Urban Areas)  SEPP No 21 (Caravan Parks)  SEPP No 33 (Hazardous and Offensive Development)  SEPP No 36 (Manufactured No N/A  This planning proposal includes the change of address of some items listed within Schedule 5 Environmental Heritage, which may impact on the land to which the Exempt and complying Development)  This planning proposal includes within Schedule 5 Environmental Heritage, which may impact on the land to which the Exempt and complying Development)  This planning proposal includes within Schedule 5 Environmental Heritage, which may impact on the land to which the Exempt and complying Development)  This planning proposal removes five current items, meaning these sites may have additional codes apply.  N/A  N/A  N/A  N/A  N/A  N/A  N/A  N/			
Complying Development Codes) 2008  of some items listed within Schedule 5 Environmental Heritage, which may impact on the land to which the Exempt and Complying Development Codes apply. Furthermore, this planning proposal removes five current items, meaning these sites may have additional codes applying.  SEPP (Gosford City Centre) 2018  SEPP (Housing for Seniors or People with a Disability) 2004  SEPP (Infrastructure) 2007  No SEPP (Infrastructure) 2007  No N/A  SEPP (Koala Habitat No N/A  Protection) 2019  SEPP (Kosciuszko National Park—Alpine Resorts) 2007  SEPP (Kurnell Peninsular) 1989  SEPP (Major Infrastructure Corridors) 2020  SEPP (Mining, Petroleum Production and Extractive Industries) 2007  SEPP (Mining, Petroleum Production and Extractive Industries) 2007  SEPP No 19 (Bushland in Urban Areas)  SEPP No 21 (Caravan Parks)  SEPP No 33 (Hazardous and Offensive Development)  SEPP No 36 (Manufactured No N/A  N/A		Yes	This planning proposal includes the change of address
Heritage, which may impact on the land to which the Exempt and Complying Development Codes apply. Furthermore, this planning proposal removes five current items, meaning these sites may have additional codes applying.    SEPP (Gosford City Centre) 2018		1.00	
Exempt and Complying Development Codes apply. Furthermore, this planning proposal removes five current items, meaning these sites may have additional codes applying.  SEPP (Gosford City Centre) 2018  SEPP (Housing for Seniors or People with a Disability) 2004  SEPP (Infrastructure) 2007 No N/A  SEPP (Koala Habitat No N/A  SEPP (Koala Habitat No N/A  SEPP (Kosciuszko National Park—Alpine Resorts) 2007  SEPP (Kurnell Peninsular) 1989  SEPP (Major Infrastructure Corridors) 2020  SEPP (Mining, Petroleum Production and Extractive Industries) 2007  SEPP No 19 (Bushland in Urban Areas)  SEPP No 21 (Caravan Parks)  SEPP No 33 (Hazardous and Offensive Development)  SEPP No 36 (Manufactured No N/A  SEPP No 36 (Manufactured No N/A			
Furthermore, this planning proposal removes five current items, meaning these sites may have additional codes applying.  SEPP (Gosford City Centre) 2018  SEPP (Housing for Seniors or People with a Disability) 2004  SEPP (Infrastructure) 2007  SEPP (Kosla Habitat No N/A	2000 Z000		
SEPP (Gosford City Centre) 2018 SEPP (Housing for Seniors or People with a Disability) 2004 SEPP (Infrastructure) 2007 SEPP (Kosla Habitat Protection) 2019 SEPP (Kosciuszko National Park—Alpine Resorts) 2007 SEPP (Kurnell Peninsular) 1989 SEPP (Major Infrastructure Corridors) 2020 SEPP (Mining, Petroleum Production and Extractive Industries) 2007 SEPP No 19 (Bushland in Urban Areas) SEPP No 21 (Caravan Parks) SEPP No 33 (Hazardous and Offensive Development) SEPP No 36 (Manufactured No N/A  Currient items, meaning these sites may have additional codes applying.  N/A  N/A  N/A  N/A  N/A  N/A  N/A  N/			
SEPP (Gosford City Centre) 2018  SEPP (Housing for Seniors or People with a Disability) 2004  SEPP (Infrastructure) 2007  SEPP (Koala Habitat Protection) 2019  SEPP (Kosciuszko National Park—Alpine Resorts) 2007  SEPP (Kurnell Peninsular) 1989  SEPP (Major Infrastructure Corridors) 2020  SEPP (Mining, Petroleum Production and Extractive Industries) 2007  SEPP No 19 (Bushland in Urban Areas)  SEPP No 33 (Hazardous and Offensive Development)  SEPP No 36 (Manufactured No N/A  No N/A  No N/A  SEPP No 36 (Manufactured No N/A  No N/A			
SEPP (Gosford City Centre) 2018  SEPP (Housing for Seniors or People with a Disability) 2004  SEPP (Infrastructure) 2007 No N/A  SEPP (Koala Habitat No N/A  Protection) 2019  SEPP (Kosciuszko National Park—Alpine Resorts) 2007  SEPP (Kurnell Peninsular) No N/A  SEPP (Major Infrastructure Corridors) 2020  SEPP (Mining, Petroleum Production and Extractive Industries) 2007  SEPP No 19 (Bushland in Urban Areas)  SEPP No 21 (Caravan Parks)  SEPP No 33 (Hazardous and Offensive Development)  SEPP No 36 (Manufactured No N/A			
2018  SEPP (Housing for Seniors or People with a Disability) 2004  SEPP (Infrastructure) 2007 No N/A  SEPP (Koala Habitat Protection) 2019  SEPP (Kosciuszko National Park—Alpine Resorts) 2007  SEPP (Kurnell Peninsular) No N/A  SEPP (Major Infrastructure Corridors) 2020  SEPP (Mining, Petroleum Production and Extractive Industries) 2007  SEPP No 19 (Bushland in Urban Areas)  SEPP No 21 (Caravan Parks)  SEPP No 33 (Hazardous and Offensive Development)  SEPP No 36 (Manufactured No N/A	SEDD (Conford City Contro)	No	
SEPP (Housing for Seniors or People with a Disability) 2004  SEPP (Infrastructure) 2007 No N/A  SEPP (Koala Habitat No N/A  Protection) 2019  SEPP (Kosciuszko National Park—Alpine Resorts) 2007  SEPP (Kurnell Peninsular) No N/A  SEPP (Major Infrastructure Corridors) 2020  SEPP (Mining, Petroleum Production and Extractive Industries) 2007  SEPP No 19 (Bushland in Urban Areas)  SEPP No 33 (Hazardous and Offensive Development)  SEPP No 36 (Manufactured No N/A  SEPP No 36 (Manufactured No N/A  SEPP No 36 (Manufactured No N/A		INO	IV/A
or People with a Disability) 2004  SEPP (Infrastructure) 2007 No N/A  SEPP (Koala Habitat No N/A  Protection) 2019  SEPP (Kosciuszko National Park—Alpine Resorts) 2007  SEPP (Kurnell Peninsular) 1989  SEPP (Major Infrastructure Corridors) 2020  SEPP (Mining, Petroleum Production and Extractive Industries) 2007  SEPP No 19 (Bushland in Urban Areas)  SEPP No 33 (Hazardous and Offensive Development)  SEPP No 36 (Manufactured No N/A		No	NI/Λ
SEPP (Infrastructure) 2007 No N/A  SEPP (Koala Habitat Protection) 2019  SEPP (Kosciuszko National Park—Alpine Resorts) 2007  SEPP (Kurnell Peninsular) No N/A  SEPP (Major Infrastructure Corridors) 2020  SEPP (Mining, Petroleum Production and Extractive Industries) 2007  SEPP No 19 (Bushland in Urban Areas)  SEPP No 21 (Caravan Parks)  SEPP No 33 (Hazardous and Offensive Development)  SEPP No 36 (Manufactured No N/A		INO	IV/A
SEPP (Infrastructure) 2007 No N/A SEPP (Koala Habitat No N/A Protection) 2019 SEPP (Kosciuszko National Park—Alpine Resorts) 2007 SEPP (Kurnell Peninsular) No N/A SEPP (Major Infrastructure Corridors) 2020 SEPP (Mining, Petroleum Production and Extractive Industries) 2007 SEPP No 19 (Bushland in Urban Areas) SEPP No 33 (Hazardous and Offensive Development) SEPP No 36 (Manufactured No N/A			
SEPP (Koala Habitat Protection) 2019  SEPP (Kosciuszko National Park—Alpine Resorts) 2007  SEPP (Kurnell Peninsular) No N/A  SEPP (Major Infrastructure Corridors) 2020  SEPP (Mining, Petroleum Production and Extractive Industries) 2007  SEPP No 19 (Bushland in Urban Areas)  SEPP No 33 (Hazardous and Offensive Development)  SEPP No 36 (Manufactured No N/A		No	NI/A
Protection) 2019  SEPP (Kosciuszko National Park—Alpine Resorts) 2007  SEPP (Kurnell Peninsular) 1989  SEPP (Major Infrastructure Corridors) 2020  SEPP (Mining, Petroleum Production and Extractive Industries) 2007  SEPP No 19 (Bushland in Urban Areas)  SEPP No 33 (Hazardous and Offensive Development)  SEPP No 36 (Manufactured)  No N/A  No N/A			
SEPP (Kosciuszko National Park—Alpine Resorts) 2007  SEPP (Kurnell Peninsular) No N/A  SEPP (Major Infrastructure Corridors) 2020  SEPP (Mining, Petroleum Production and Extractive Industries) 2007  SEPP No 19 (Bushland in Urban Areas)  SEPP No 33 (Hazardous and Offensive Development)  SEPP No 36 (Manufactured No N/A		INO	IV/A
Park—Alpine Resorts) 2007  SEPP (Kurnell Peninsular) 1989  SEPP (Major Infrastructure Corridors) 2020  SEPP (Mining, Petroleum Production and Extractive Industries) 2007  SEPP No 19 (Bushland in Urban Areas)  SEPP No 21 (Caravan Parks)  SEPP No 33 (Hazardous and Offensive Development)  SEPP No 36 (Manufactured  No N/A  No N/A		NI-	NI/A
SEPP (Kurnell Peninsular) 1989  SEPP (Major Infrastructure Corridors) 2020  SEPP (Mining, Petroleum Production and Extractive Industries) 2007  SEPP No 19 (Bushland in Urban Areas)  SEPP No 21 (Caravan Parks)  SEPP No 33 (Hazardous and Offensive Development)  SEPP No 36 (Manufactured  No N/A		NO	N/A
SEPP (Major Infrastructure Corridors) 2020  SEPP (Mining, Petroleum Production and Extractive Industries) 2007  SEPP No 19 (Bushland in Urban Areas)  SEPP No 21 (Caravan Parks)  SEPP No 33 (Hazardous and Offensive Development)  SEPP No 36 (Manufactured No N/A			N1/A
SEPP (Major Infrastructure Corridors) 2020  SEPP (Mining, Petroleum Production and Extractive Industries) 2007  SEPP No 19 (Bushland in Urban Areas)  SEPP No 21 (Caravan Parks)  SEPP No 33 (Hazardous and Offensive Development)  SEPP No 36 (Manufactured No N/A		No	N/A
Corridors) 2020  SEPP (Mining, Petroleum Production and Extractive Industries) 2007  SEPP No 19 (Bushland in Urban Areas)  SEPP No 21 (Caravan Parks)  SEPP No 33 (Hazardous and Offensive Development)  SEPP No 36 (Manufactured No N/A			N1/A
SEPP (Mining, Petroleum Production and Extractive Industries) 2007  SEPP No 19 (Bushland in Urban Areas)  SEPP No 21 (Caravan Parks)  SEPP No 33 (Hazardous and Offensive Development)  SEPP No 36 (Manufactured  No N/A		No	N/A
Production and Extractive Industries) 2007  SEPP No 19 (Bushland in Urban Areas)  SEPP No 21 (Caravan Parks)  SEPP No 33 (Hazardous and Offensive Development)  SEPP No 36 (Manufactured No N/A			
Industries) 2007  SEPP No 19 (Bushland in No N/A Urban Areas)  SEPP No 21 (Caravan Parks)  SEPP No 33 (Hazardous and Offensive Development)  SEPP No 36 (Manufactured No N/A		No	N/A
SEPP No 19 (Bushland in Urban Areas)  SEPP No 21 (Caravan No N/A Parks)  SEPP No 33 (Hazardous No N/A and Offensive Development)  SEPP No 36 (Manufactured No N/A			
Urban Areas)  SEPP No 21 (Caravan No N/A  Parks)  SEPP No 33 (Hazardous No N/A  and Offensive Development)  SEPP No 36 (Manufactured No N/A			
SEPP No 21 (Caravan No N/A Parks)  SEPP No 33 (Hazardous No N/A and Offensive Development)  SEPP No 36 (Manufactured No N/A		No	N/A
Parks)  SEPP No 33 (Hazardous and Offensive Development)  SEPP No 36 (Manufactured No N/A			
SEPP No 33 (Hazardous No N/A and Offensive Development)  SEPP No 36 (Manufactured No N/A		No	N/A
and Offensive Development)  SEPP No 36 (Manufactured No N/A			
Development) SEPP No 36 (Manufactured No N/A	SEPP No 33 (Hazardous	No	N/A
SEPP No 36 (Manufactured No N/A	and Offensive		
SEPP No 36 (Manufactured No N/A	Development)		
		No	N/A
	Home Estates		

Name of SEPP	Applicable	Consistency
SEPP No 47 (Moore Park	No	N/A
Showground)		
SEPP No 50 (Canal Estate	No	N/A
Development)		
SEPP No 55 (Remediation	No	N/A
of Land)		
SEPP No 64 (Advertising	No	N/A
and Signage)		
SEPP No 65 (Design	No	N/A
Quality of Residential Flat		
Development)		
SEPP No 70 Affordable	No	N/A
Housing (Revised		
Schemes)		
SEPP No 71 (Coastal	No	N/A
Protection)		
SEPP (Penrith Lakes	No	N/A
Scheme) 1989		
SEPP (Primary Production	No	N/A
and Rural Development)		
2019		
SEPP (State and Regional	No	N/A
Development) 2011		
SEPP (State Significant	No	N/A
Precincts) 2005		
SEPP (Sydney Drinking	No	N/A
Water Catchment) 2011		
SEPP (Sydney Region	No	N/A
Growth Centres) 2006		
SEPP (Three Ports) 2013	No	N/A
SEPP (Urban Renewal)	No	N/A
2010		
SEPP (Vegetation in Non-	No	N/A
Rural Areas)		
SEPP (Western Sydney	No	N/A
Aerotropolis) 2020		
SEPP (Western Sydney	No	N/A
Employment Area) 2009		
SEPP (Western Sydney	No	N/A
Parklands) 2009		

## 6. Is the planning proposal consistent with applicable Ministerial Directions (s.117 directions)?

Consistency (of the planning proposal) with applicable s117 Ministerial Directions is outlined in the table below.

Table 2 - Consideration of Section 117 Directions

S117 Direction	Applicable	Consistent
1. Employment and Resources	-	
1.1 Business and Industrial	Yes	Yes, the planning proposal is of minor
Zones		significance.
1.2 Rural Zones	No	N/A
1.3 Mining, Petroleum	No	N/A
Production and Extractive		
Industries		
1.4 Oyster Aquaculture	No	N/A
1.5 Rural Lands	No	N/A
<ol><li>Environment and Heritage</li></ol>		
2.1 Environment Protection	No	N/A
Zones		
2.2 Coastal Protection	No	N/A
2.3 Heritage Conservation	Yes	Yes, the planning proposal seeks to facilitate the
		conservation of items, places, buildings, works, and
		relics in relation to the historical, scientific, cultural,
		social, archaeological, architectural, natural or
		aesthetic value of the item, area, object or place.
2.4 Recreation Vehicle Areas	No	N/A
3. Housing, Infrastructure and I	Jrban Develop	pment
3.1 Residential Zones	Yes	Yes, the planning proposal is of minor significance.
3.2 Caravan Parks and	No	N/A
Manufactured Home Estates		
3.3 Home Occupations	No	N/A
3.4 Integrating Land Use and	No	N/A
Transport		
3.5 Development Near	No	N/A
Licensed Aerodromes		
3.6 Shooting Ranges	No	N/A
4. Hazard and Risk		
4.1 Acid Sulfate Soils	No	N/A
4.2 Mine Subsidence and	No	N/A
Unstable Land		
4.3 Flood Prone Land	No	N/A
4.4 Planning for Bushfire	No	N/A
Protection		
5. Regional Planning		
5.1 Implementation of	No	N/A
Regional Strategies		
5.2 Sydney Drinking Water	No	N/A
Catchments		
5.3 Farmland of State and	No	N/A
Regional Significance on the		
NSW Far North Coast		
5.4 Commercial and Retail	No	N/A
Development along the		
Pacific Highway, North Coast		

S117 Direction	Applicable	Consistent
5.8 Second Sydney Airport:	No	N/A
Badgerys Creek		
5.9 North West Rail Link	No	N/A
Corridor Strategy		
6. Local Plan Making		
6.1 Approval and Referral Requirements	Yes	Yes, the planning proposal does not include any provisions that require the concurrence, consultation
Nequirements		or referral of development applications to a Minister
		or public authority.
6.2 Reserving Land for Public	No	N/A
Purposes		
6.3 Site Specific Provisions	No	N/A
7. Metropolitan Planning		
7.1 Implementation of the	No	N/A
Metropolitan Plan for Sydney		
2036		

#### Section C - Environmental, social, and economic impact

# 7. Is there any likelihood that critical habitat or threatened species, populations or ecological communities, or their habitats, will be adversely affected as a result of the proposal?

The proposal is unlikely to have any impacts.

## 8. Are there any other likely environmental effects as a result of the planning proposal and how are they proposed to be managed?

The proposal is unlikely to have any impacts.

#### 9. Has the planning proposal adequately addressed any social and economic effects?

This planning proposal seeks to protect Newcastle's heritage in an economically sustainable way. Ongoing management and protection of Newcastle's heritage will assist making the city attractive to visitors, businesses and potential residents and strengthen "its reputation as a smart, liveable and sustainable global city" (Heritage Strategy, 2020).

#### **Section D - State and Commonwealth interests**

#### 10. Is there adequate public infrastructure for the planning proposal?

This is not relevant for this proposal.

## 11. What are the views of State and Commonwealth public authorities consulted in accordance with the gateway determination?

No State and Commonwealth public authorities have been consulted at this stage but will be carried out in accordance with the requirements of the gateway determination.

#### Part 4 – Mapping

The planning proposal seeks to amend the Heritage Maps contained within Newcastle LEP 2012:

Heritage Map

The Matrix below indicates (with an "X"), which map sheets (of Newcastle LEP 2012) are to be amended as a result of this planning proposal (eg. HER\_001C)

	HER
001	
001A	
001B	
001C	
001D	
002	
002A	
002B	
002C	
002D	
002E	
002F	
002G	
002H	
003	
004	
004A	X
004B	
004C	
004D	
004E	
004F	X
004FA	
004G	X
004H	
0041	
004J	
004K	X

Map Codes:

HER = Heritage Map

See **Appendices A to C** to view any mapping amendments.

#### Part 5 – Community Consultation

The planning proposal addresses matters in the LEP that are of a minor and administrative nature which correct obvious errors and are aimed at reducing risk by keeping the heritage schedule up to date. It is considered 'low impact' in accordance with the Department of Planning's guidelines, 'A guide to preparing local environmental plans' and as such the planning proposal be publicly exhibited for a 14-day period, to ensure appropriate consultation is undertaken with affected property owners.

#### Part 6 - Project Timeline

The project is expected to be completed within nine months from Gateway Determination. The following timetable is proposed:

Task	Planning Proposal Timeline							
	Nov	Dec	Jan	Feb	Mar	Apr	May	Jun
	20	20	21	21	21	21	21	21
Anticipated commencement date	Χ	Χ						
(date of Gateway determination)								
Prepare any outstanding studies			N/A					
Consult with required State Agencies			Χ	Χ				
Commencement and completion				X				
dates for public exhibition period								
Timeframe for consideration of					Χ	X		
submissions								
Timeframe for the consideration of a					Χ	X		
proposal post exhibition								
Anticipated date RPA* will make the							Χ	
plan (if delegated)								
Anticipated date RPA* will forward to								Χ
the Department for notification (if								
delegated) or for finalisation (if not								
delegated)								

<sup>\*</sup>RPA Relevant Planning Authority

#### **Appendices**

- Appendix A: Removal of Items from Part 1 of the Heritage Schedule
- Appendix B: Amendment to Items in Part 1 of the Heritage Schedule
- Appendix C: Additional Items to Part 1 of the Heritage Schedule
- Appendix D: Table of Heritage items of 'State nominated' significance listed on Schedule 5 of the Newcastle LEP 2012, Heritage NSW, 5 July 2019
- Appendix E: Heritage Council State Heritage Register Committee Minutes Special Meeting of 28 September 2017
- Appendix F: Plan of Subdivision of Lot 401 DP 1197237 & Lot 1 DP1221878, Registered 08.01.2019
- Appendix G Letter from Heritage NSW confirming listing of Toll Cottage on SHR, 26 June 2020
- Appendix H: Plan of Subdivision of Lot 2, 4 & 6 DP 1226551 and Lot 1000 DP 1095836, Registered 01.03.2019
- Appendix I: Letter from Heritage NSW confirming listing of Segenhoe Flats on SHR, 2 July 2020
- Appendix J: Plan of Subdivision of Lot 128 DP 773588 & Lot 20 DP 1217043, Registered 22.08.2016.
- Appendix K: Development application referral response letter to DA2016/2015 from Katrina Stankowski, NSW Office of Environment & Heritage, 22 July 2016
- Appendix L: Heritage Impact Statement, Landscape Management Plan & Archaeological Excavation Reports for 3 Murray Dwyer Circuit, Mayfield West
- Appendix M: Plan of Subdivision of Lot 51 DP270249, Registered 21.09.2017 & Plan of Subdivision of Lot 105 DP270249, Registered 2.03.2018
- Appendix N: Plan of Subdivision of Lot 71 DP1257089 and Lot 72, DP1257089, Registered 12.12.2019.



#### Removal of Items from Part 1 of the Heritage Schedule:

- Map 1: Site Aerial Photo Residence\_10 Parkway Avenue, Bar Beach
- Map 2: Existing Heritage Map Residence\_10 Parkway Avenue, Bar Beach
- Map 3: Proposed Heritage Map Residence\_10 Parkway Avenue, Bar Beach
- Map 4: Site Aerial Photo TPI House (former Mackie's Warehouse)\_231 King Street, Newcastle
- Map 5: Existing Heritage Map TPI House (former Mackie's Warehouse)\_231 King Street, Newcastle
- Map 6: Proposed Heritage Map TPI House (former Mackie's Warehouse)\_231 King Street, Newcastle
- Map 7: Site Aerial Photo Former Newcastle Co-operative Store\_854 Hunter Street, Newcastle
  West
- Map 8: Existing Heritage Map Former Newcastle Co-operative Store\_854 Hunter Street, Newcastle West
- Map 9: Proposed Heritage Map Former Newcastle Co-operative Store\_854 Hunter Street, Newcastle West
- Map 10: Site Aerial Photo Wickham Railway Station & Wickham Signal Box\_Hannell Street, Wickham
- Map 11: Existing Heritage Map Wickham Railway Station & Wickham Signal Box\_Hannell Street, Wickham
- Map 12: Proposed Heritage Map Wickham Railway Station & Wickham Signal Box\_Hannell Street, Wickham

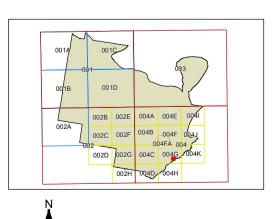


City of Newcastle

Site Map - Item 29 Planning Proposal 2019/00004

Subject Site

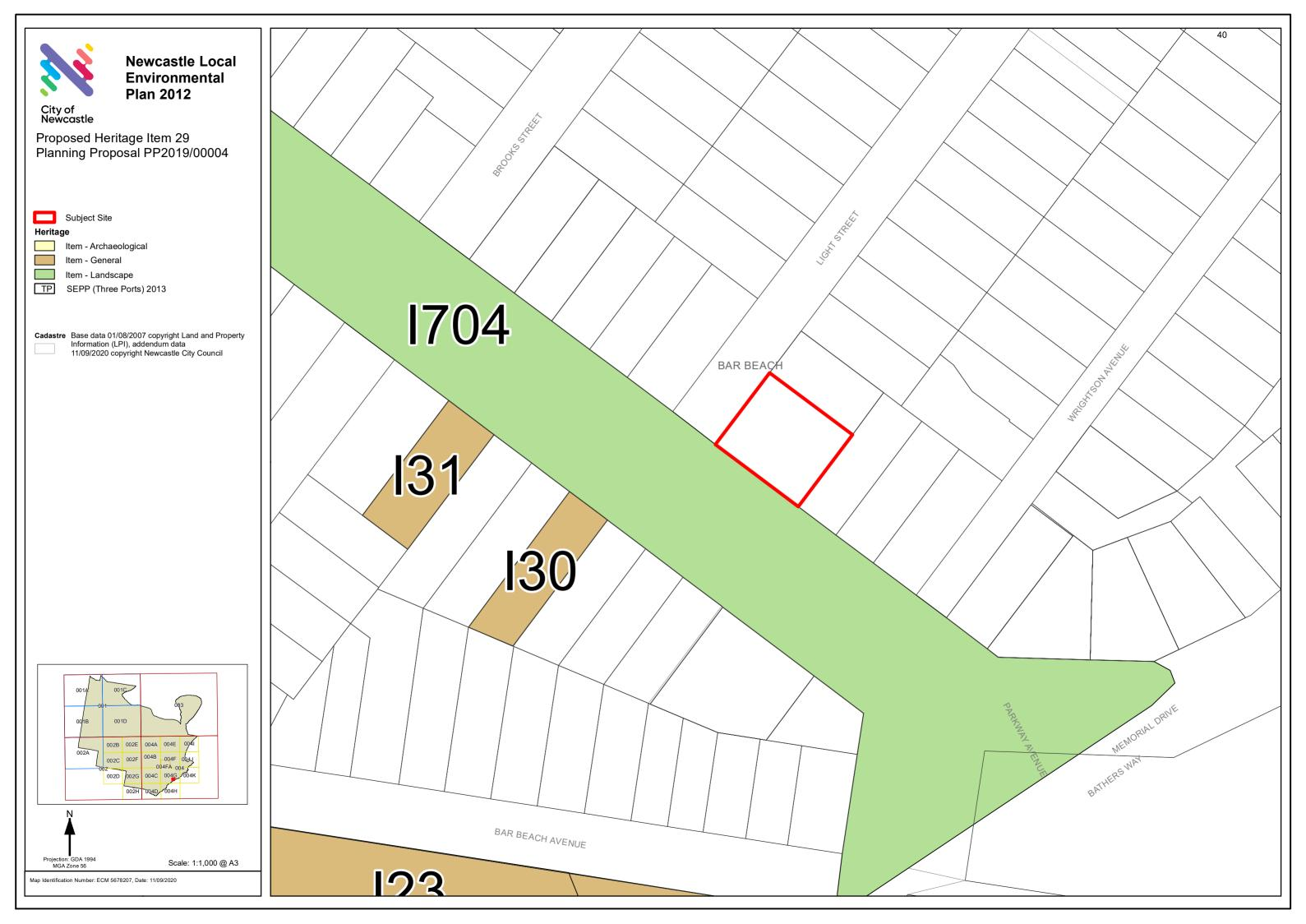
Cadastre Base data 01/08/2007 copyright Land and Property Information (LPI), addendum data 1/09/2020 copyright Newcastle City Council



Scale: 1:1,000 @ A3







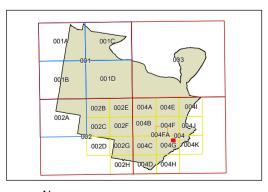


City of Newcastle

Site Map - Item 432 Planning Proposal 2019/00004

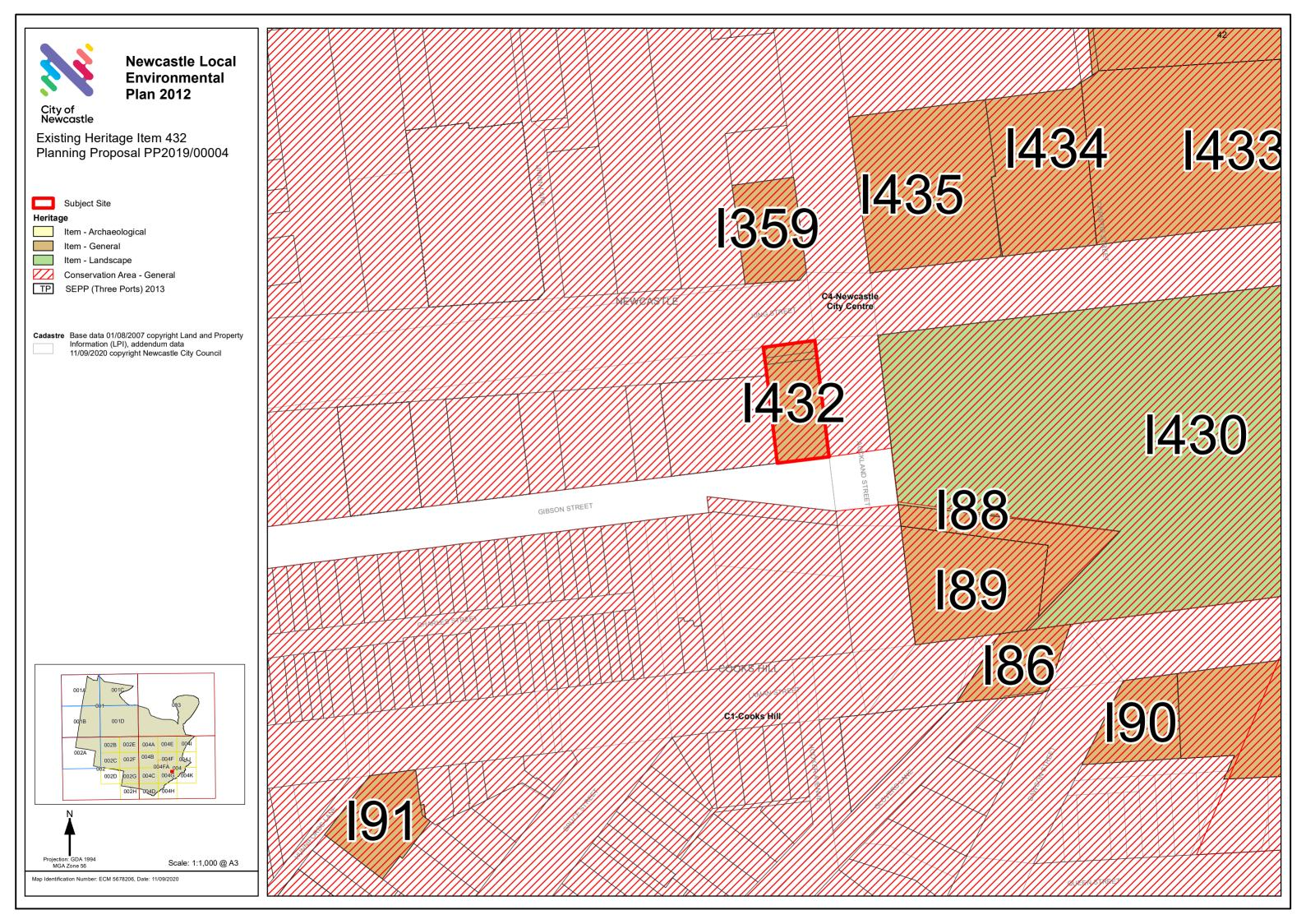
Subject Site

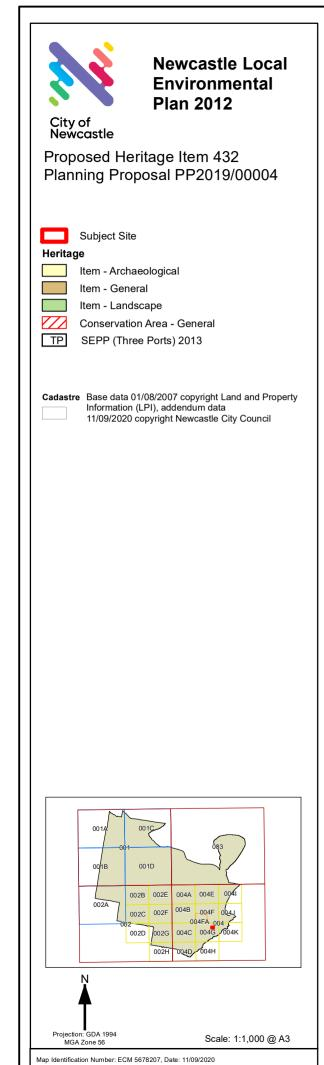
Cadastre Base data 01/08/2007 copyright Land and Property Information (LPI), addendum data 1/09/2020 copyright Newcastle City Council

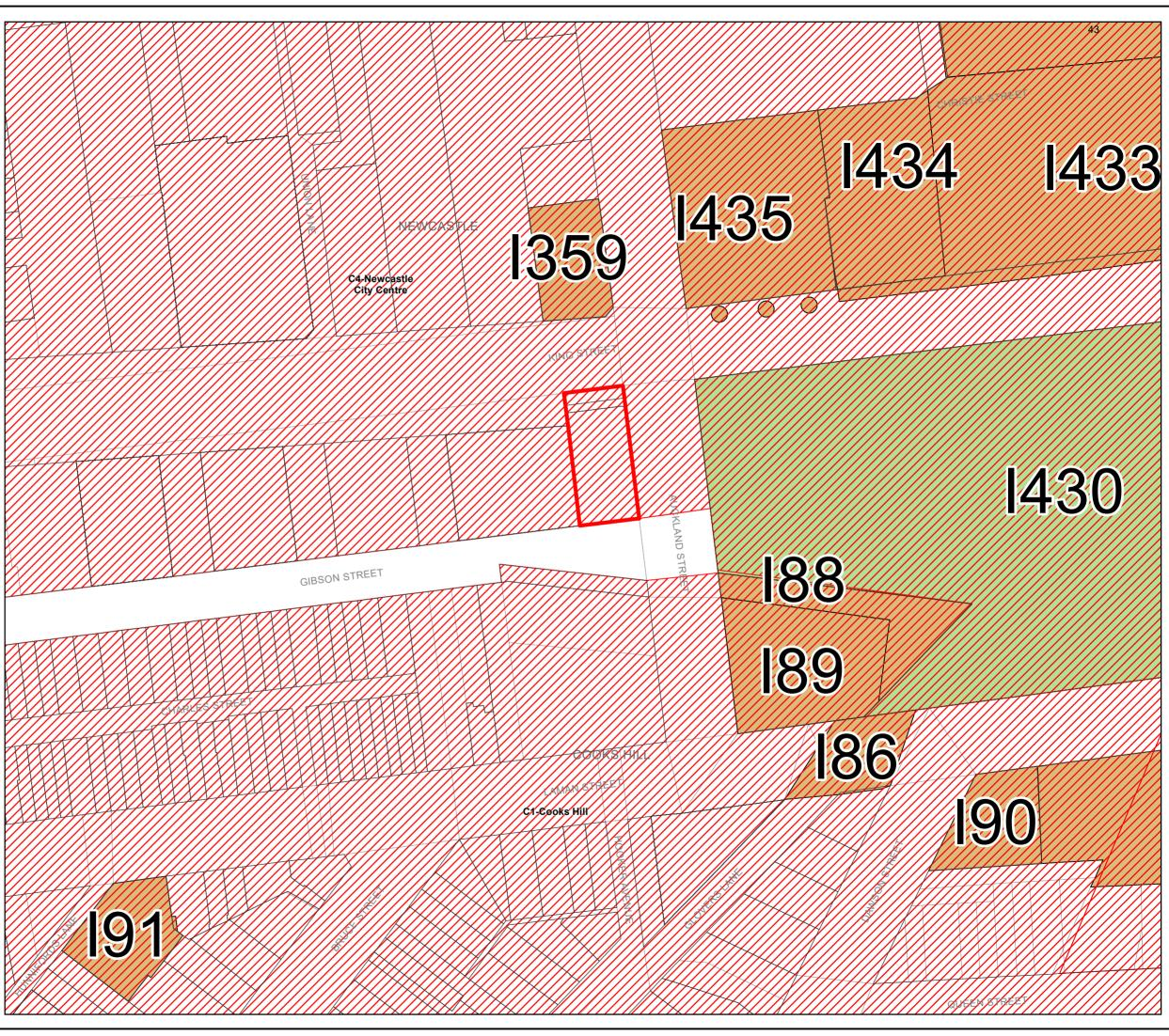


Scale: 1:1,000 @ A3









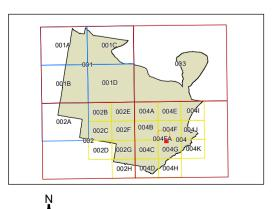


City of Newcastle


Site Map - Item 504 Planning Proposal 2019/00004

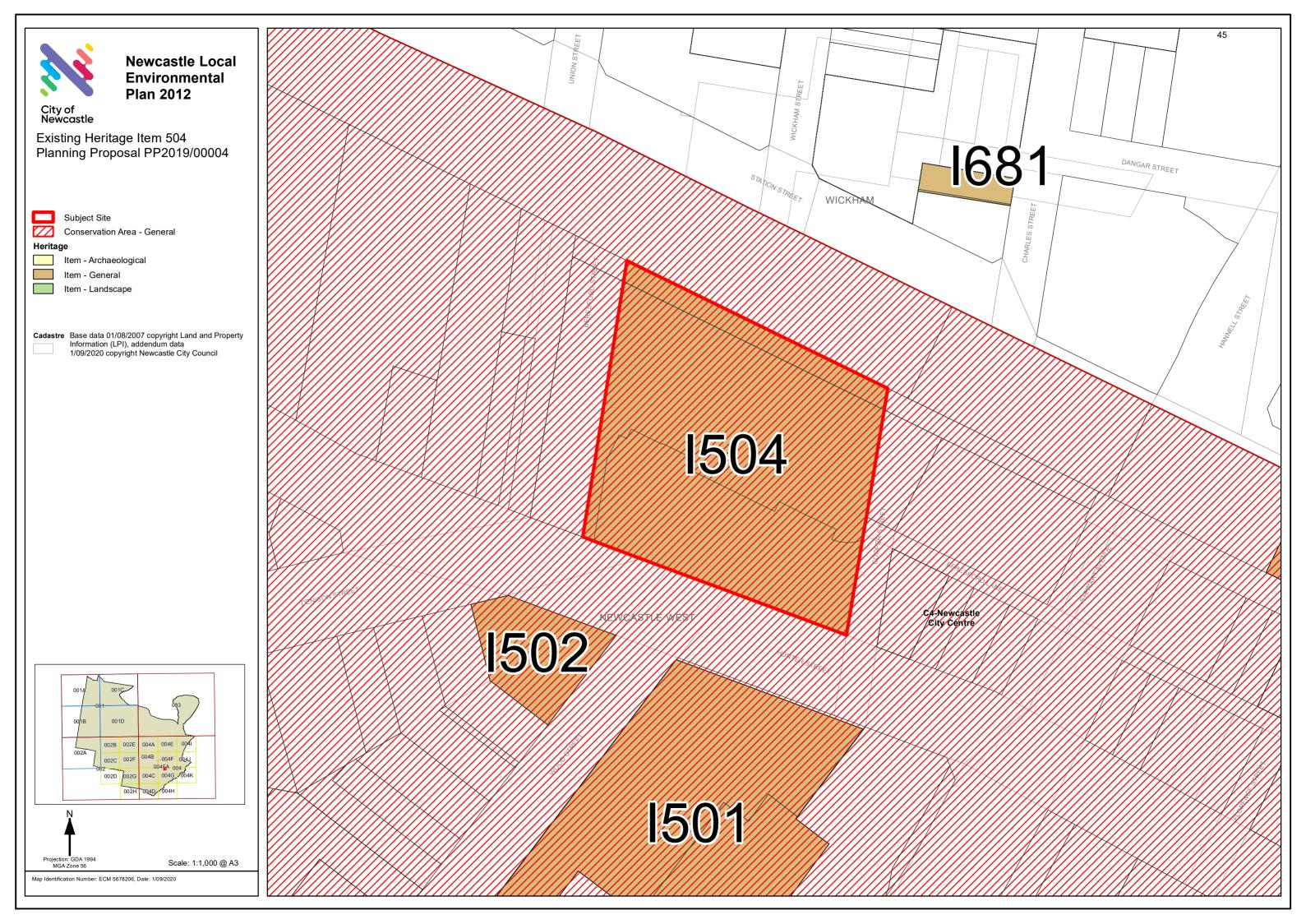
Subject Site

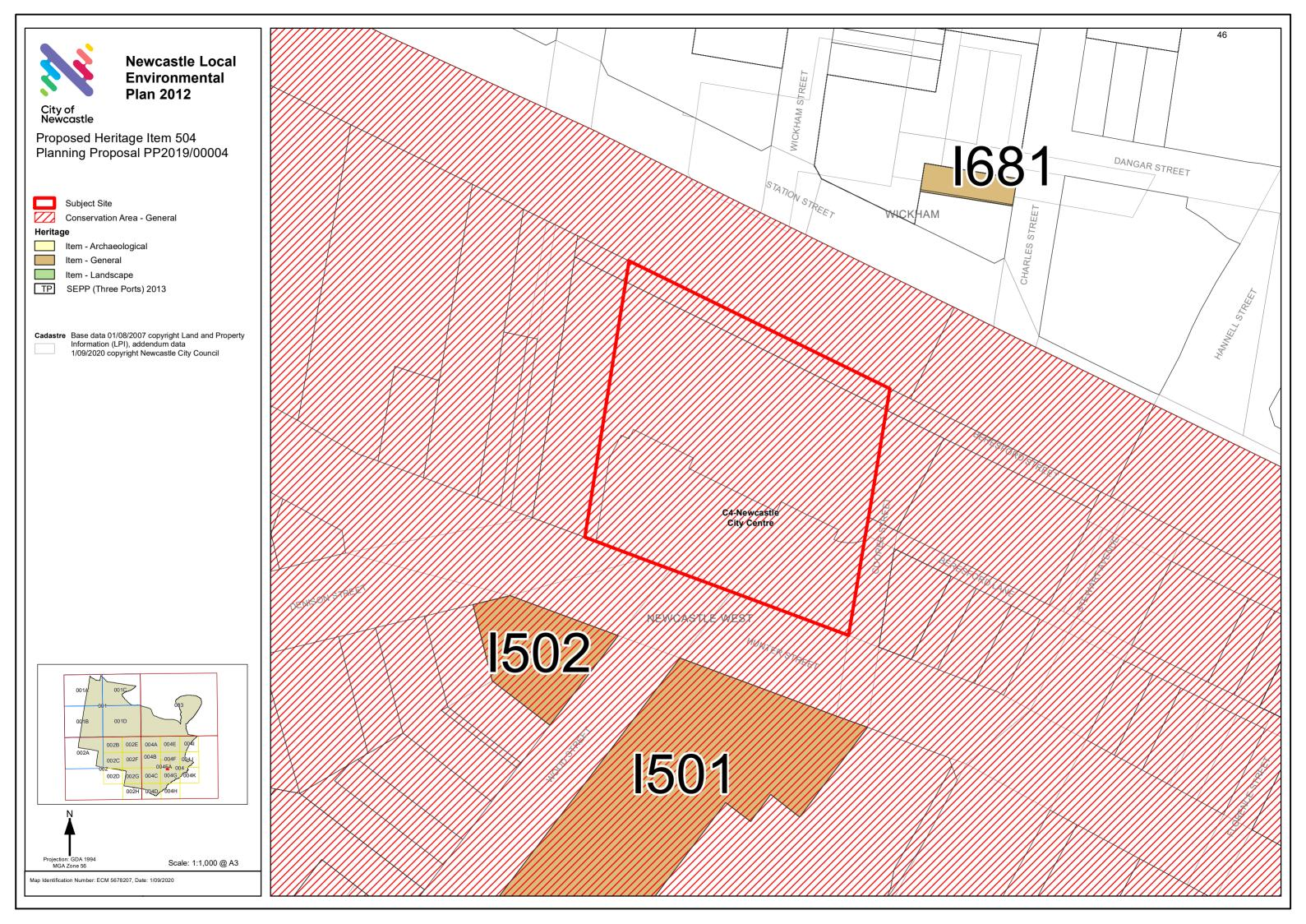
Cadastre Base data 01/08/2007 copyright Land and Property Information (LPI), addendum data 1/09/2020 copyright Newcastle City Council



Scale: 1:1,000 @ A3







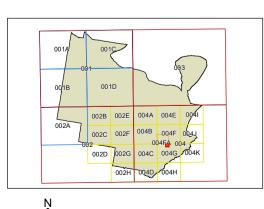


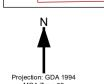
City of Newcastle

Site Map - Items 683 and 684 Planning Proposal 2019/00004

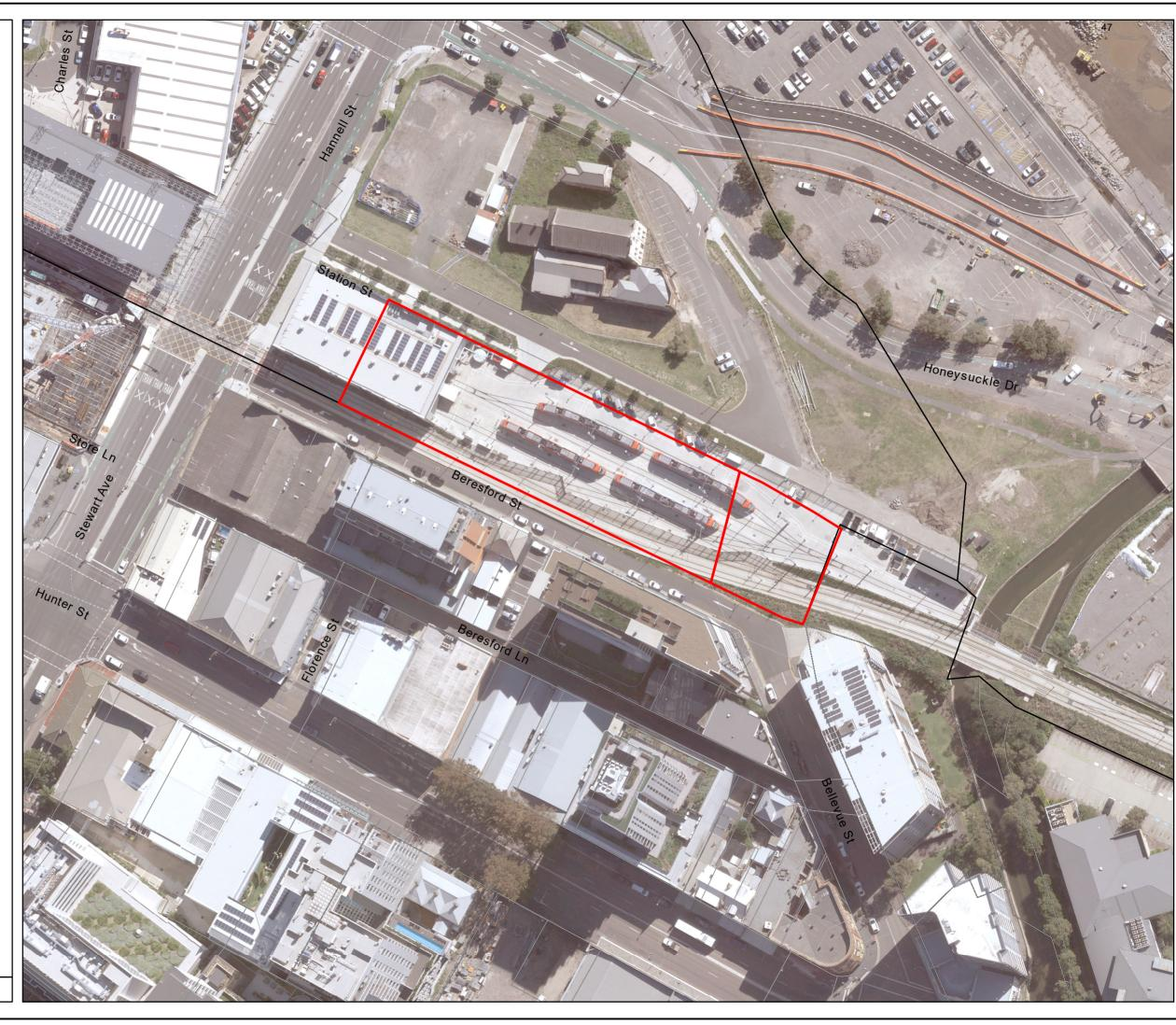
Subject Site

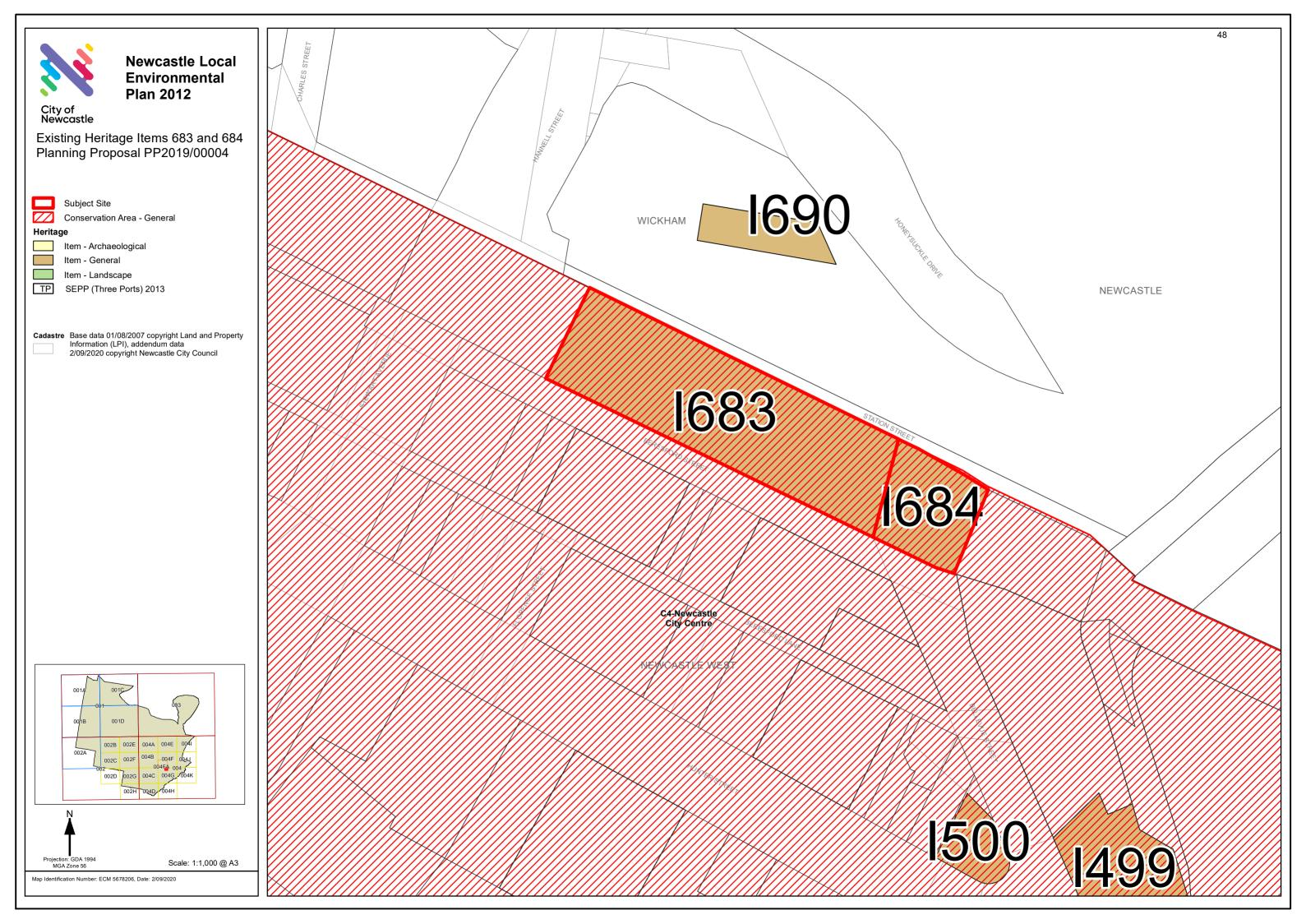
Cadastre Base data 01/08/2007 copyright Land and Property Information (LPI), addendum data 1/09/2020 copyright Newcastle City Council

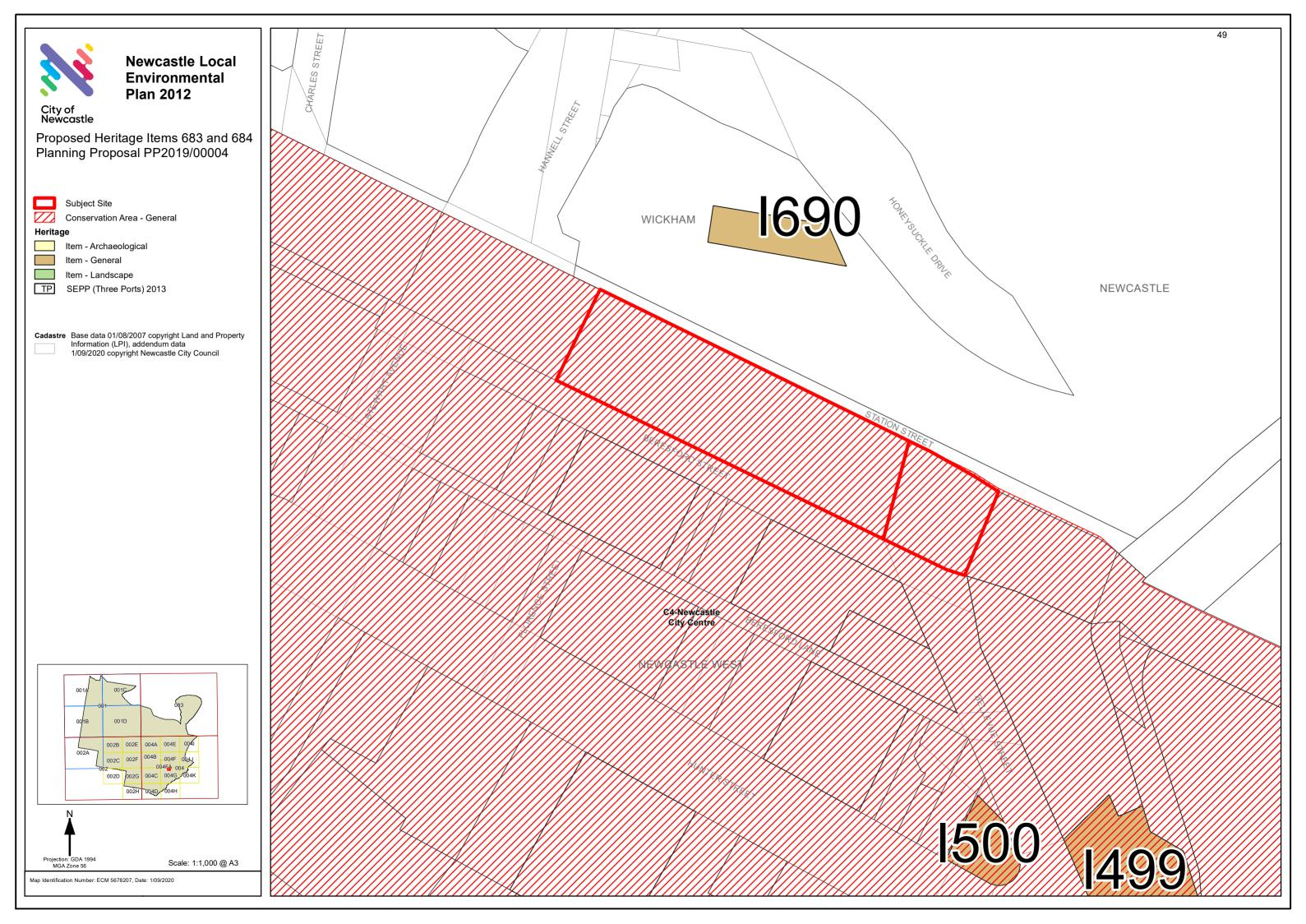




Scale: 1:1,000 @ A3









#### Amendment to Items in Part 1 of the Heritage Schedule:

- Map 1: Site Aerial Photo Rankin Park Hospital\_2 Lookout Road, New Lambton Heights
- Map 2: Existing Heritage Map Rankin Park Hospital\_2 Lookout Road, New Lambton Heights
- Map 3: Proposed Heritage Map Rankin Park Hospital\_2 Lookout Road, New Lambton Heights
- Map 4: Site Aerial Photo Former David Cohen & Co Warehouse\_50 Bolton Street, Newcastle
- Map 5: Existing Heritage Map Former David Cohen & Co Warehouse\_50 Bolton Street, Newcastle
- Map 6: Proposed Heritage Map Former David Cohen & Co Warehouse\_50 Bolton Street, Newcastle
- Map 7: Site Aerial Photo Toll Cottage (former Rose Cottage)\_51 Bolton Street, Newcastle
- Map 8: Existing Heritage Map Toll Cottage (former Rose Cottage)\_51 Bolton Street,
   Newcastle
- Map 9: Proposed Heritage Map Toll Cottage (former Rose Cottage)\_51 Bolton Street, Newcastle
- Map 10: Site Aerial Photo Buchanan Terrace and footpath\_10 to 30 (even) Church Street, Newcastle
- Map 11: Existing Heritage Map Buchanan Terrace and footpath\_10 to 30 (even) Church Street, Newcastle
- Map 12: Proposed Heritage Map Buchanan Terrace and footpath\_10 to 30 (even) Church Street, Newcastle
- Map 13: Site Aerial Photo Remains of AA Co., bridge and fence\_280 Hunter Street, Newcastle
- Map 14: Existing Heritage Map Remains of AA Co., bridge and fence\_280 Hunter Street, Newcastle
- Map 15: Proposed Heritage Map Remains of AA Co., bridge and fence\_280 Hunter Street, Newcastle
- Map 16: Site Aerial Photo Civic Theatre\_373 Hunter Street, Newcastle
- Map 17: Existing Heritage Map Civic Theatre\_373 Hunter Street, Newcastle
- Map 18: Proposed Heritage Map Civic Theatre\_373 Hunter Street, Newcastle
- Map 19: Site Aerial Photo Civic Park\_201 King Street, Newcastle
- Map 20: Existing Heritage Map Civic Park\_201 King Street, Newcastle
- Map 21: Proposed Heritage Map Civic Park\_201 King Street, Newcastle
- Map 22: Site Aerial Photo City Hall and lamp posts\_290 King Street, Newcastle
- Map 23: Existing Heritage Map City Hall and lamp posts\_290 King Street, Newcastle
- Map 24: Proposed Heritage Map City Hall and lamp posts\_290 King Street, Newcastle

- Map 25: Site Aerial Photo Former Coutts Sailor Home\_16 Bond Street and 88A Scott Street, Newcastle
- Map 26: Existing Heritage Map Former Coutts Sailor Home\_16 Bond Street and 88A Scott Street, Newcastle
- Map 27: Proposed Heritage Map Former Coutts Sailor Home\_16 Bond Street and 88A Scott Street, Newcastle
- Map 28: Site Aerial Photo Newcastle Railway Station\_110 Scott Street, Newcastle
- Map 29: Existing Heritage Map Newcastle Railway Station\_110 Scott Street, Newcastle
- Map 30: Proposed Heritage Map Newcastle Railway Station\_110 Scott Street, Newcastle
- Map 31: Site Aerial Photo Terrace\_50 to 62 (even) Watt Street, Newcastle
- Map 32: Existing Heritage Map Terrace\_50 to 62 (even) Watt Street, Newcastle
- Map 33: Proposed Heritage Map Terrace\_50 to 62 (even) Watt Street, Newcastle
- Map 34: Site Aerial Photo Former Castlemaine Brewery\_787 Hunter Street, Newcastle West
- Map 35: Existing Heritage Map Former Castlemaine Brewery\_787 Hunter Street, Newcastle
  West
- Map 36: Proposed Heritage Map Former Castlemaine Brewery\_787 Hunter Street, Newcastle
  West
- Map 37: Site Aerial Photo Remnant Garden\_1, 2, 4, 5A-5D and 6, 7 and 8 Murray Dwyer Circuit, Mayfield West
- Map 38: Existing Heritage Map Remnant Garden\_1, 2, 4, 5A-5D and 6, 7 and 8 Murray Dwyer Circuit, Mayfield West
- Map 39: Proposed Heritage Map Remnant Garden\_1, 2, 4, 5A-5D and 6, 7 and 8 Murray Dwyer Circuit, Mayfield West

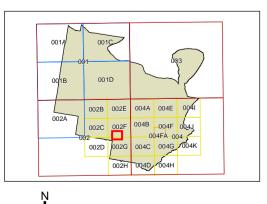


City of Newcastle

Site Map - Item 356 Planning Proposal 2019/00004

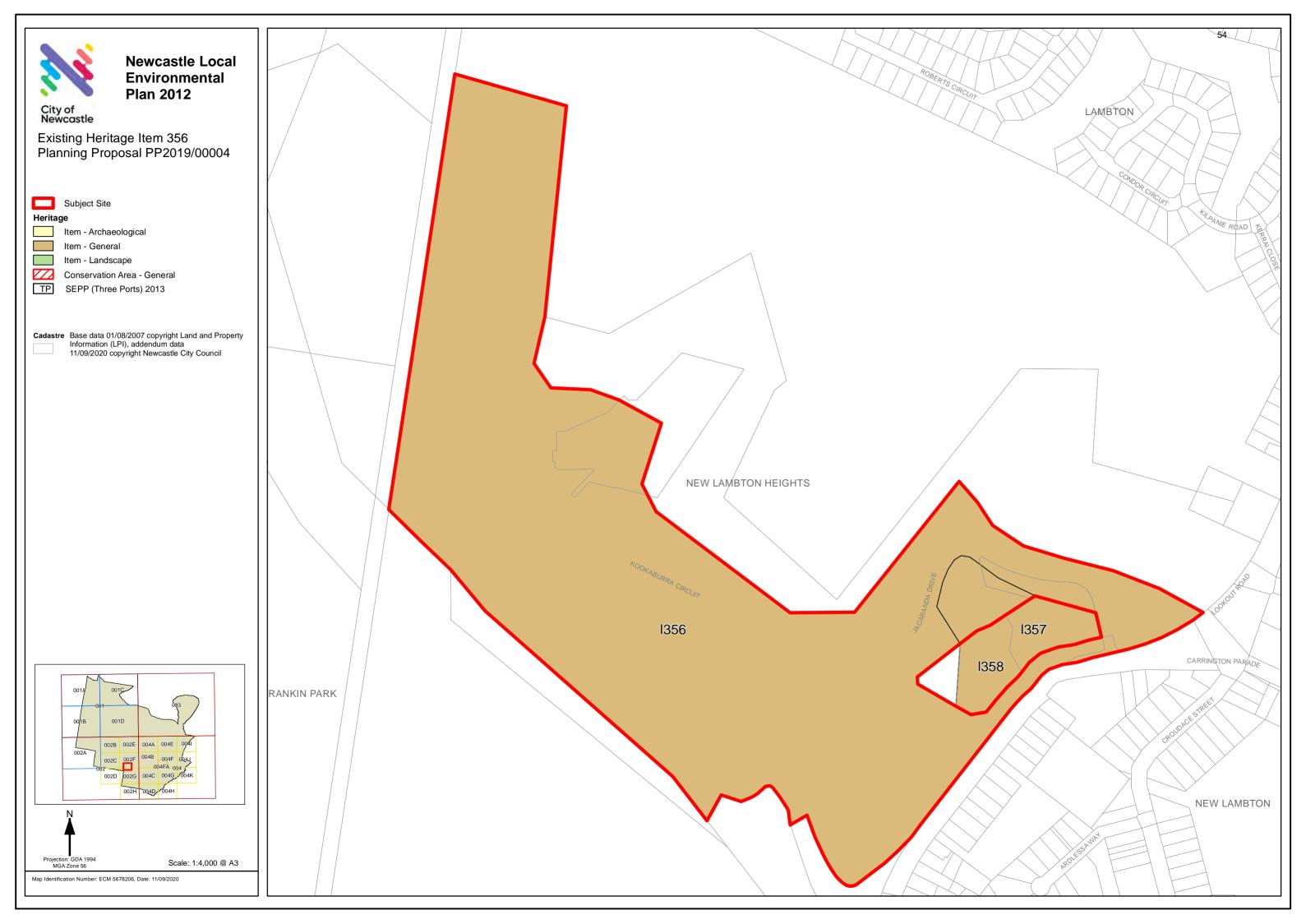
Subject Site

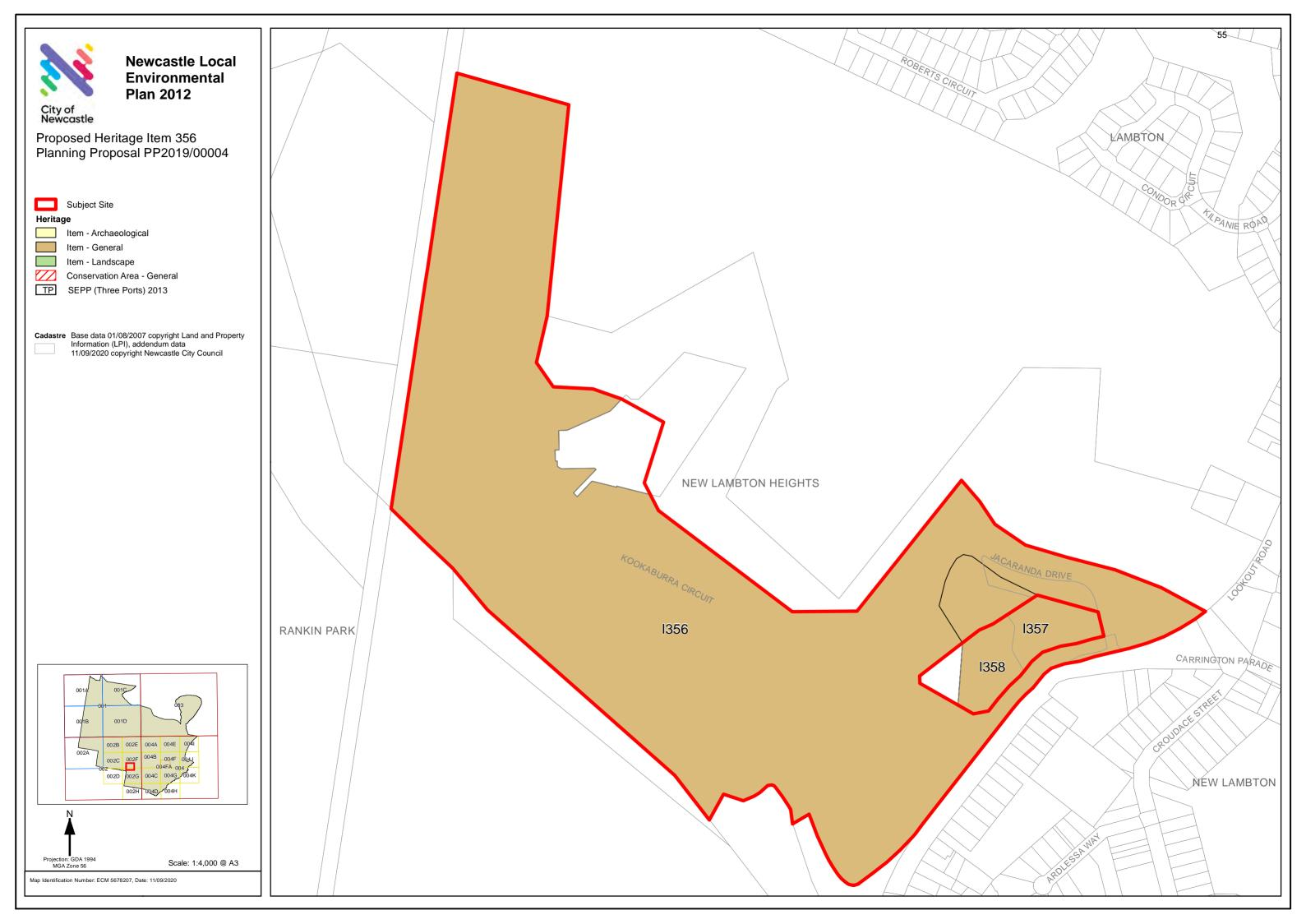
Cadastre Base data 01/08/2007 copyright Land and Property Information (LPI), addendum data 11/09/2020 copyright Newcastle City Council



Scale: 1:4,000 @ A3







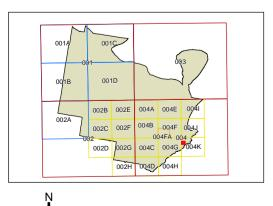


City of Newcastle

Site Map - Item 369 Planning Proposal 2019/00004

Subject Site

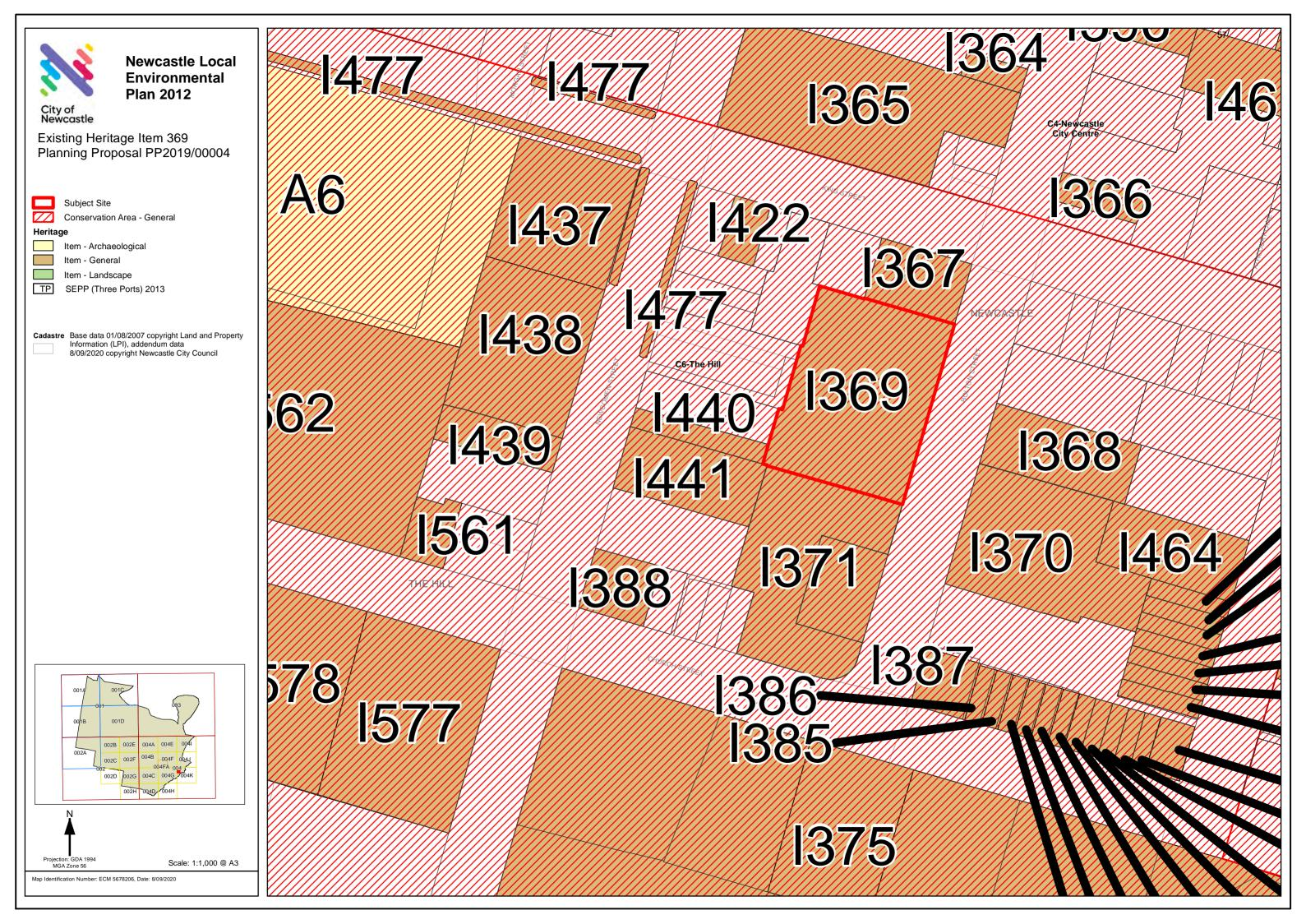
Cadastre Base data 01/08/2007 copyright Land and Property Information (LPI), addendum data 8/09/2020 copyright Newcastle City Council

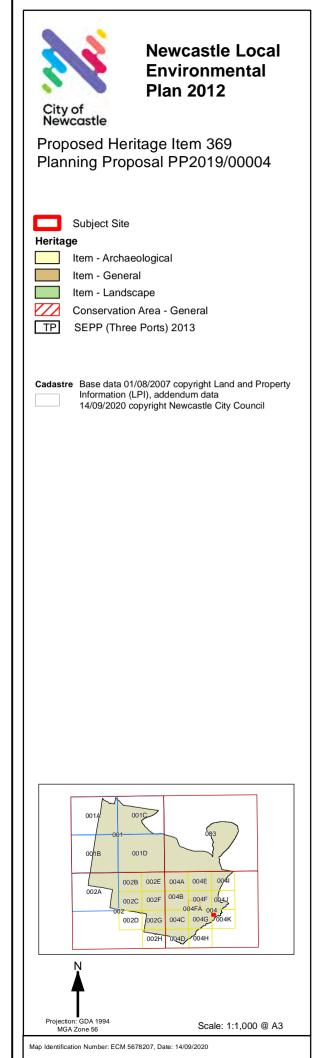


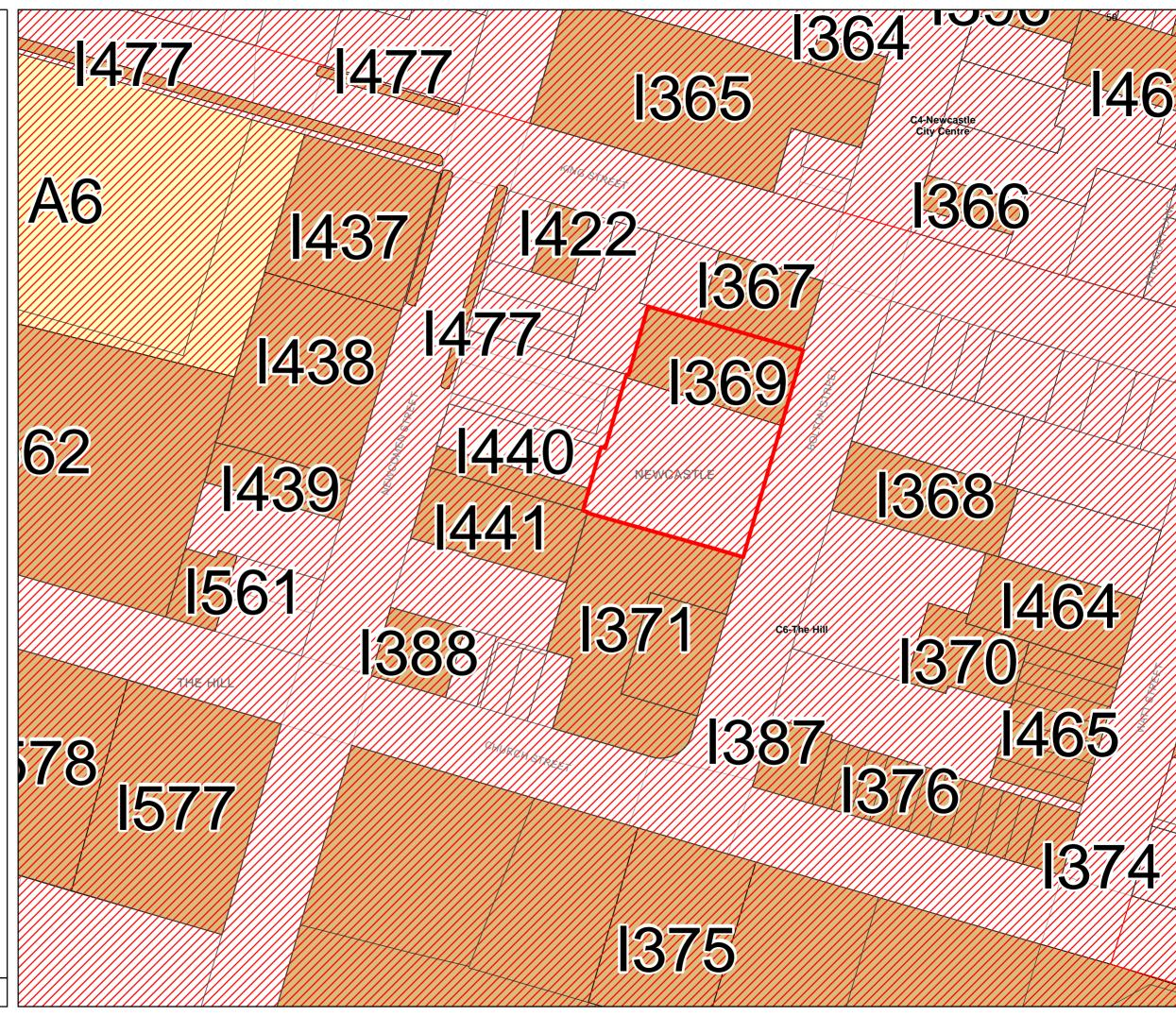


Scale: 1:1,000 @ A3









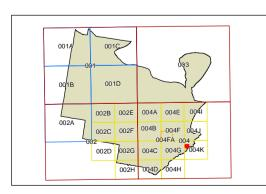


City of Newcastle

Site Map - Item 370 Planning Proposal 2019/00004

Subject Site

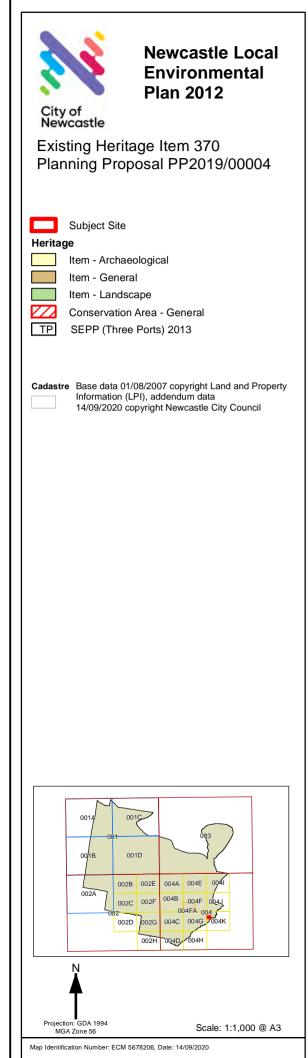
Cadastre Base data 01/08/2007 copyright Land and Property Information (LPI), addendum data 14/09/2020 copyright Newcastle City Council

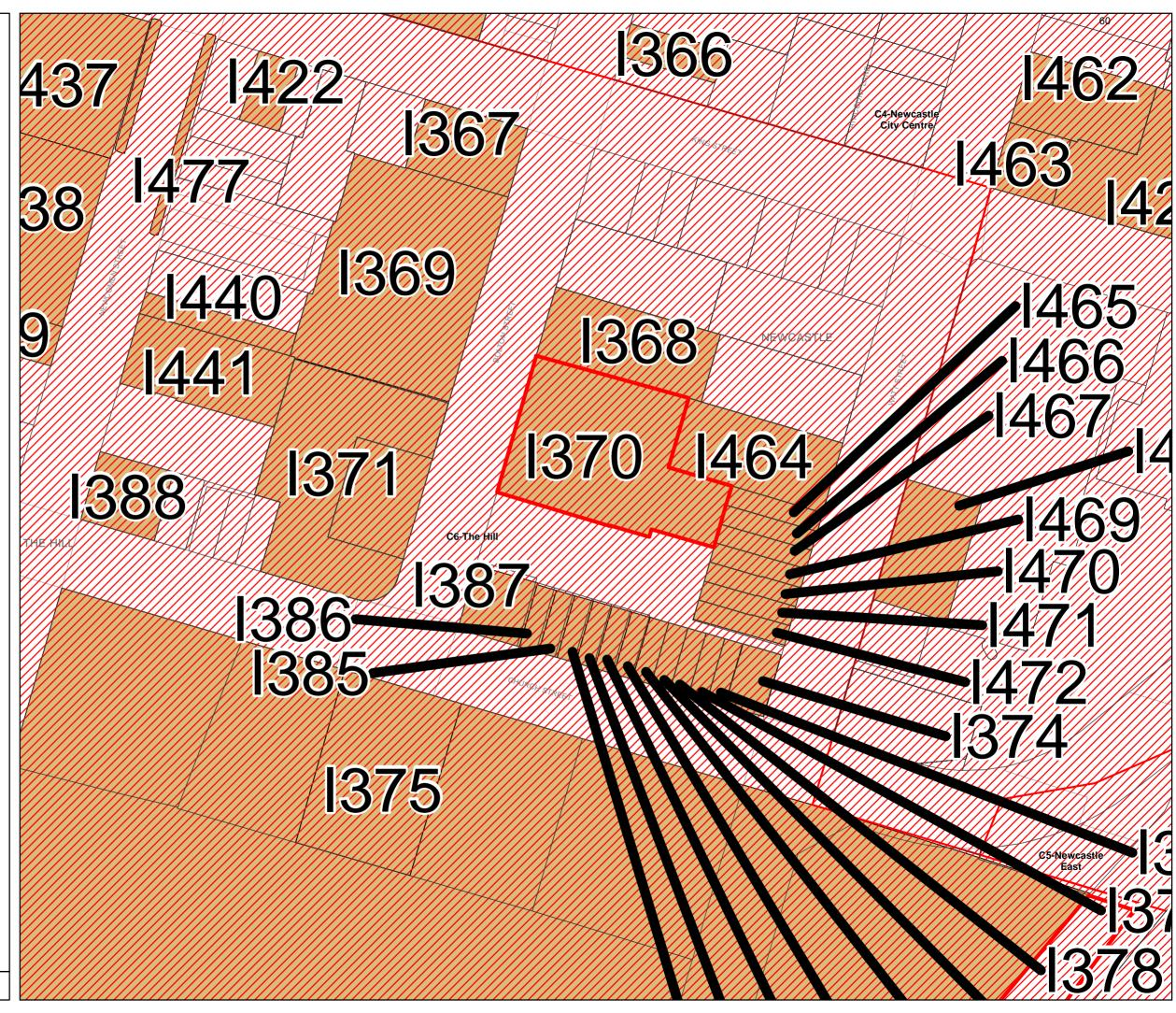


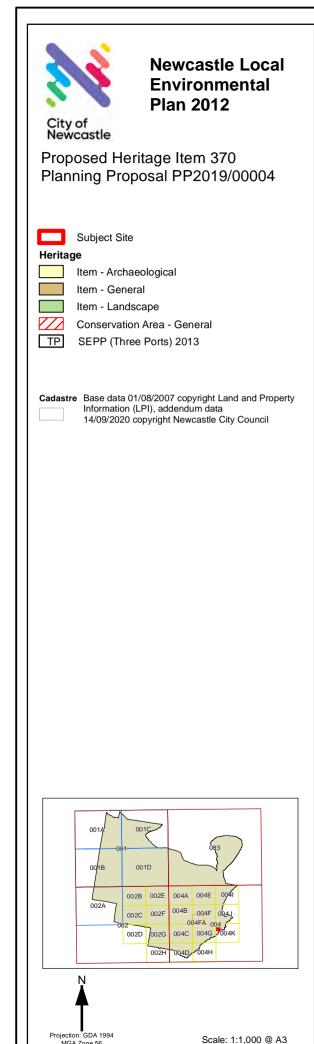


Scale: 1:1,000 @ A3

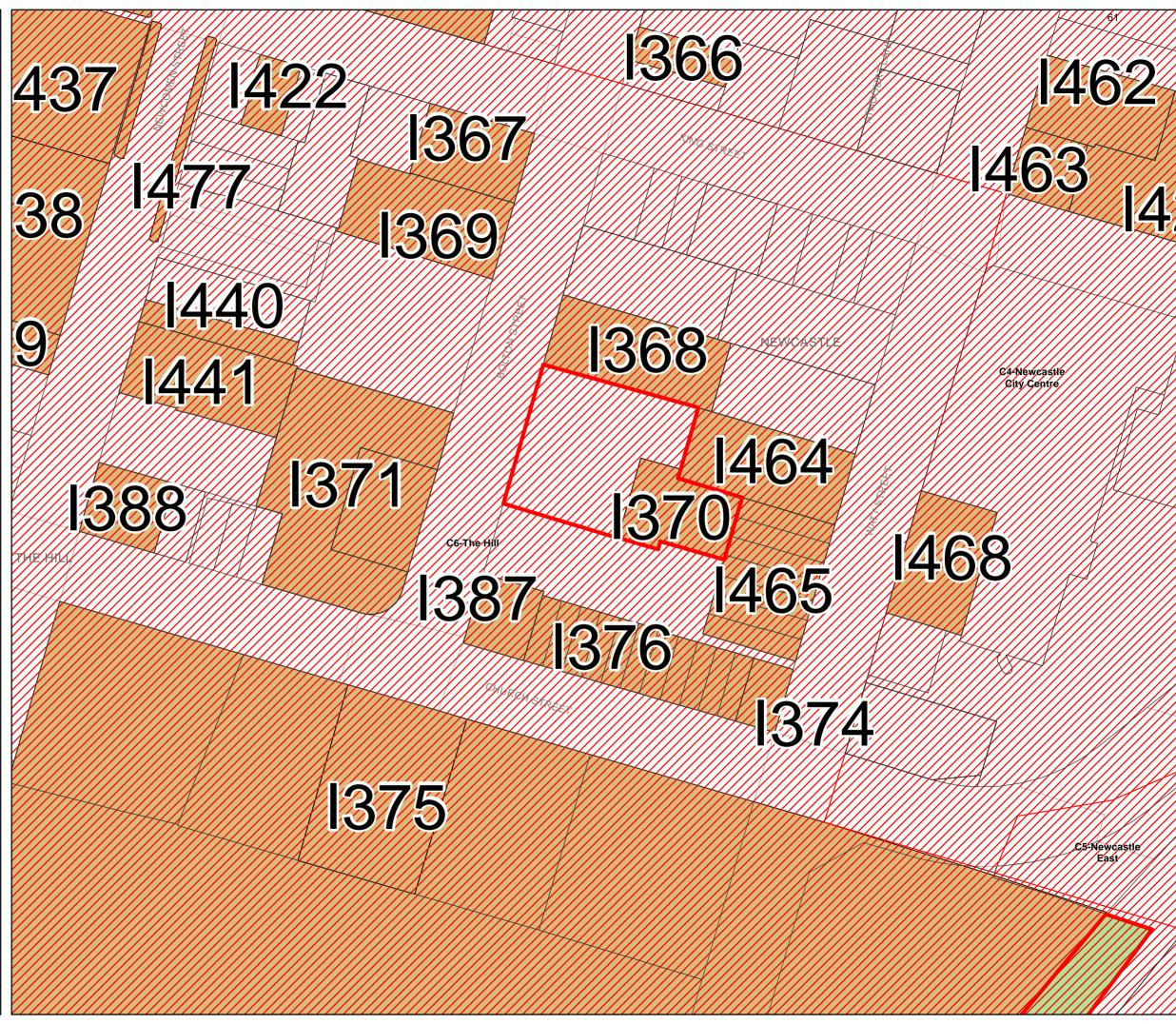








Map Identification Number: ECM 5678207, Date: 14/09/2020



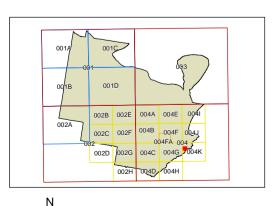


City of Newcastle

Site Map - Item 376 Planning Proposal 2019/00004

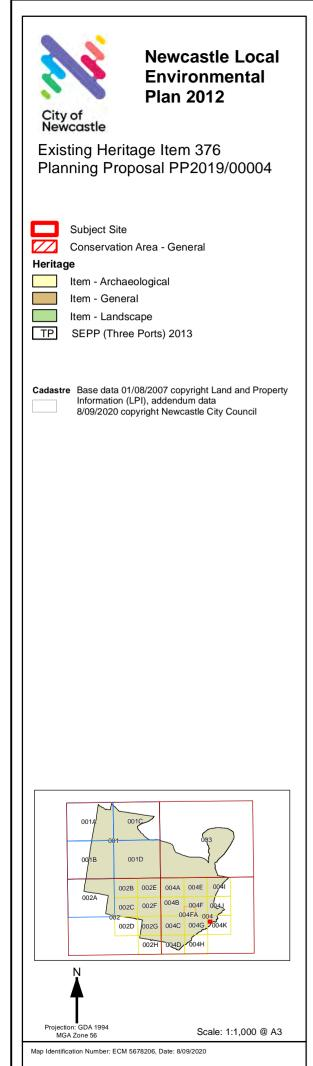
Subject Site

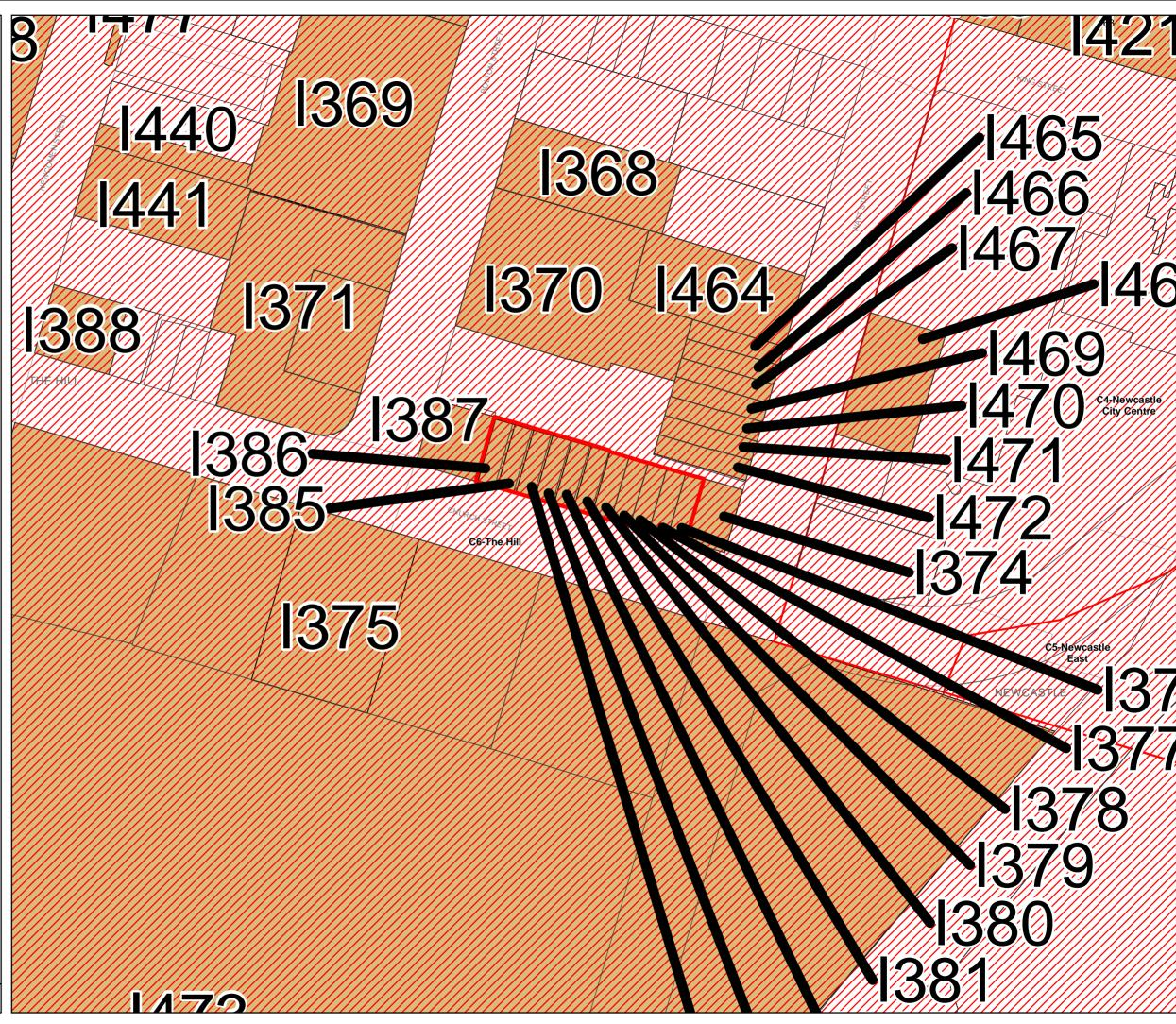
Cadastre Base data 01/08/2007 copyright Land and Property Information (LPI), addendum data 8/09/2020 copyright Newcastle City Council

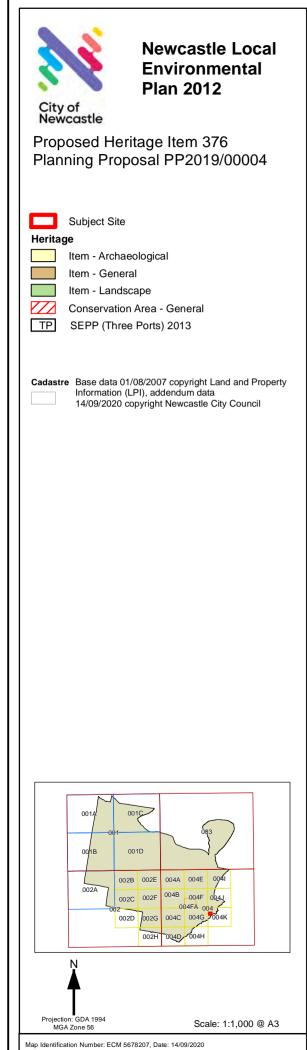


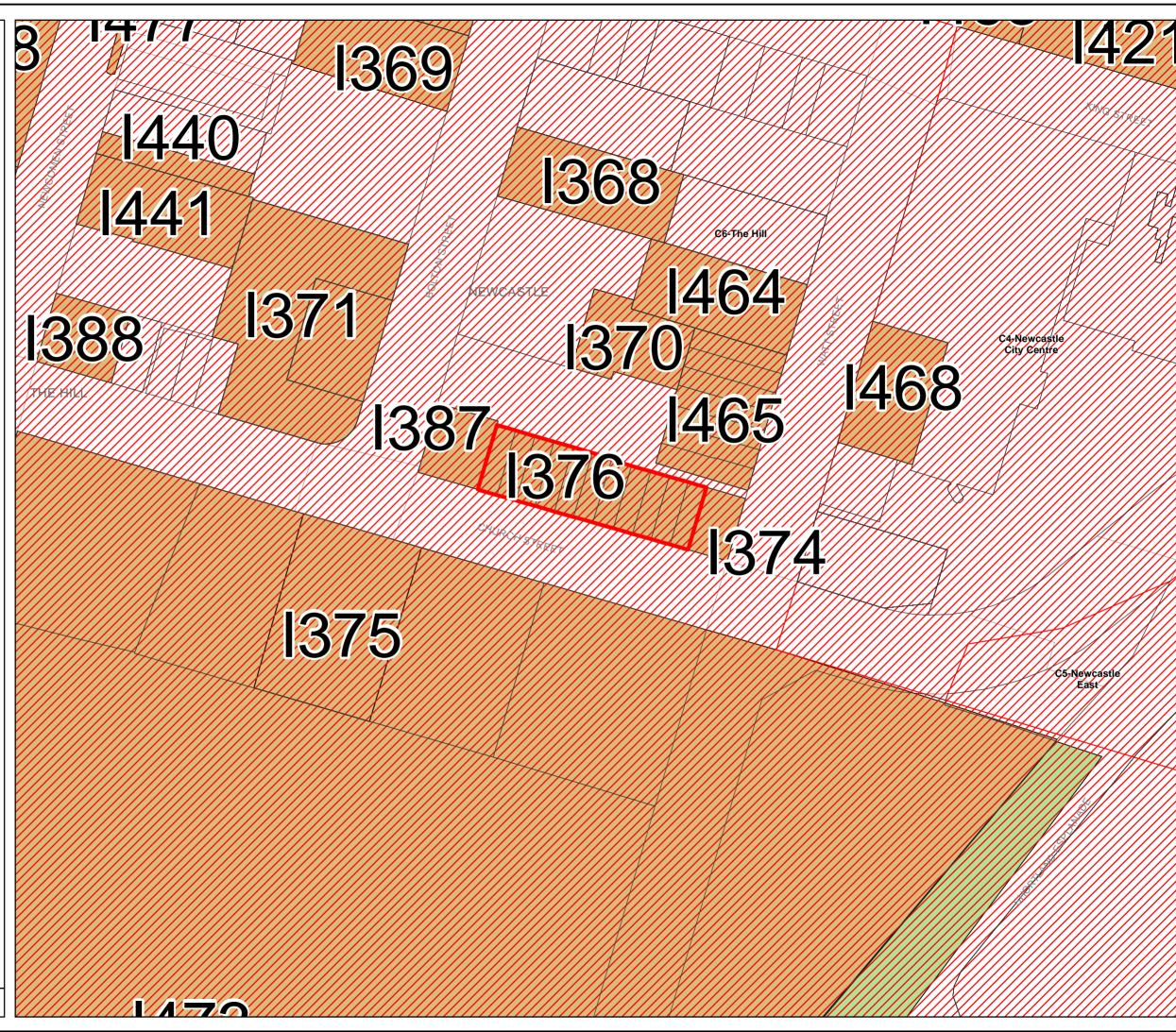
Scale: 1:1,000 @ A3











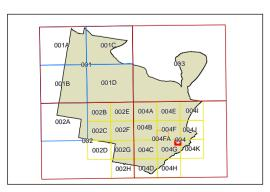


City of Newcastle

Site Map - Item 418 Planning Proposal 2019/00004

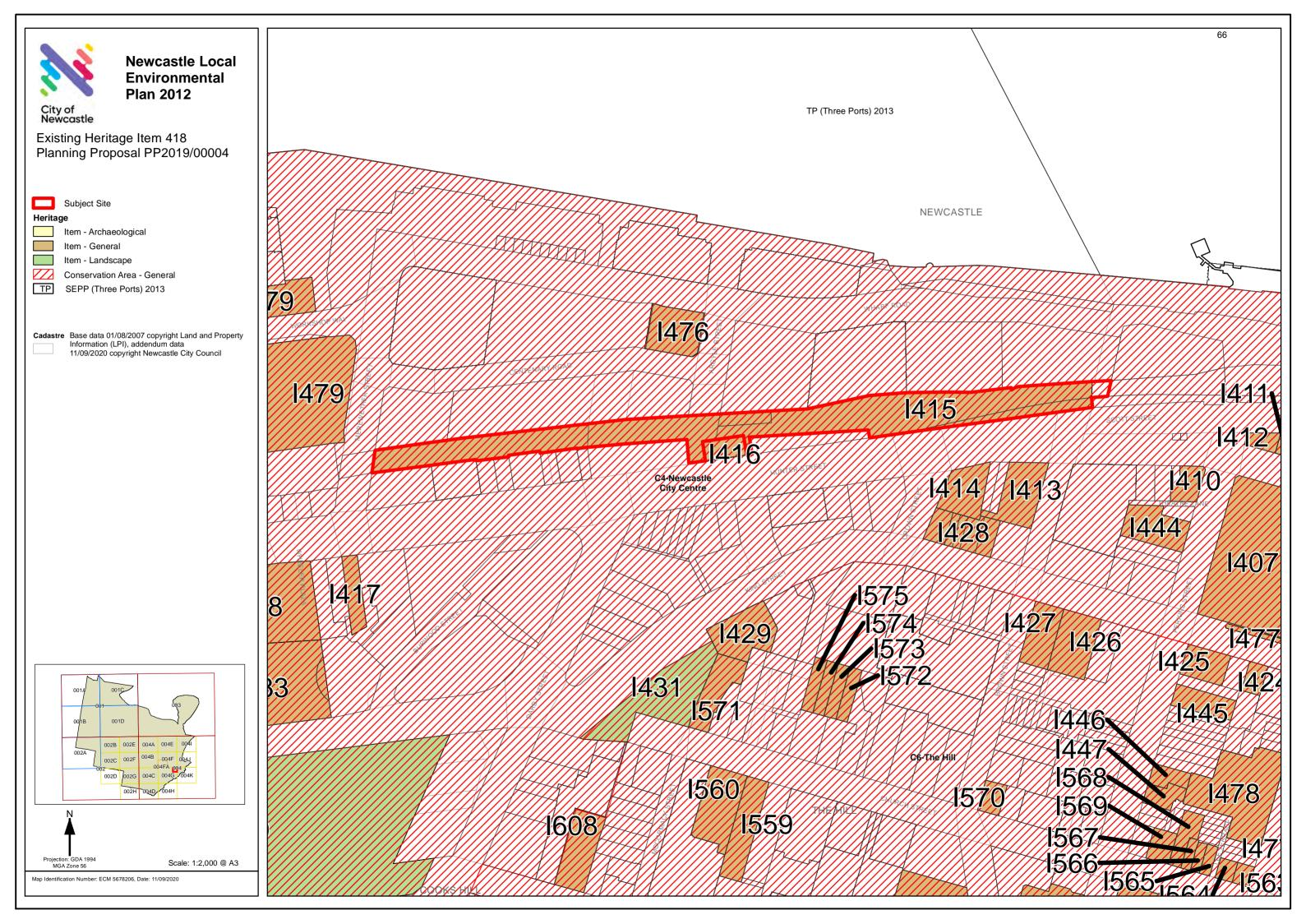
Subject Site

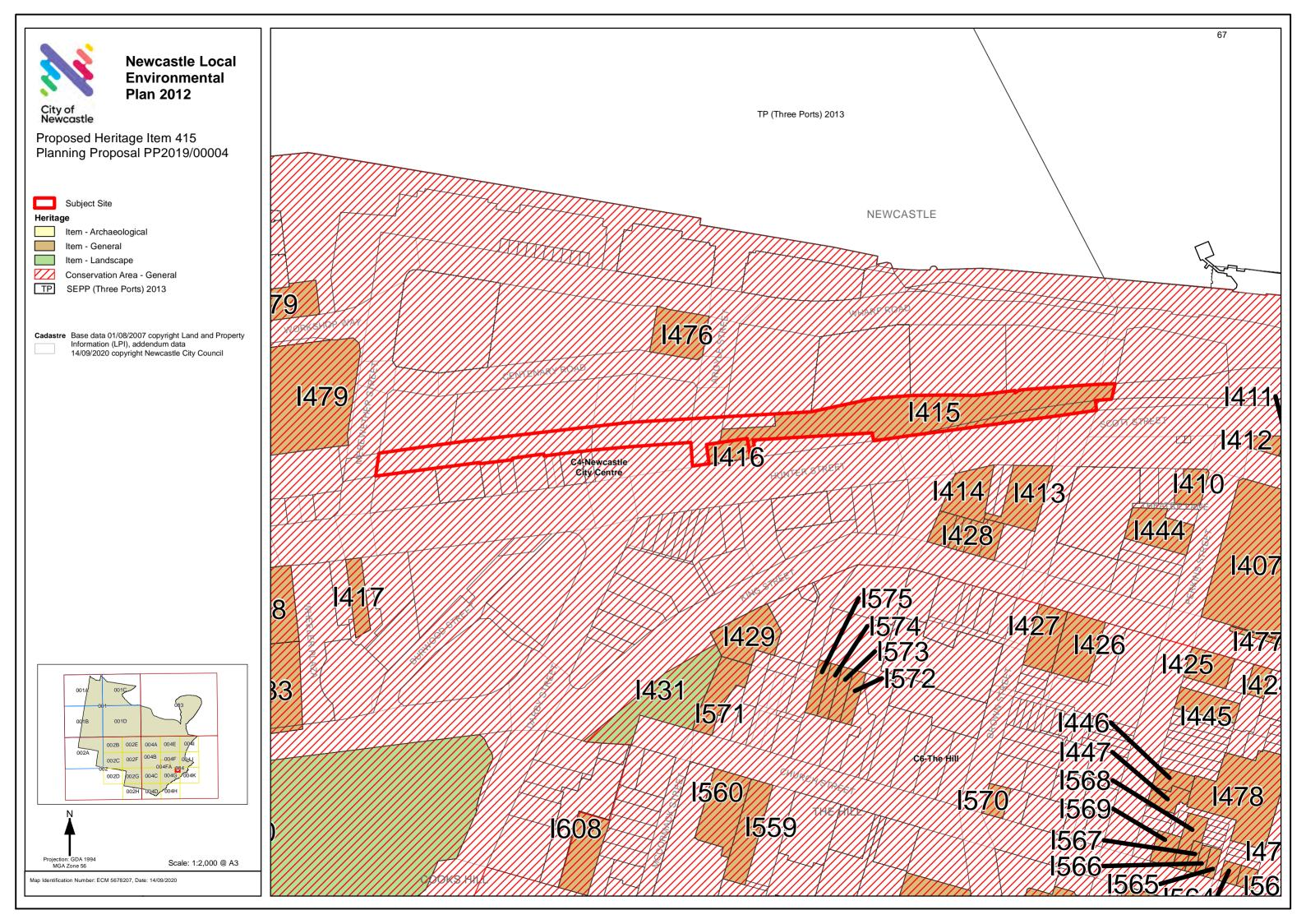
Cadastre Base data 01/08/2007 copyright Land and Property Information (LPI), addendum data 11/09/2020 copyright Newcastle City Council



Scale: 1:2,000 @ A3







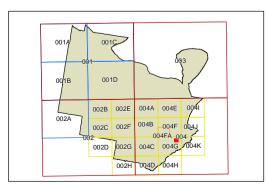


City of Newcastle

Site Map - Item 418 Planning Proposal 2019/00004

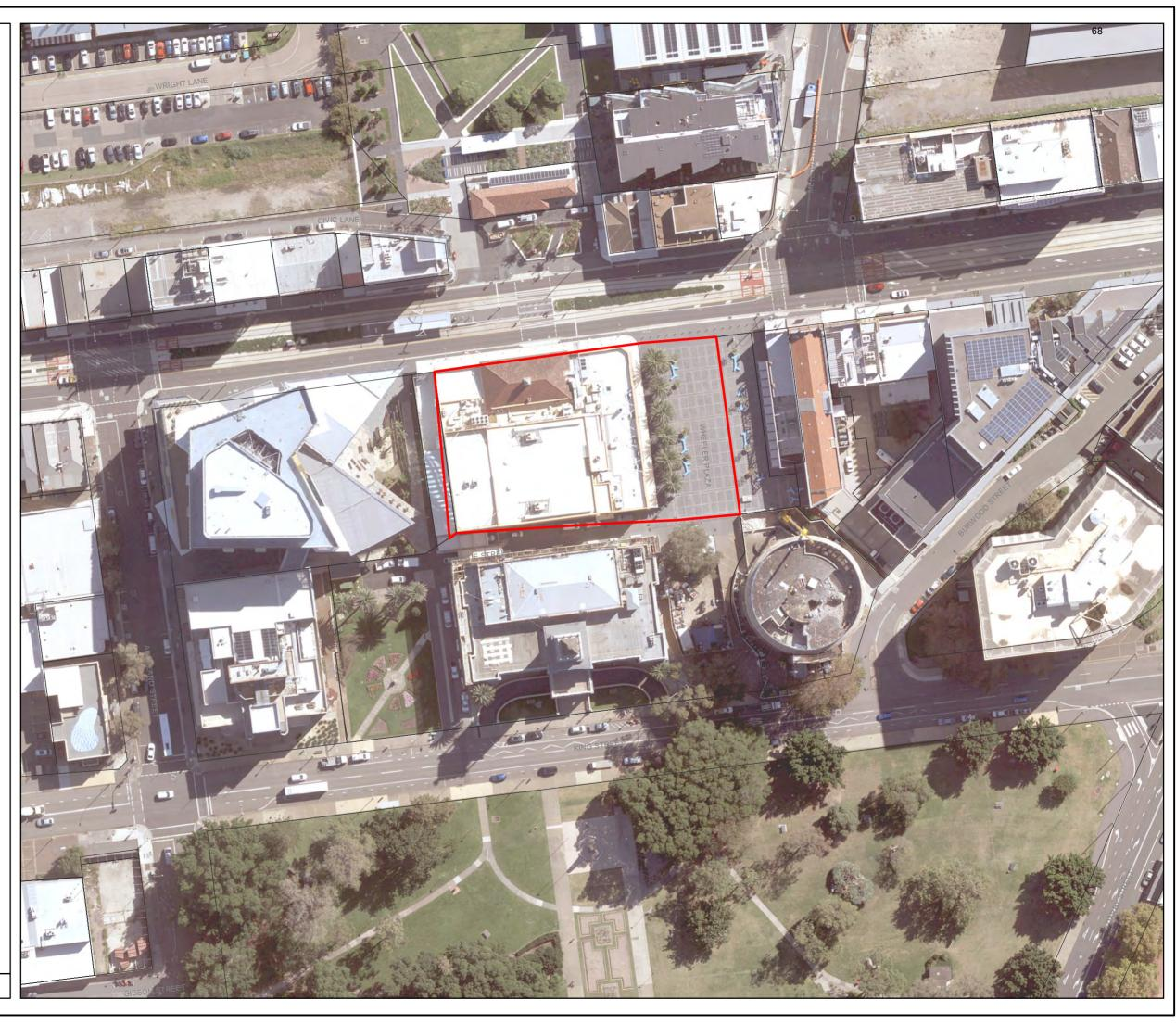
Subject Site

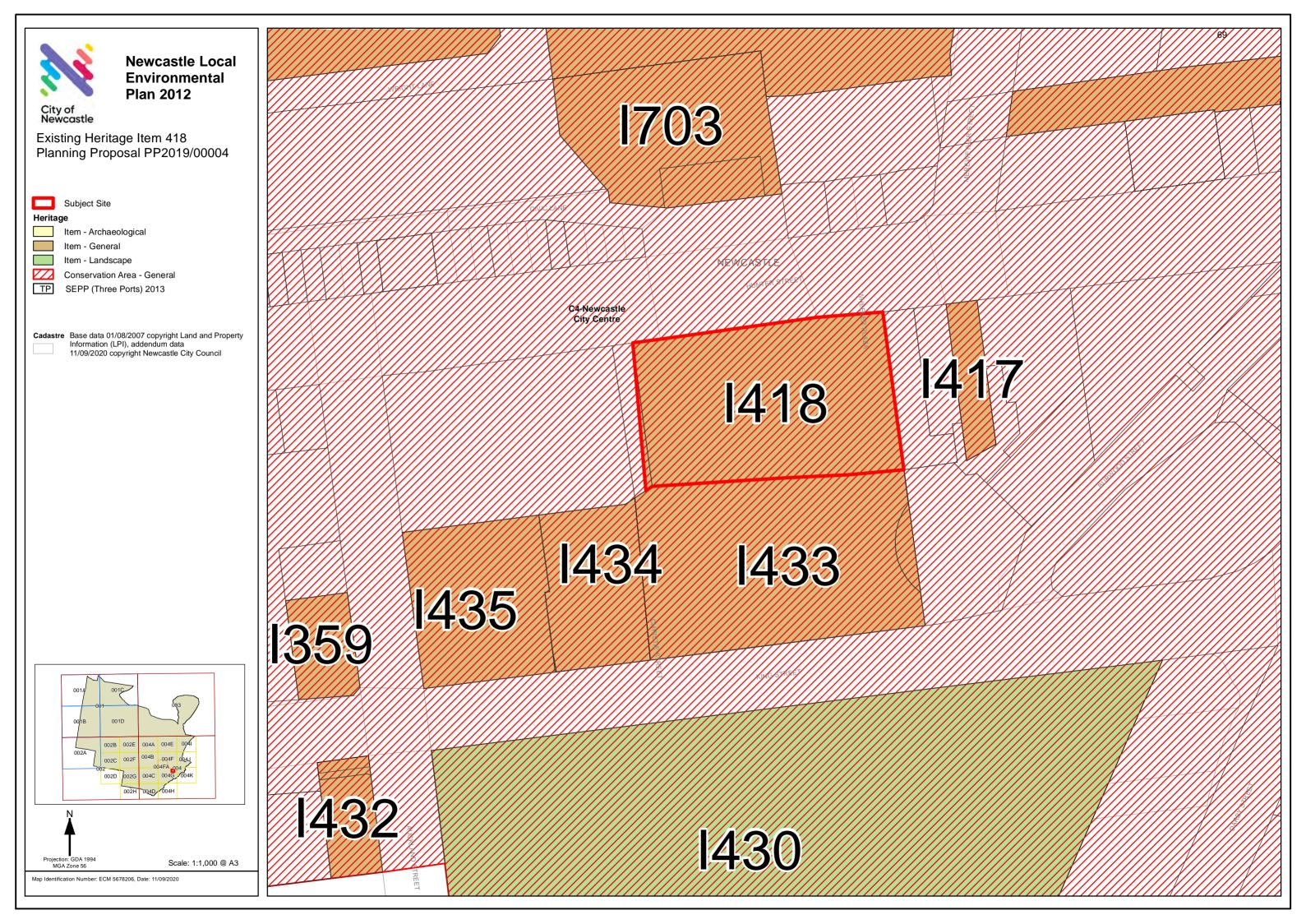
Cadastre Base data 01/08/2007 copyright Land and Property Information (LPI), addendum data 11/09/2020 copyright Newcastle City Council

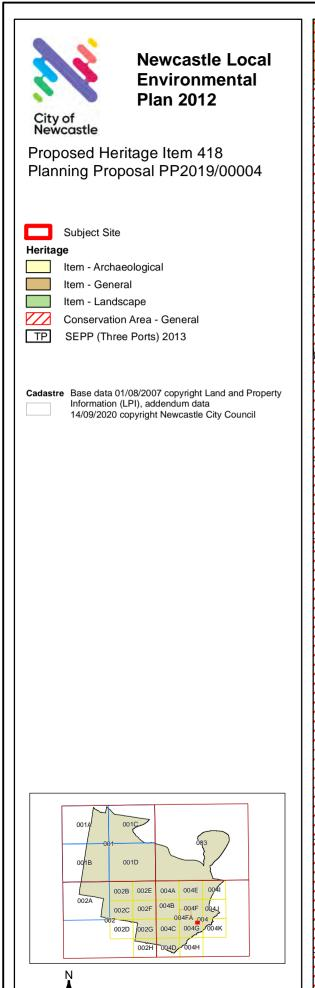




Scale: 1:1,000 @ A3

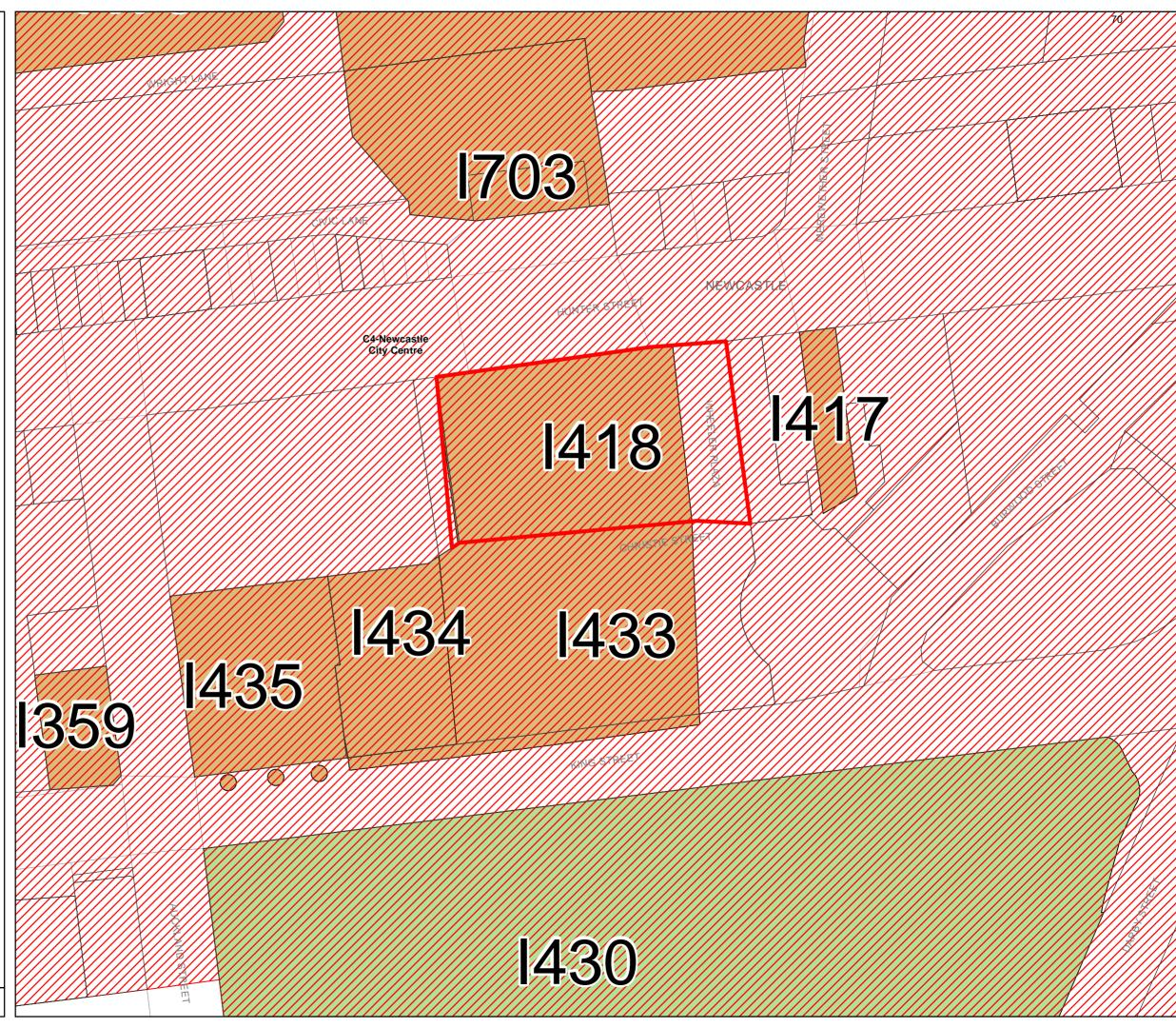






Scale: 1:1,000 @ A3

Map Identification Number: ECM 5678207, Date: 14/09/2020



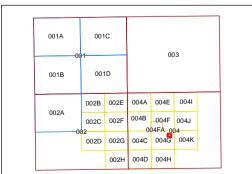


City of Newcastle

Site Map - Item 430 Planning Proposal 2019/00004

Subject Site


Cadastre Base data 01/08/2007 copyright Land and Property Information (LPI), addendum data 8/09/2020 copyright Newcastle City Council

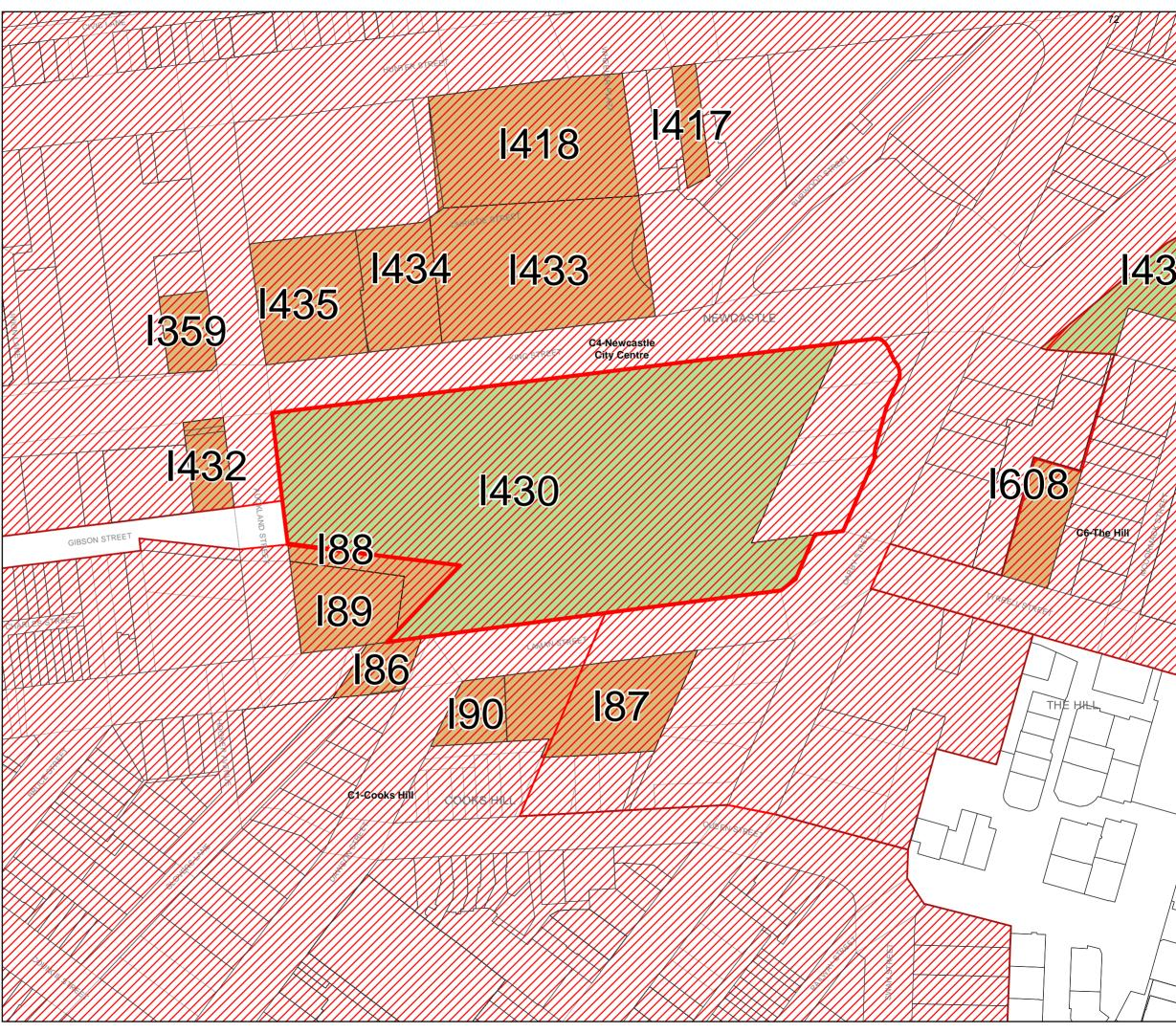


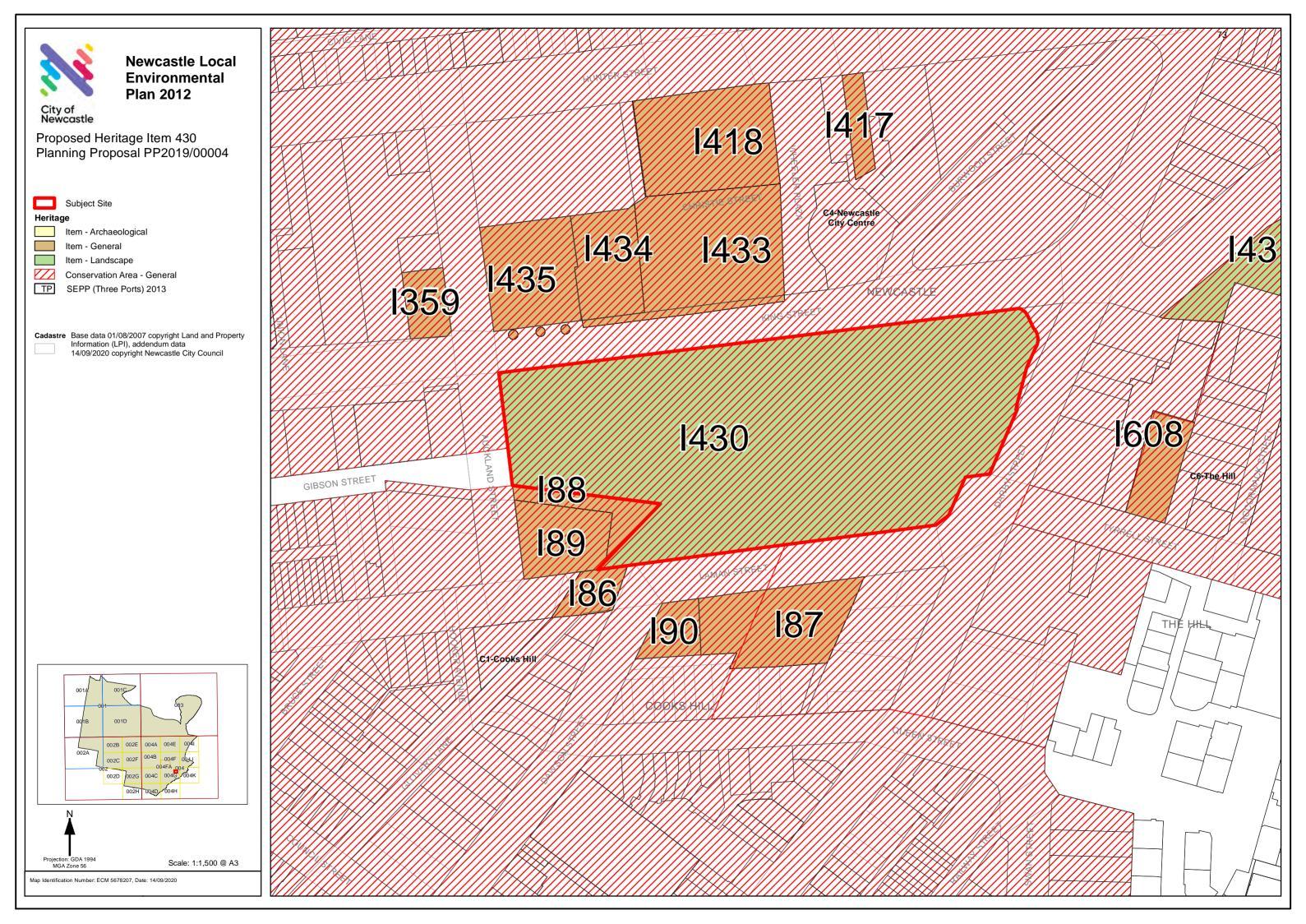


Scale: 1:1,500 @ A3









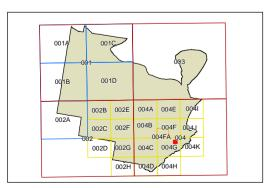


City of Newcastle

Site Map - Item 433 Planning Proposal 2019/00004

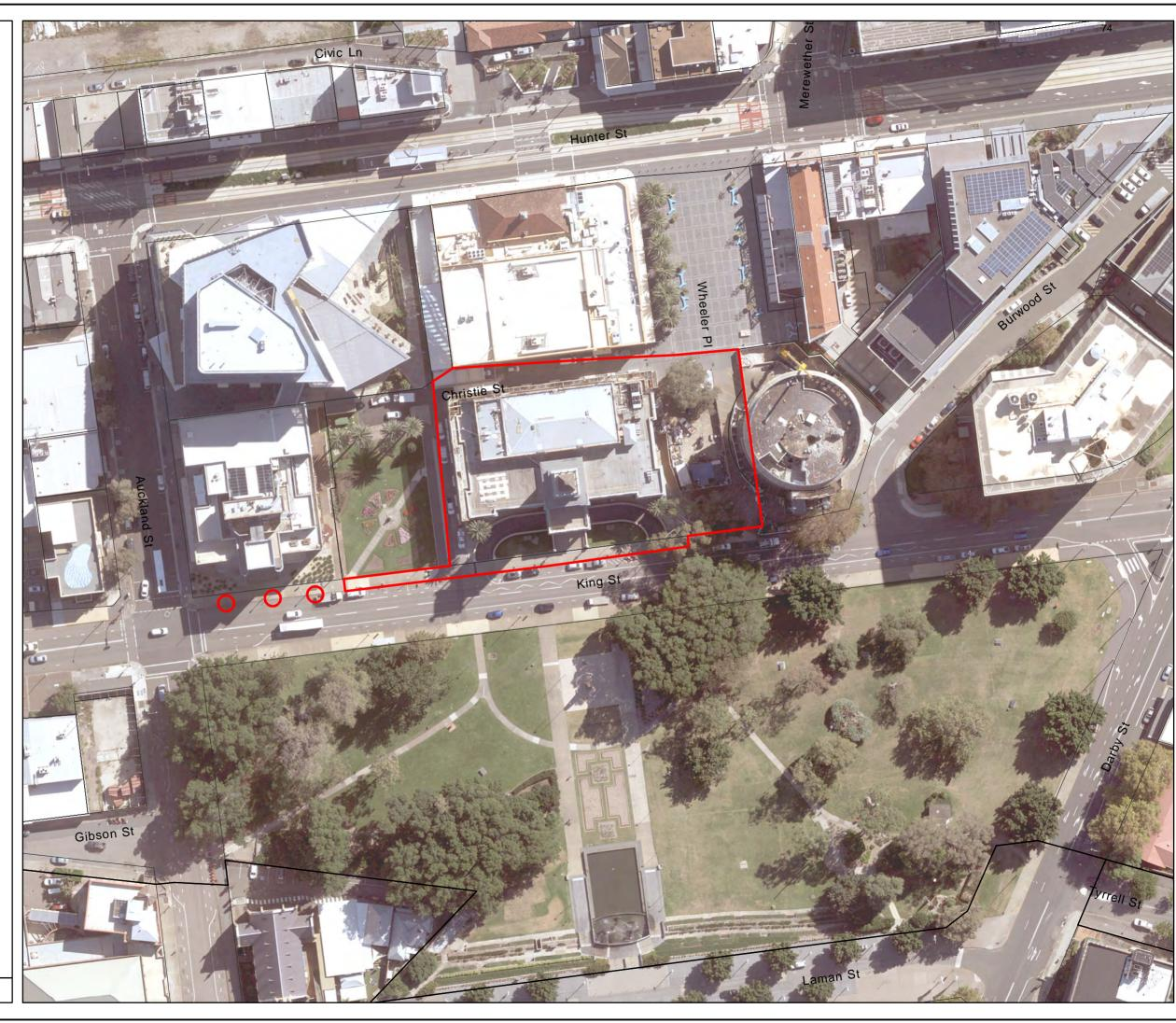
Subject Site

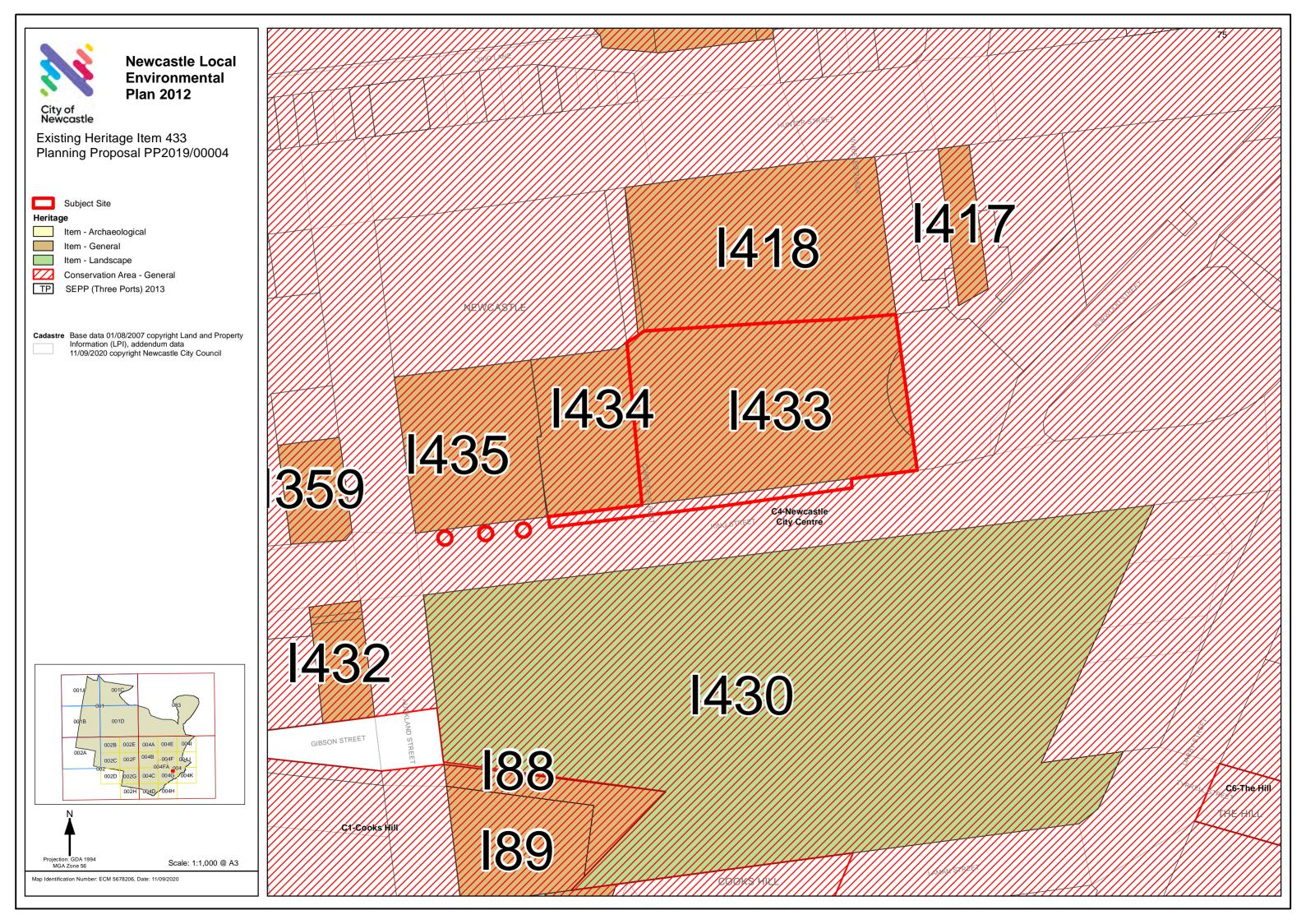
Cadastre Base data 01/08/2007 copyright Land and Property Information (LPI), addendum data 11/09/2020 copyright Newcastle City Council

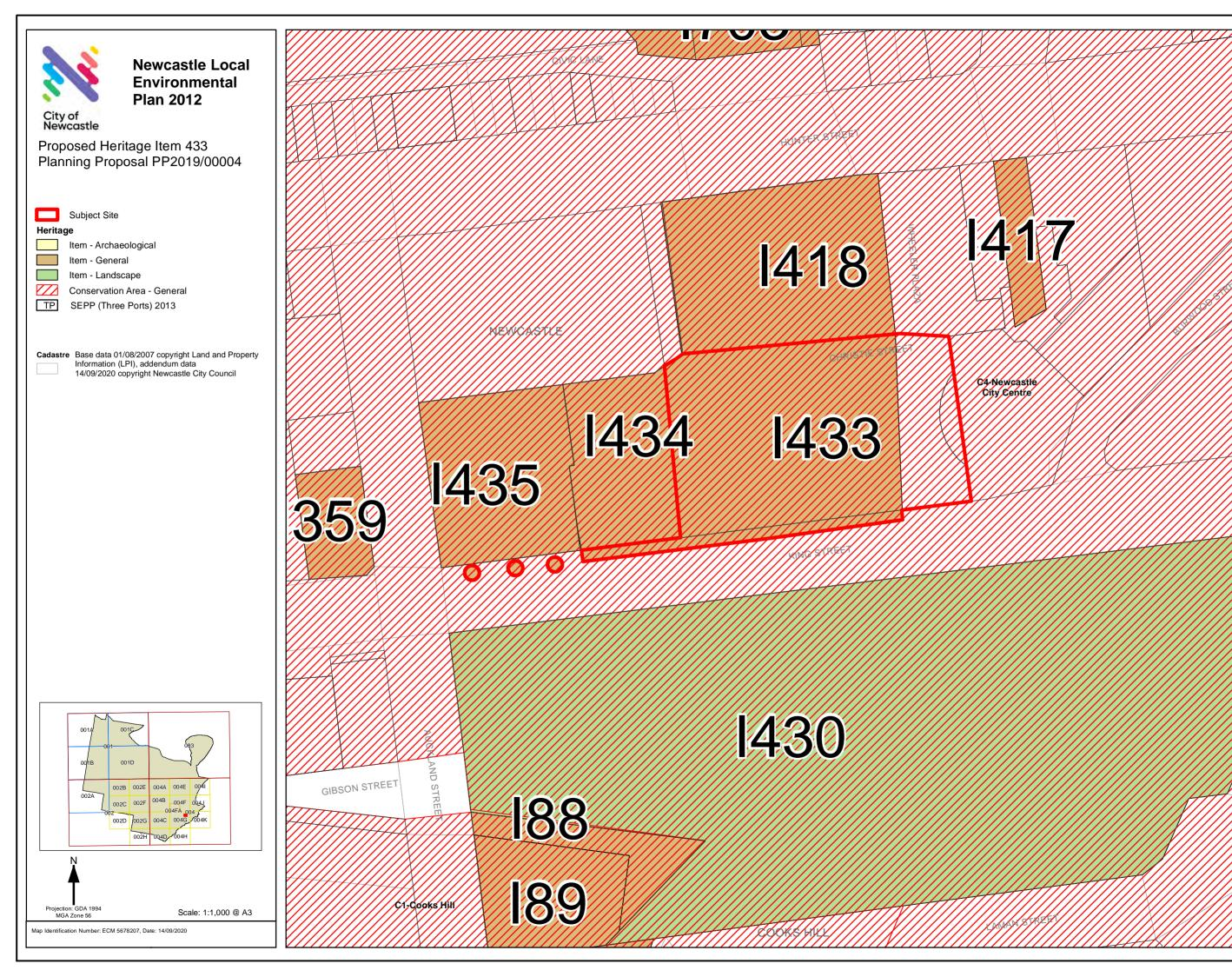


Scale: 1:1,000 @ A3

Map Identification Number: ECM 6139046, Date: 11/09/2020







C6-The Hill

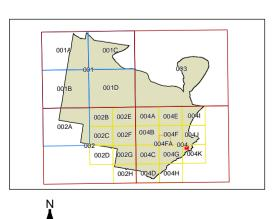


City of Newcastle

Site Map - Item 450 Planning Proposal 2019/00004

Subject Site

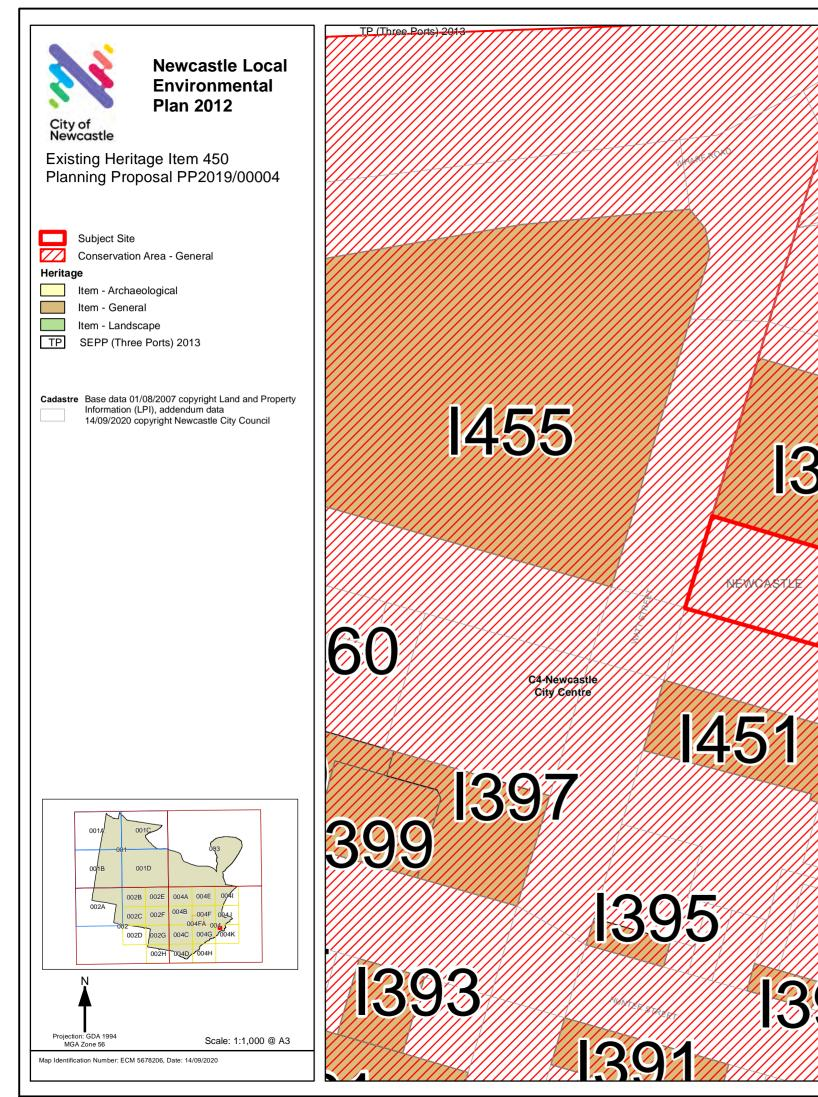
Cadastre Base data 01/08/2007 copyright Land and Property Information (LPI), addendum data 14/09/2020 copyright Newcastle City Council

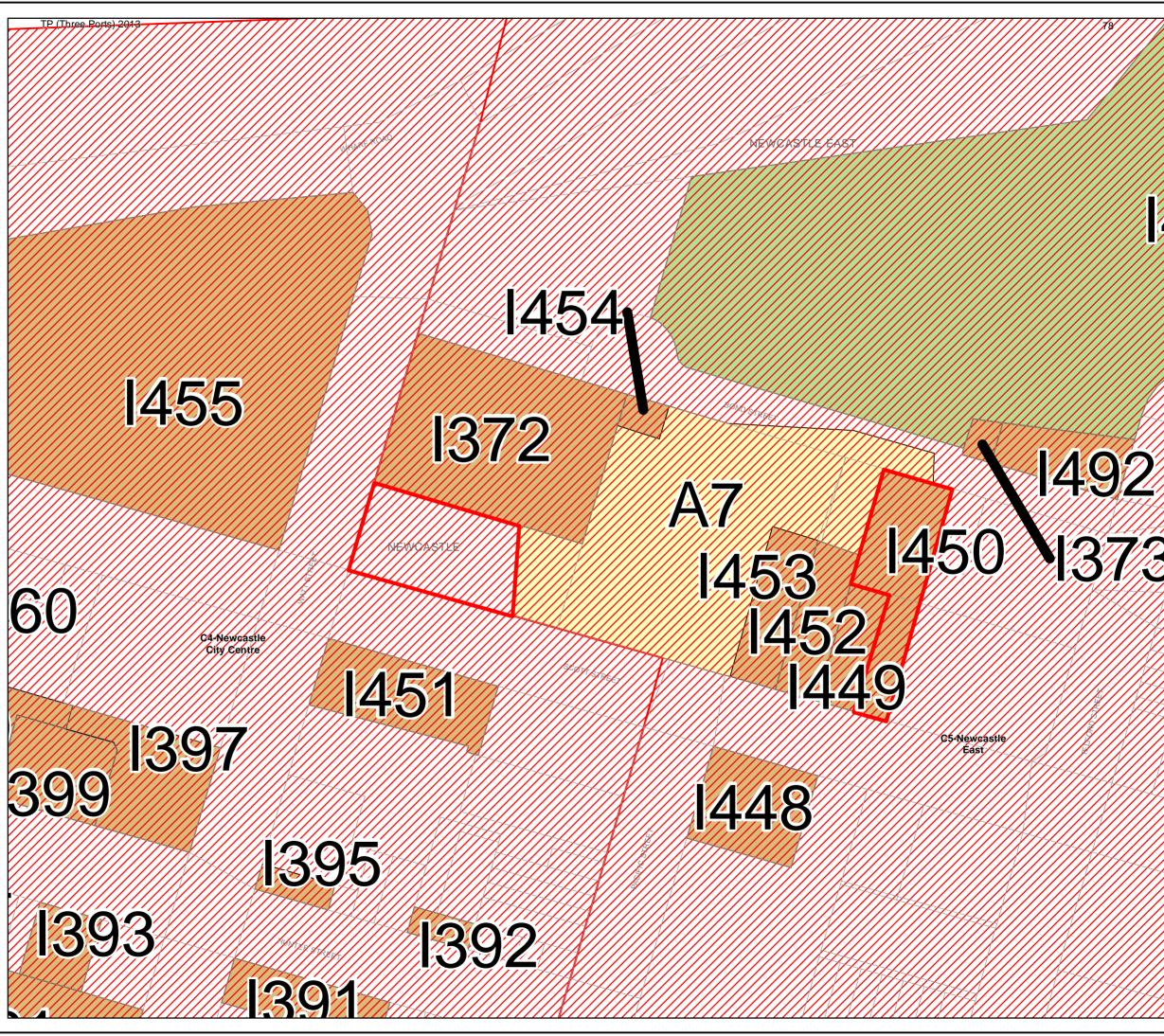


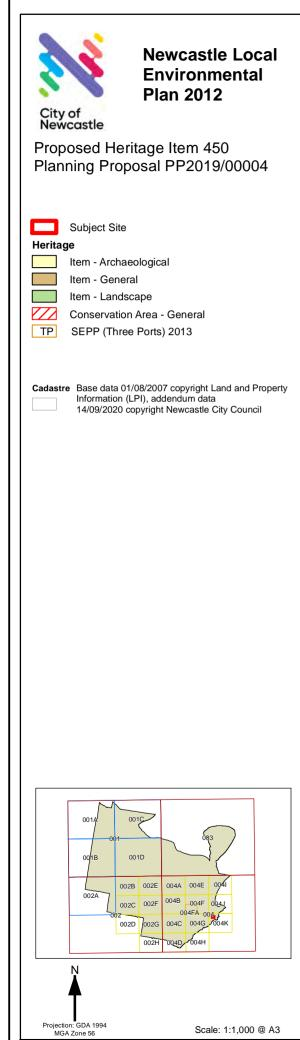
Scale: 1:1,000 @ A3

Map Identification Number: ECM 6139046, Date: 14/09/2020

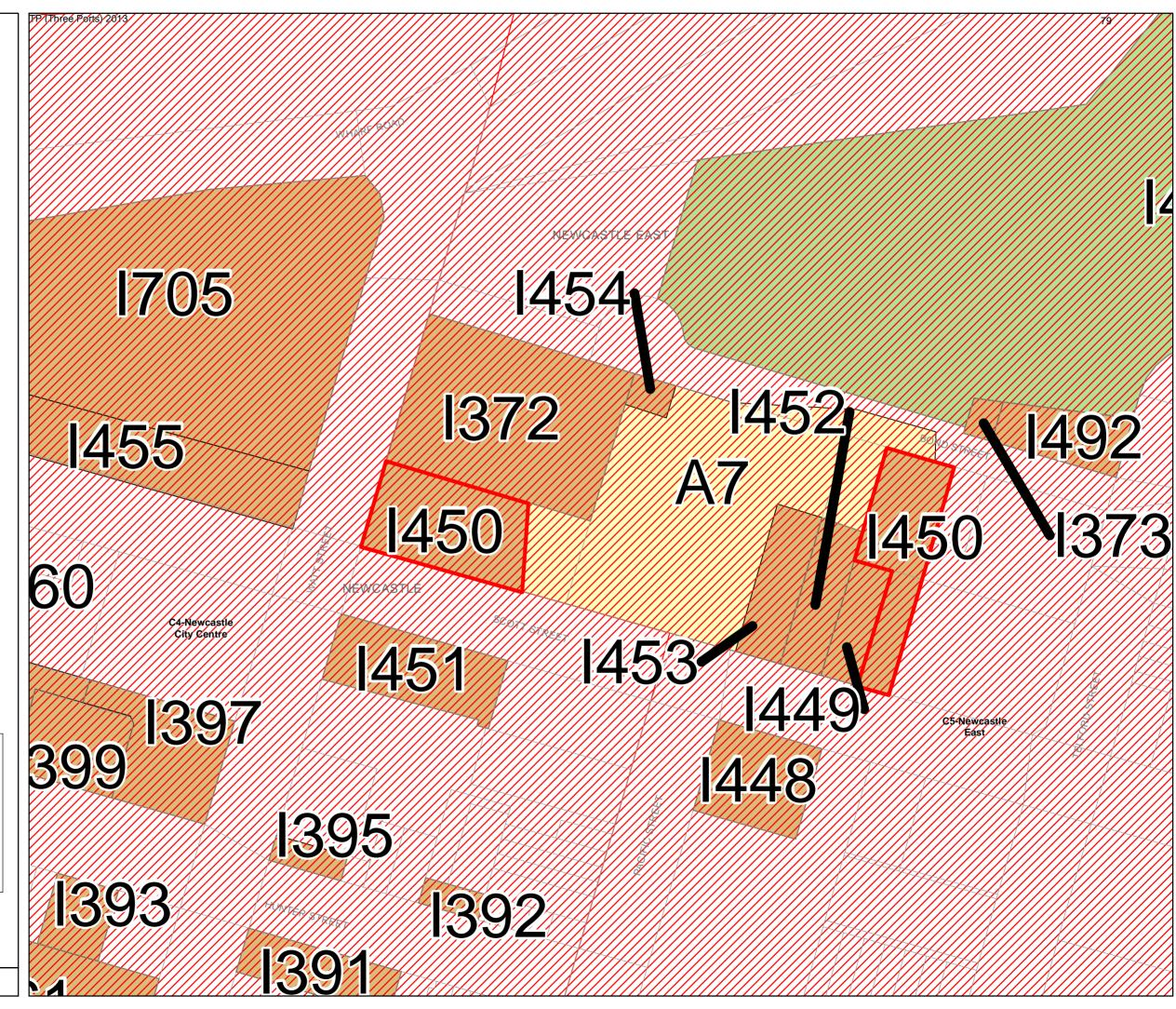








Map Identification Number: ECM 5678207, Date: 14/09/2020



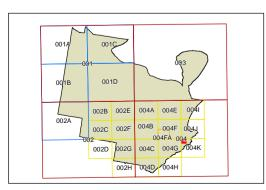


City of Newcastle

Site Map - Items 455 and 705 Planning Proposal 2019/00004

Subject Site

Cadastre Base data 01/08/2007 copyright Land and Property Information (LPI), addendum data 2/09/2020 copyright Newcastle City Council

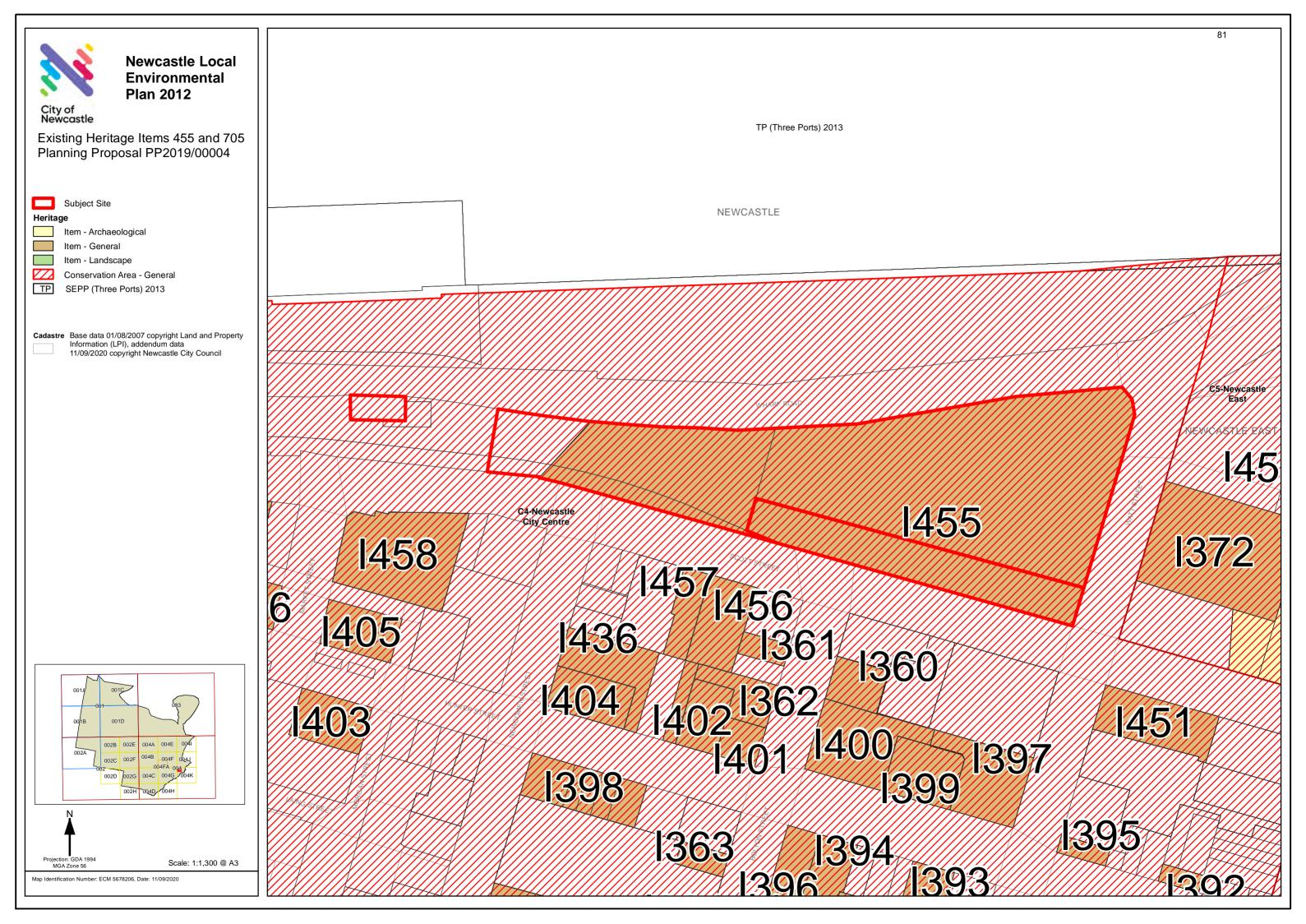


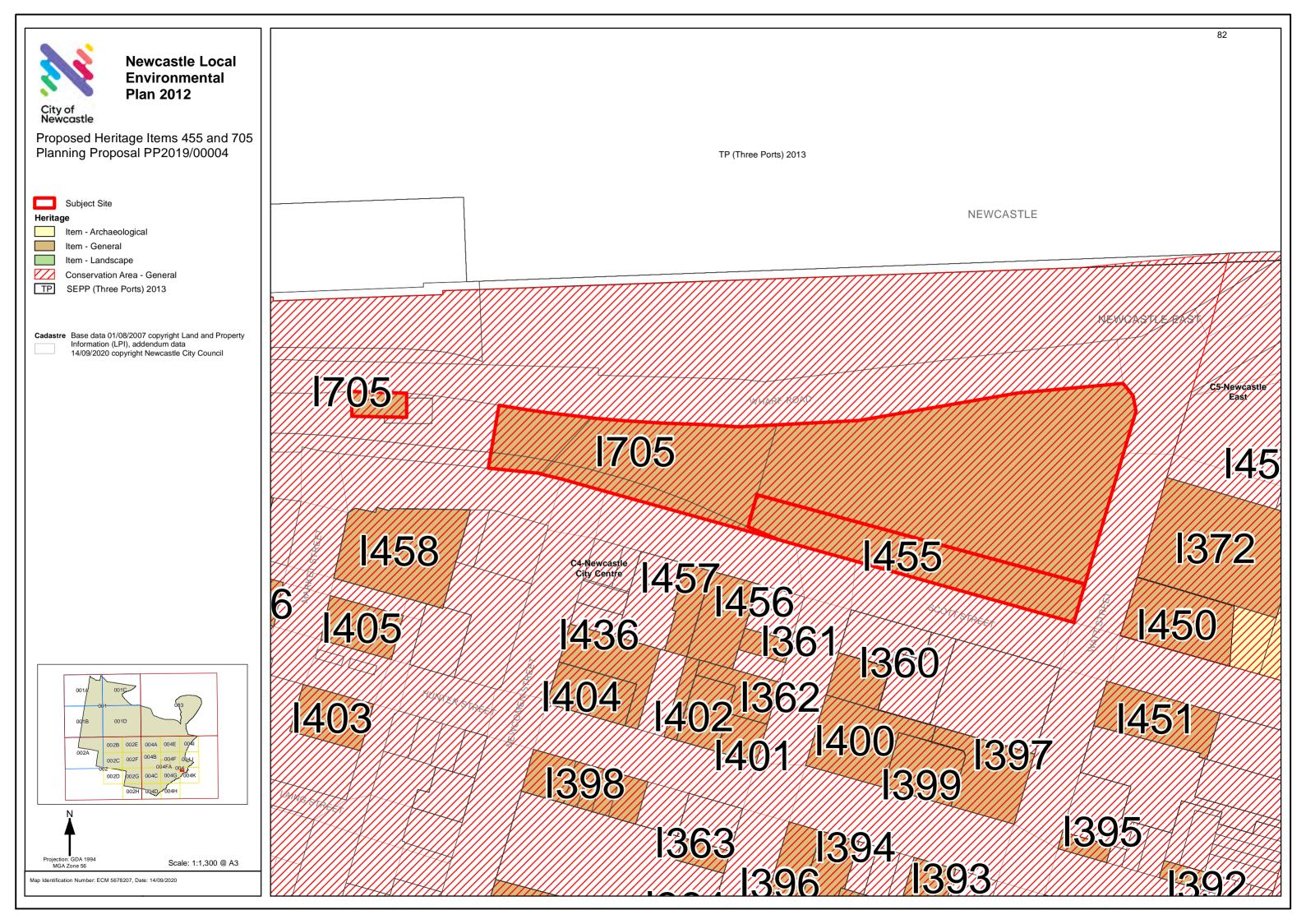


Scale: 1:1,300 @ A3

Map Identification Number: ECM 6139046, Date: 2/09/2020







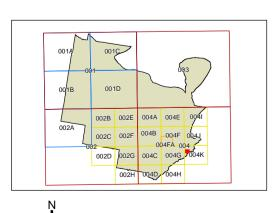


City of Newcastle

Site Map - Items 465 - 472 Planning Proposal 2019/00004

Subject Site

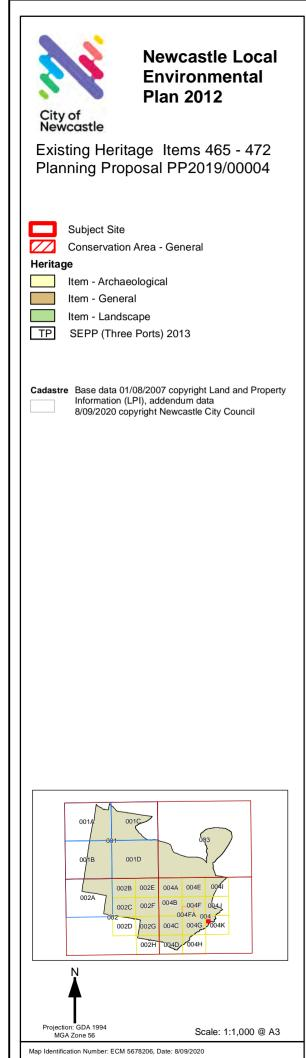
Cadastre Base data 01/08/2007 copyright Land and Property Information (LPI), addendum data 8/09/2020 copyright Newcastle City Council

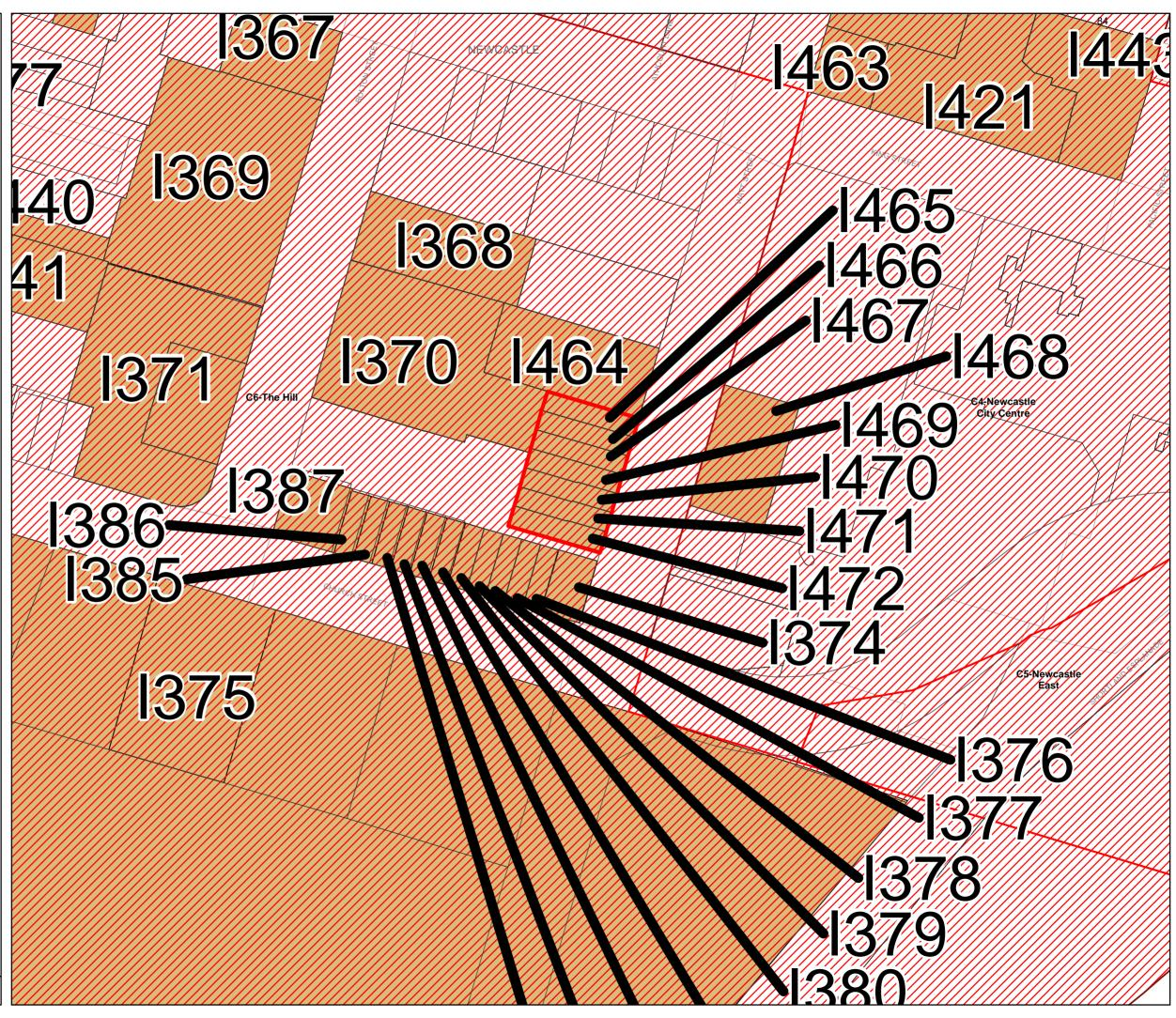


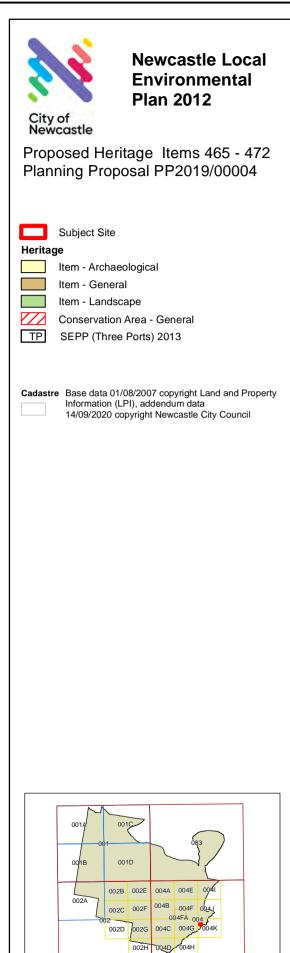
Scale: 1:1,000 @ A3

Map Identification Number: ECM 6139046, Date: 8/09/2020



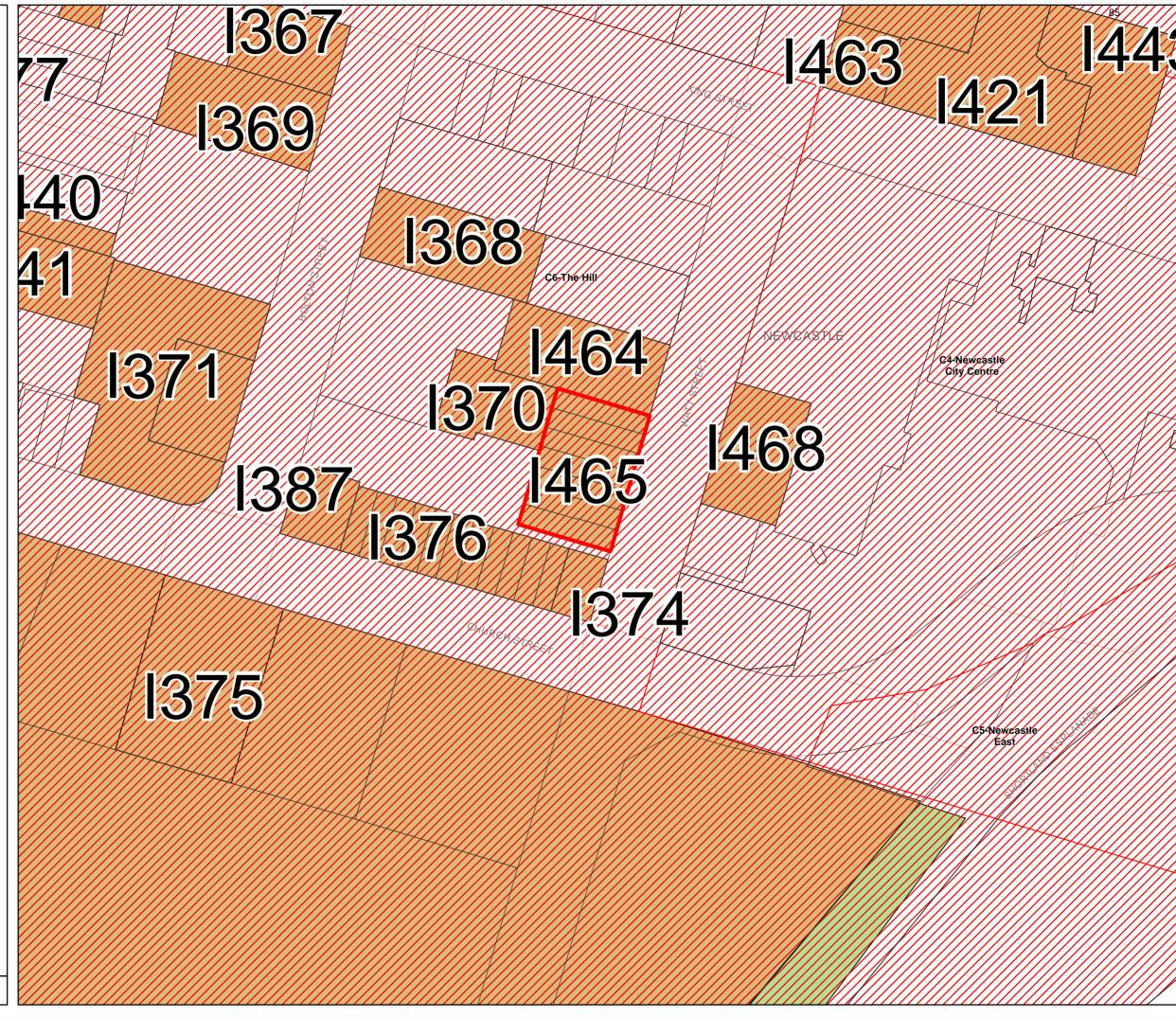






Scale: 1:1,000 @ A3

Map Identification Number: ECM 5678207, Date: 14/09/2020



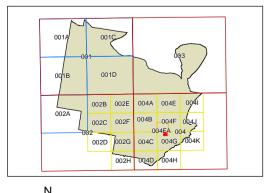


City of Newcastle

Site Map - Item 501 Planning Proposal 2019/00004

Subject Site

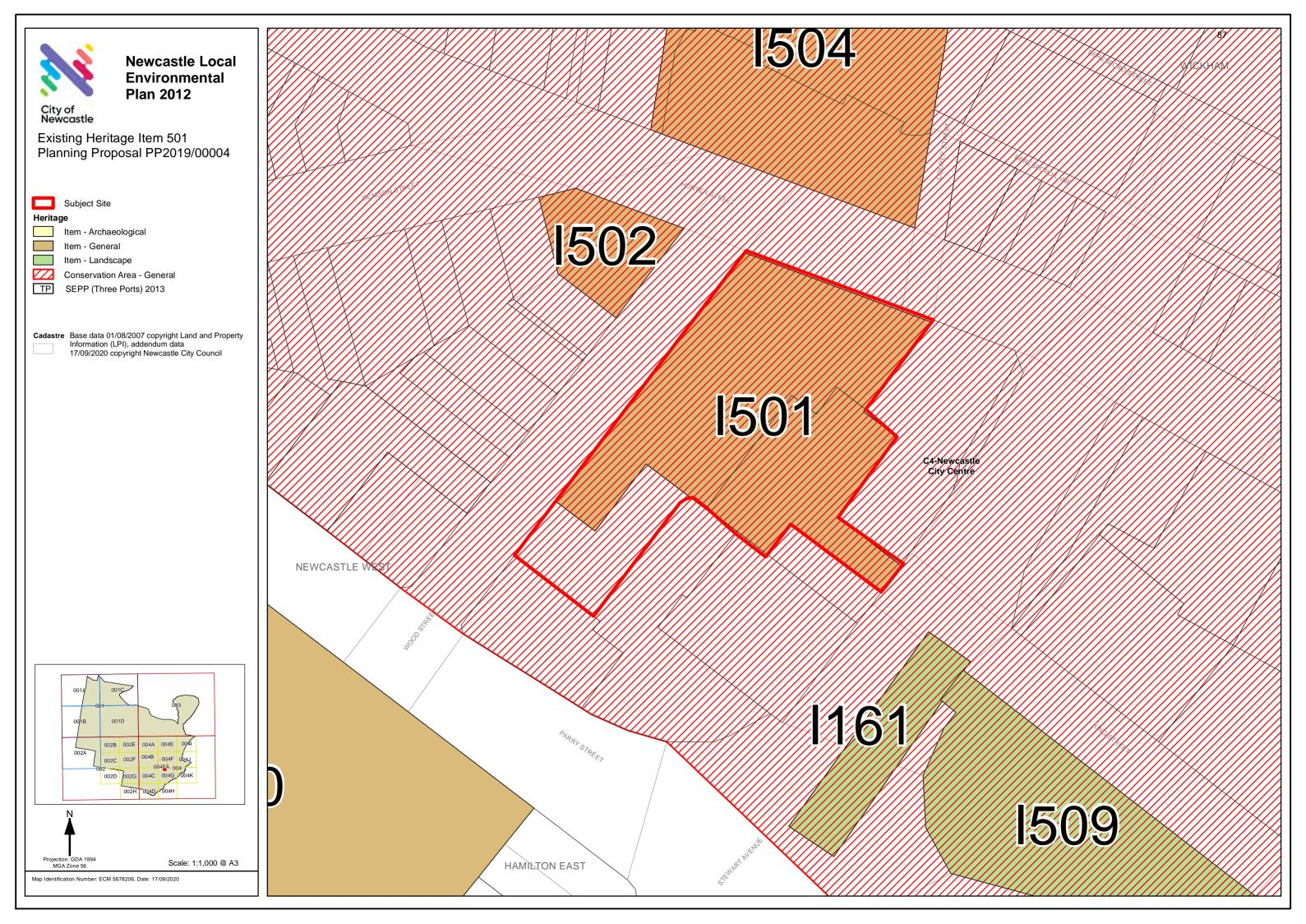
Cadastre Base data 01/08/2007 copyright Land and Property Information (LPI), addendum data 17/09/2020 copyright Newcastle City Council

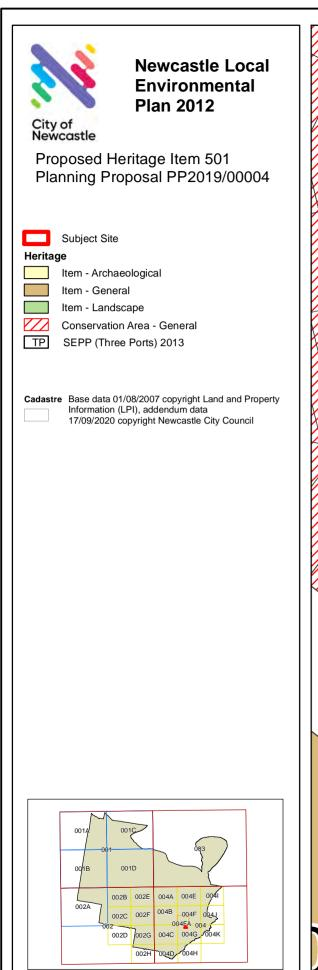


Scale: 1:1,000 @ A3

Map Identification Number: ECM 6139046, Date: 17/09/2020

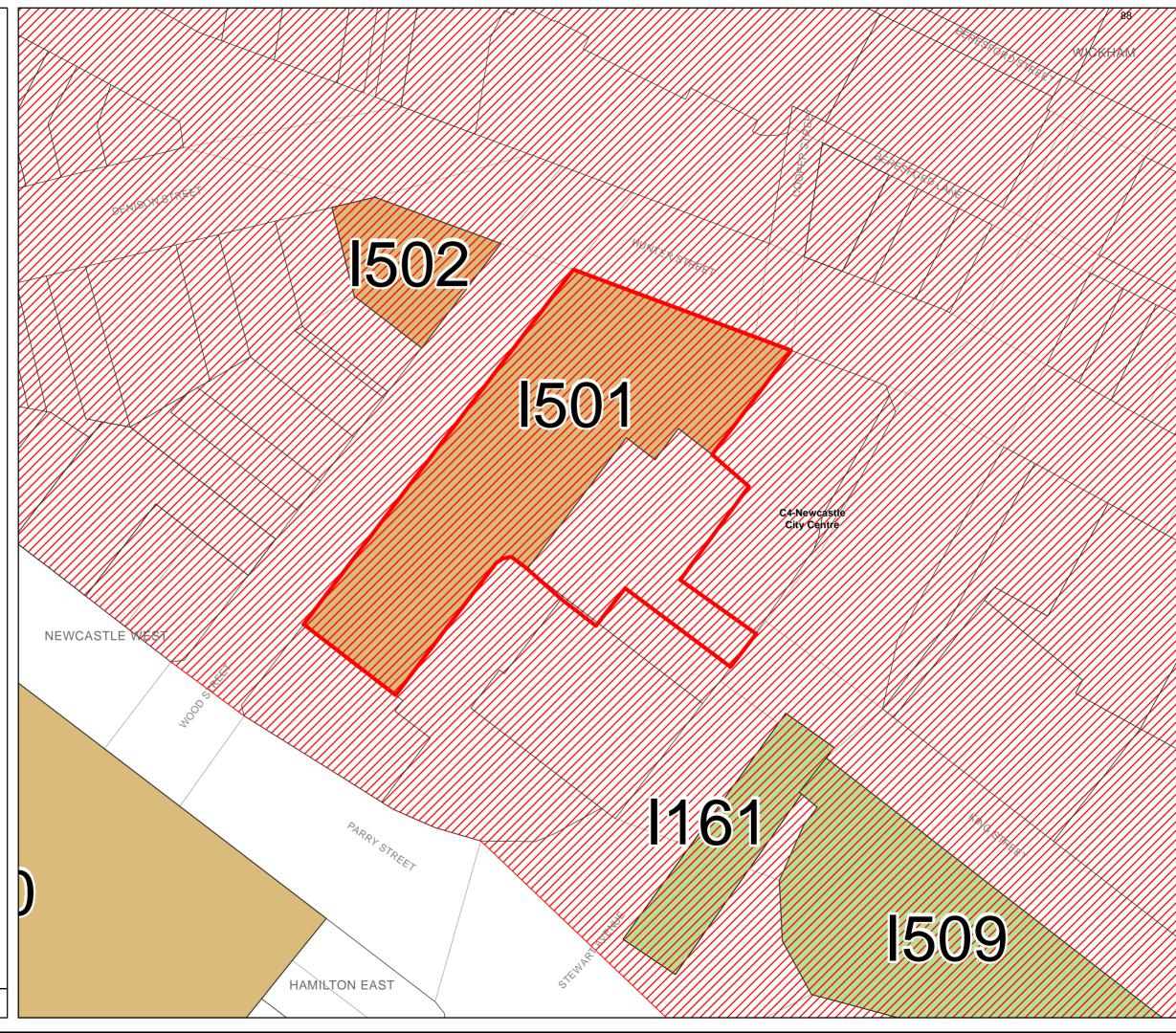






Scale: 1:1,000 @ A3

Map Identification Number: ECM 5678207, Date: 17/09/2020



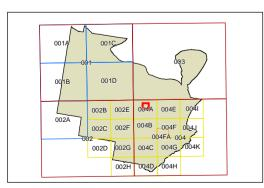


City of Newcastle

Site Map - Item 692 Planning Proposal 2019/00004

Subject Site

Cadastre Base data 01/08/2007 copyright Land and Property Information (LPI), addendum data 14/09/2020 copyright Newcastle City Council

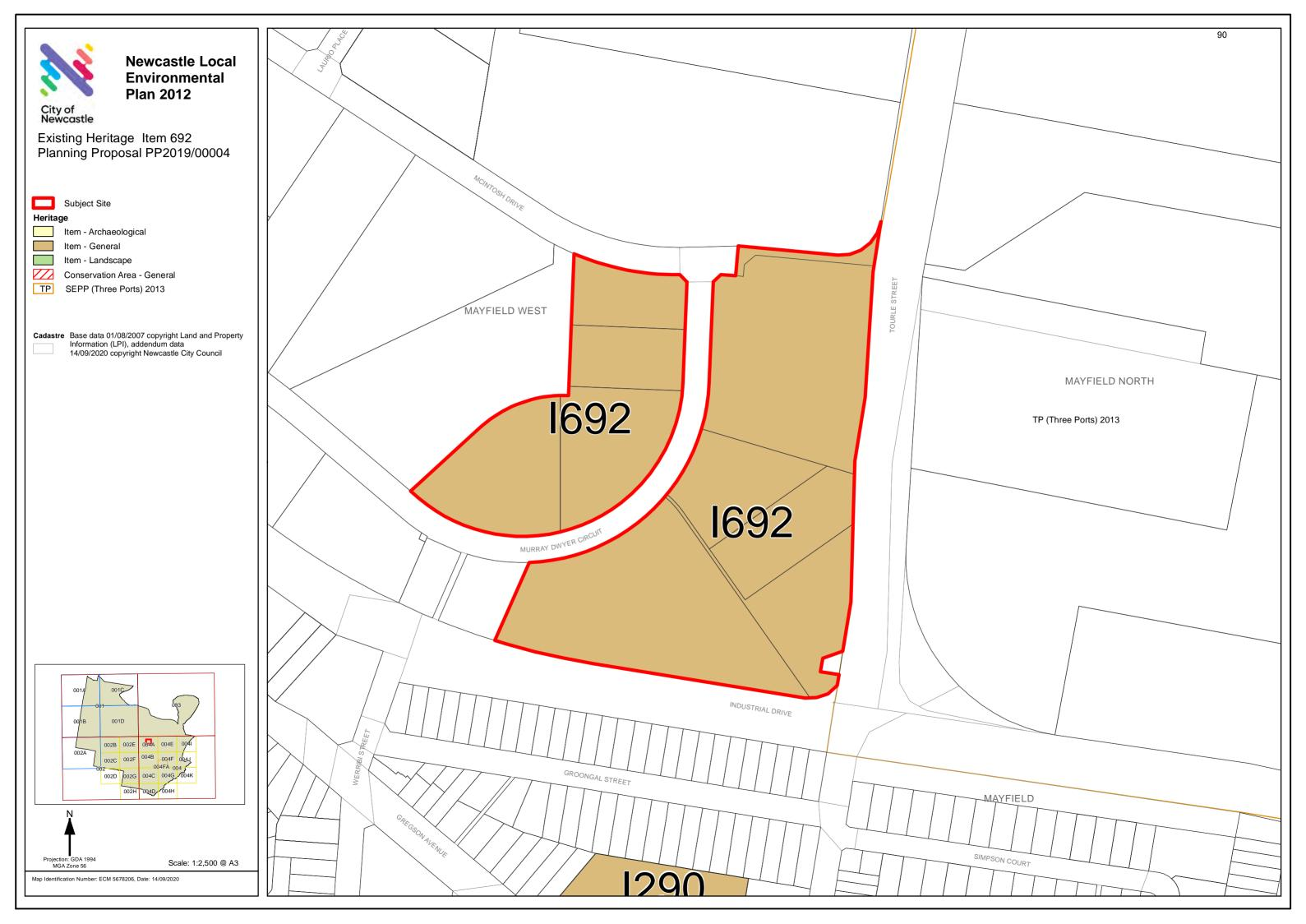


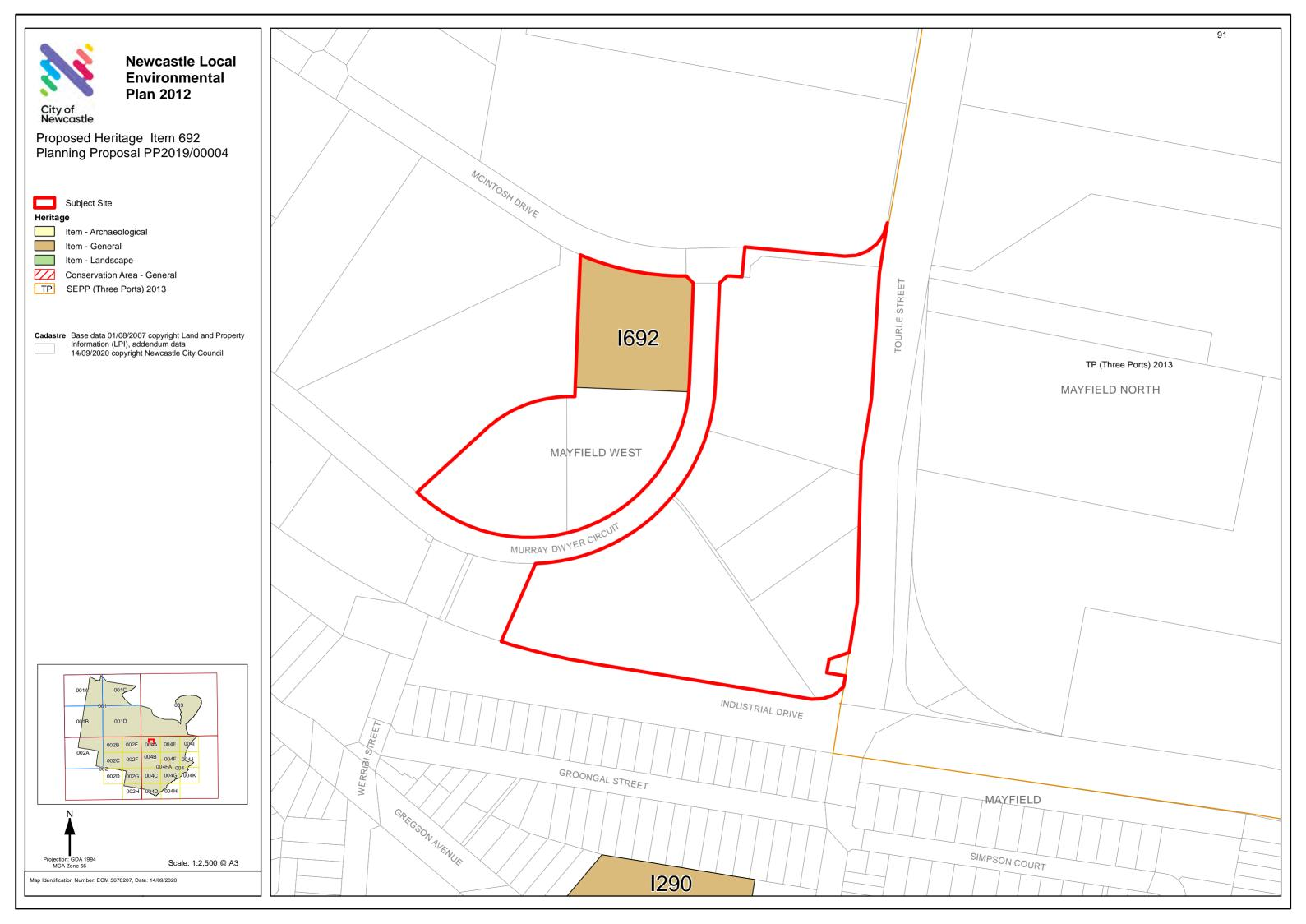


Scale: 1:2,500 @ A3

Map Identification Number: ECM 6139046, Date: 14/09/2020







Appendix C	Additional Items to Part 1 of the Heritage Schedule				

# Additional Items to Part 1 of the Heritage Schedule:

- Map 1: Site Aerial Photo Newcastle Railway Station (additional group)\_110, 110A, 130, 150 and 150A Scott Street and 155 Wharf Road, Newcastle
- Map 2: Existing Heritage Map Newcastle Railway Station (additional group)\_110, 110A, 130, 150 and 150A Scott Street and 155 Wharf Road, Newcastle
- Map 3: Proposed Heritage Map Newcastle Railway Station (additional group)\_110, 110A, 130, 150 and 150A Scott Street and 155 Wharf Road, Newcastle

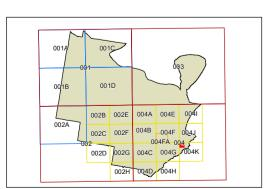


City of Newcastle

Site Map - Items 455 and 705 Planning Proposal 2019/00004

Subject Site

Cadastre Base data 01/08/2007 copyright Land and Property Information (LPI), addendum data 2/09/2020 copyright Newcastle City Council

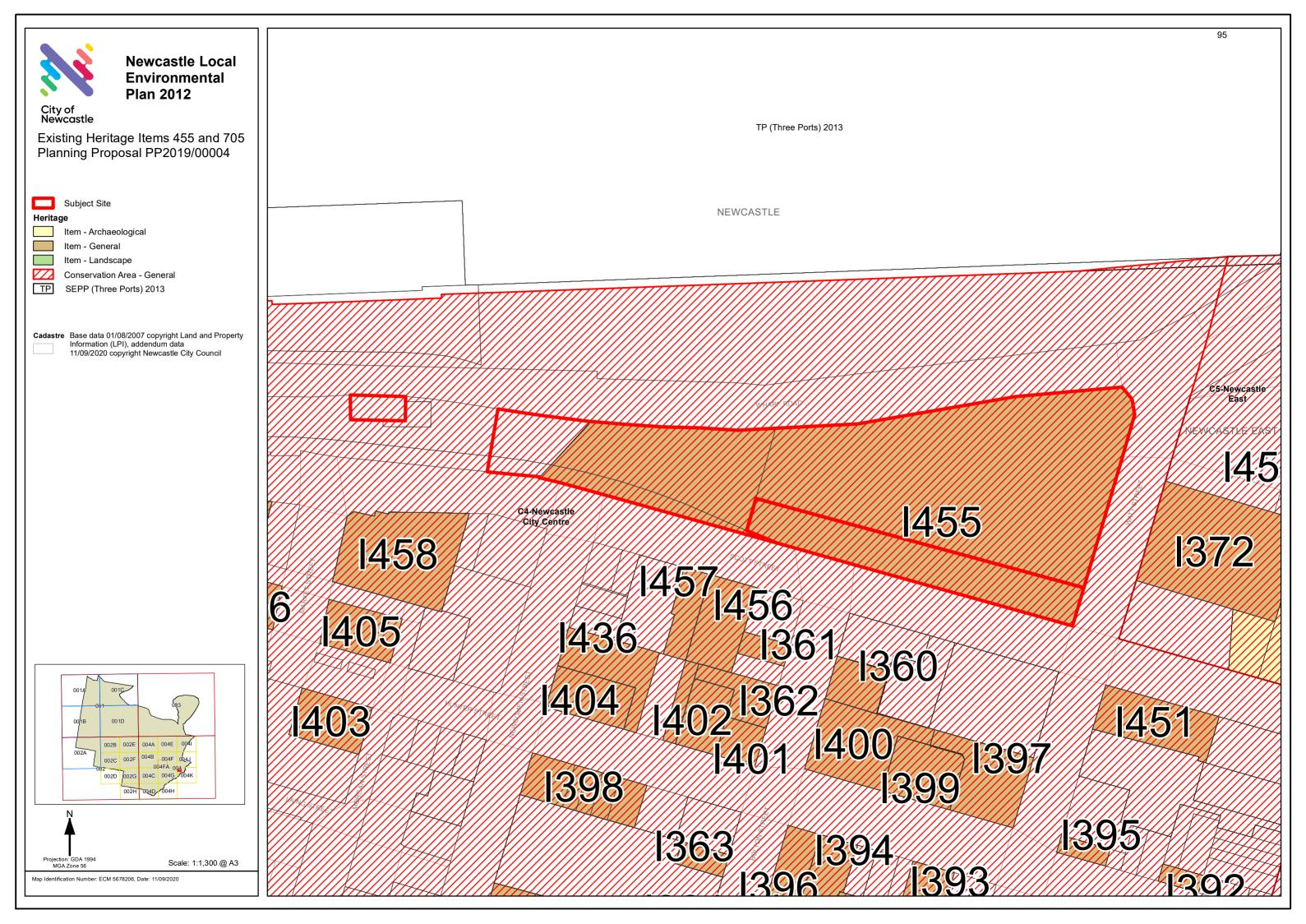


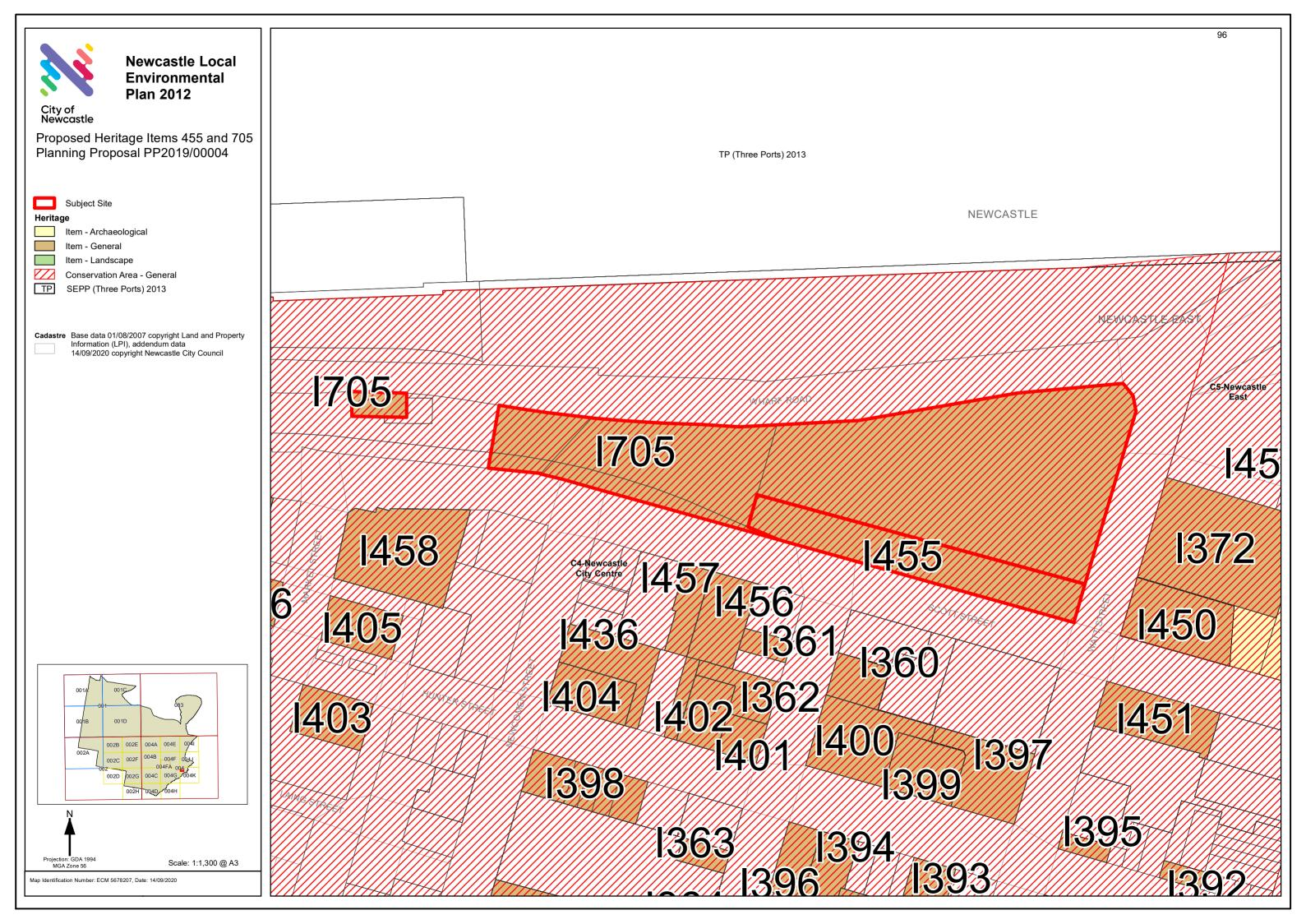


Scale: 1:1,300 @ A3

Map Identification Number: ECM 6139046, Date: 2/09/2020







Appendix D: Table of Heritage items of 'State nominated' significance listed on Schedule 5 of the Newcastle LEP 2012, Heritage NSW, 5 July 2019

# Heritage items of 'State nominated' significance listed on Schedule 5 of the Newcastle LEP 2012 (as of 5 July 2019)

# Part 1 Heritage Items

	Suburb	Item Name	Address	Property description	Significance	Item no.	Comments
1	Cooks Hill	Former signalman's cottage	12 Laman Street	Lot 12, DP 150135	State nominated	188	Not nominated
2	Islington	Former Regent Picture Theatre	80 Maitland Road	Lot 1, DP 88359	State nominated	1201	Refused in Deferred list review – letter sent 28/09/2017
3	Mayfield West	Former migrant camp	609 Maitland Road	Lot 1, DP 369641	State nominated	1291	Not nominated
4	Newcastle	No 1 Lee Wharf Building A	3C Honeysuckle Drive	Lot 6, DP 1137661	State nominated	1389	Not nominated
5	Newcastle	No 2 Lee Wharf Building C	13 Honeysuckle Drive	Lots 31 and 32, DP 1136586	State nominated	1390	Not nominated
6	Newcastle	Former Department of Public Works Office	74 Hunter Street	Lot 3224, DP 729951	State nominated	1397	Open nomination
7	Newcastle	Former police station	90 Hunter Street	Lot 3223, DP 729951	State nominated	1399	Open nomination
8	Newcastle	The Newcastle Club	40 Newcomen Street	Lots 1 and 2, DP 997519	State nominated	1437	Open nomination
9	Newcastle	Claremont (former residence)	40 Newcomen Street	Lot 2, DP 997519	State nominated	1438	Open nomination
10	Newcastle West	Theatre Royale	669 Hunter Street	Lot 111, DP 75158	State nominated	1498	Refused in Deferred list review – letter sent 28/09/2017
11	The Hill	St Ronans (residence)	18 Bingle Street	Lot B, DP 420523	State nominated	1555	Not nominated
12	The Hill	King Edward Park Group (includes public reserve, drinking fountain and rotunda)	3 Ordnance Street	Lot 7004, DP 1077043	State nominated	1580	https://www.environme nt.nsw.gov.au/heritagea pp/ViewHeritageItemDe tails.aspx?ID=5063469





# MINUTES OF MEETING **State Heritage Register Committee**

28 September 2017 Commencing at 9:08 am Office of Environment and Heritage Level 6, 10 Valentine Ave, Parramatta DOC17/334880

#### MEMBERS PRESENT

Ms Louise Cox AO (Chair) Dr Raymond Kelly Ms Lisa Newell Dr Mark Dunn Ms Jennifer Davis (Arrived 10:29am) Ms Colleen Morris

### **APOLOGIES**

Prof Gary Sturgess AM, Committee Member Ms Pauline McKenzie, Executive Director Mr Nigel Routh, Director - Heritage Strategy Mr Tim Smith OAM, Director - Heritage Operations

### **OEH ATTENDEES**

Heritage Division Executive and Staff: Ms Katrina Stankowski, A/ Manager, Listings, Ms Mary Ann Hamilton, STL, Listings (left at 2pm) Dr Senthil Kasiannan, Listings Officer (for item 2.1) Ms Natalie Blake, Listings Officer

#### HERITAGE COUNCIL SECRETARIAT

Mr Nathan Robson

# Agenda Items

The meeting commenced at 9.08 am.

1.0 Welcome, agenda, confirmation of minutes, action report

# 1.1 Apologies, confirmation and timing of agenda

Discussion Apologies were received from Prof Gary Sturgess AM\*, Ms Pauline McKenzie, Mr Nigel Routh and Mr Tim Smith.

Members noted the agenda and objectives for the day.

Noted

The Heritage Council State Heritage Register Committee (SHRC) noted the Chair's welcome, apologies and confirmed the agenda.

\* Due to the absence of Prof Gary Sturges, his nominations under agenda number 2.6 were divided up amongst the remaining members to speak to and appear against their agenda numbers.

### 1.2 Members declarations

Noted The SHRC noted there were no declarations made for this meeting.

#### 2.0 Recommendation to List

2.1 Recommendation to list - Varroville Curtilage Revision, St Andrews Road, Varroville, Campbelltown LGA.

Discussion: Members discussed the matter noting:

- Ms Katrina Stankowski tabled the submission from the Owners of Varroville and from the National Trust, both dated 27 September 2017 regarding the proposed extension of curtilage at Varroville.
- Ms Lisa Newell noted that the National Trust submission favours a larger curtilage than the one recommended for listing.
- Ms Louise Cox: The Committee desires passing the Recommendations in the Paper unchanged to ensure the listing is not delayed any further.
- Ms Lisa Newell: agreed but asked it to be minuted that she was "not voting consistently with the National Trust in the interests of progressing the matter and she noted that the recommended curtilage still encapsulates primary values of state heritage significance."
- Ms Colleen Morris: requested that the same be minuted as her position but notes that there are areas beyond the curtilage boundary, which are of significance to Varroville.
- Ms Newell asked whether the Catholic Monuments Cemeteries Trust (CMCT) were accepting of the listing being recommended with no site-specific exemptions.
- Ms Stankowski outlined that she had discussed the matter with the CMCT's heritage
  consultants and they understood the rationale behind that decision. They expressed that
  they are looking forward to working with the Heritage Council once the Development
  Application (DA) is determined. The DA has not yet been submitted to Campbelltown
  Council.

Resolution 2017-55. The Heritage Council State Heritage Register Committee:

- 1. in accordance with section 33(1)(d) of the Heritage Act 1977 advises the Minister that the item known as "Varroville" and "land surrounding Varroville" and its extended curtilage" at 152, 166-176, 196 St Andrews Road, Varroville, is of state heritage significance, as shown in the plan at Annexure B;
- 2. recommend to the Minister, in accordance with sections 32(1) and (2) of the Heritage Act 1977, that the Minister direct the listing of the item, "Varroville and its extended curtilage" at 152, 166-176, 196 St Andrews Road, Varroville, on the State Heritage Register;
- 3. in accordance with section 33(1)(e) of the Heritage Act 1977, give notice of its decision to persons notified under section 33(1)(a);
- 4. in accordance with section 57(2) of the Heritage Act 1977, note that the Heritage Council Standard Exemptions will apply; and
- 5. the Heritage Division continues to negotiate site specific exemptions for Varroville and its extended curtilage on the Catholic Cemeteries Trust Land and will bring the exemptions back to the Heritage Council at a future meeting.

Moved by Dr Raymond Kelly and seconded by Colleen Morris.

# 3.0 Deferred State Heritage Register Nominations Review

# Discussion:

Members discussed the process for managing the deferred State Heritage Register (SHR) nominations and were advised that the Heritage Division requested that the members go through the nominations and provide each deferred nomination a recommendation of: Notice of Intention (NOI), Draft or Remove.

- The SHRC understands that the definition of DRAFT is: 'recognition of potential State significance of the site/item but that the nomination requires more research/stakeholder consultation.'
- The SHRC understands that the definition of NOI is: 'progressing once paperwork is together.'
- The SHRC understands that the definition of REMOVE is: 'the nomination will not be progressed and a letter will to be sent to the nominator advising them of this outcome.

- The Heritage Division advised that on average they are receiving up to five (5) new nominations a month (all being managed by the Regional Offices) and up to three (3) Interim Heritage Orders (IHOs).
- Members discussed the 133 deferred nominations throughout the day. The outcomes were that:
  - Nineteen (14.18%) nominations were assessed with a determination of NOI.
  - Sixty one (45.53%) nominations were assessed with a determination of Draft.
  - Four draft nominations relating to different freedom ride sites were determined to be managed as a single 'serial' nomination (included in the total of 61 above).
  - It was recommended to combine the draft Seidler nomination at Wahroonga (Marcus Seidler House) with the Julian Rose House so they were listed together (along with Rose Seidler House which is already on the SHR\_ as a Seidler 'Complex'). It is noted that the Julian Rose house is not the subject of a nomination to the SHR at this time.
  - Fifty three (39.55%) nominations were assessed with a determination of Removal. Removals were primarily broken into three (3) categories:
    - 1. Removed due to a lack of significance/relevance.
    - 2. Removed due to lack of information supplied in the nomination (resulting in the inability to adequately assess the determination).
    - 3. Removed due to significant change in circumstances post submission of the nomination.
  - One (0.74%) nomination 'Item 112 Petitt & Sevitt Exhibition Centre No 2, St Ives' is being sent to the Australian Institute of Architects (AIA) to revise the nomination at the behest of the SHRC Chair.
  - The SHRC requested the Heritage Division listings priorities and workplans be amended and presented to the SHR committee as part of a brief report plan at regular 3 month updates over the next 18 months.
  - It was noted by the SHRC that there were errors in the numbering for some of the nominations in Attachment A of the papers on the day (those given to Mark Dunn). These errors were fixed and do not appear in Attachment A of these minutes.
- It is noted that while each member of the SHRC was responsible for presenting and talking to the deferred nominations listed under their names for agenda items 3.1-3.7, the decision on the progression of each nomination was made by the SHRC after a group discussion involving all the committee members present on the day.
- The list of deferred nominations and the actions recorded against them can be found at Attachment A
- The decisions listed against items 3.1-3.7 were: Moved by Mrs Louise Cox and seconded by Lisa Newell.
- The Committee noted that this process has highlighted four (4) things for future action:
  - Items relating to Seidler These should be prioritised taking into account the proposed nominations outlined in the Seidler Study which will be finalised by mid-October 2017.
  - NPWS How to work with NPWS to progress the nominations for listing of National Parks.
  - Newcastle A wider consideration of nominations within Newcastle CBD and the immediate area so that they are managed as a whole, allowing an understanding of the wider state significance of the area, rather than being piecemeal listings.

- Landscapes etc Noting the number of landscapes nominated for listing, the SHRC requested that the Heritage Division Policy Section work on an SHR Framework/Policy for the management and assessment of nominations for Character Areas/cultural & natural landscapes/heritage towns/villages/Precincts.
- The Heritage Division also discussed the need for a paper to go to the November 2017
  Heritage Council meeting describing how the Council would start to consider choosing
  'topics' for the next three-year listings programme and how some of the deferred 'draft'
  nominations maybe inserted into those topics and if so, they would be prioritised for
  listing under those topics.
- The Committee requested that the process for how to choose these topics be the subject of an informal discussion at the 4 October 2017 SHRC meeting. The discussion could then feed into the paper going to the Heritage Council in November.
- The Heritage Division noted that at the SHRC 4 October meeting the updated 'active' list of SHR nominations which will include all the NOI and Draft nominations from the deferred list, as well as the draft letter to be sent to nominators for all the items marked as Removed will be tabled for their approval.

### 3.1 Deferred Nominations Pack – Ms Louise Cox

Resolution 2017-56 The Heritage Council State Heritage Register Committee:

#### Notice of Intention

- 1. advises the Heritage Division to pursue further consultation with the owners to develop site specific exemptions prior to the NOI for the following items:
  - a. Item 54 Gundagai Gaol (Former), Gundagai
  - b. Item 57 Werrington House (including dwellings, drive and garden), Werrington
  - c. Item 72 University of Technology (UTS) Ku-ring-gai Campus, Lindfield
  - d. Item 79 Centrepoint Tower, Sydney
  - e. Item 78 Toll Cottage (Former Rose Cottage), Newcastle
  - f. Item 128 Gloucester House, Royal Prince Alfred Hospital, Camperdown

### Draft:

- 2. advises the Heritage Division that the following items may be of state heritage significance and to progress the nominations as a draft as they require more research/stakeholder consultation:
  - a. Item 11 Minnamurra House, Jamberoo
  - b. Item 15 Coombing Park Homestead, Blayney
  - c. Item 49 Lunatic Hill Open Cut Mine, Lightning Ridge
  - d. Item 58 St. Michael's Roman Catholic Cathedral, Wagga Wagga
  - e. Item 62 Steam Locomotive No. 1 and tender and passenger carriages, Powerhouse Museum
  - f. Item 63 St. John the Evangelist Anglican Church, Wagga Wagga
  - g. Item 69 Newcastle Mines Rescue Station Complex, Argenton

- h. Item 73 Sydney Harbour National Park, Sydney.
- i. Item 74 Royal North Shore Hospital Site, St. Leonards
- j. Item 92 Toganmain Woolshed Complex, Carrathool
- k. Item 113 St. Paul's Anglican Church Group, Cobbitty
- I. Item 127 Victoria Pass Roadway/Causeway, Mt Victoria

#### Remove:

- 3. advises the Heritage Division that the following items should be removed from the deferred nominations list and the nominators notified of this decision:
  - a. Item 6 St. Marys Roman Catholic Church, Lockhart
  - b. Item 51 The Captain's House, Bourke
  - c. Item 64 Bibury, Burradoo
  - d. Item 66 John Foord Bridge over Murray River, Corowa
  - e. Item 67 1908 Krauss Steam Locomotive Jack, Toronto
  - f. Item 68 St. Lawrence O'Toole Roman Catholic Church, Cobar
  - g. Item 70 Curzon Hall, Marsfield
  - h. Item 75 Gruzman House, Darling Point
  - i. Item 120 St. George's Anglican Church, Parkes

### 3.2 Deferred Nominations Pack – Dr Mark Dunn

Resolution 2017-57 The Heritage Council State Heritage Register Committee:

#### Notice of Intention

- 1. advises the Heritage Division to pursue further consultation with the owners to develop site specific exemptions prior to the NOI for the following items:
  - a. Item 20 Royal Prince Alfred Hospital Precinct, Camperdown
  - b. Item 95 Powerhouse Museum Group, Ultimo
  - c. Item 99 St. Philip's Anglican Church and JW Walker Pipe Organ, Sydney

### Draft:

- 2. advises the Heritage Division that the following items may be of state heritage significance and to progress the nominations as a draft as they require more research/stakeholder consultation:
  - a. Item 34 Ku-Ring-Gai Chase National Park & Island Reserves (Lion, Long & Spectacle), Bobbin Head
  - b. Item 48 Hillview, Bindogundra
  - c. Item 71 Careel House, Whale Beach

- d. Item 82 Meadowvale, Campbelltown
- e. Item 84 Grosvenor Place, Sydney
- f. Item 88 Boatmen's Terrace, Newcastle
- g. Item 89 Wilcannia Post Office & Post Master's Residence, Wilcannia
- h. Item 90 Police Station, Former, Newcastle
- i. Item 93 Sydney Olympic Park Authority Abattoir Administration Precinct, Homebush Bay
- j. Item 97 Marcus Seidler House, Wahroonga (with other Wahroonga Seidler properties)
- k. Item 126 and 77- Court House, Armidale
- l. Item 132 Evatt House (Rickard House I), Warrawee

#### Remove:

- 3. advises the Heritage Division that the following items should be removed from the deferred nominations list and the nominators notified of this decision:
  - a. Item 47 Erowal Farm Archaeological Site, Worrowing Heights
  - b. Item 80 Ocean View Estate Conservation Area, Bexley
  - c. Item 87 Yamba Surf Life Saving Club, Yamba
  - d. Item 83- Mallee Cliffs National Park, Mallee
  - e. Item 94 Mirrabooka, Castle Hill
  - f. Item 96 Royal Randwick Racecourse, Randwick
  - g. Item 65 Millthorpe Village and its Setting, Milthorpe
  - h. Item 100 Glenfield Park School, Macquarie Fields
  - i. Item 101 Hurlstone Agricultural High School, Glenfield
  - j. Item 98 Holsworthy, Holsworthy
  - k. Item 81 Kenmore School Master's residence and Kenmore School House, Goulburn

# 3.3 Deferred Nominations Pack – Dr Ray Kelly

Resolution 2017-58 The Heritage Council State Heritage Register Committee:

#### Notice of Intention

- 1. advises the Heritage Division to pursue further consultation with the owners to develop site specific exemptions prior to the NOI for the following items:
  - a. Item 36 Angledool Hall, Angledool
  - b. Item 44 Springfield estate group, Goulburn

# Draft:

2. advises the Heritage Division that the following items may be of state heritage significance and to progress the nominations as a draft as they require more research/stakeholder consultation:

- a. Item 12 Astor Apartment Building, Sydney
- b. Item 29 Kameruka Estate, Kameruka
- c. Item 30 Capita Centre, Sydney
- d. Item 31 Cullunghutti (Coolangatta Mountain), Coolangatta
- e. Item 32 Throsby's Track, Bulli
- f. Item 33 NSW Freedom Rides: Bowraville, Bowraville
- g. Item 33 NSW Freedom Rides: Kempsey -- McElhone Memorial Swimming Pool, Kempsey
- h. Item 33 NSW Freedom Rides: Moree Baths and Pools, Moree
- i. Item 33 NSW Freedom Rides: Walgett Theatre, Walgett (Noting that all four freedom ride sites will be managed as a single 'serial' listing).
- j. Item 35 Daceyville Garden Suburb Urban Conservation Area, Daceyville
- k. Item 37 Taronga Zoo, Mosman
- I. Item 39 Central Tilba & Tilba Conservation Area, Tilba
- m. Item 42 Cobb and Co Coach, Bathurst
- n. Item 53 All Saints Anglican Church Group, Petersham
- o. Item 55 Rouse Hill Estate (Cultural Landscape), Rouse Hill
- p. Item 125 Breelong Massacre Site, Breelong

### Remove:

- 3. advises the Heritage Division that the following items should be removed from the deferred nominations list and the nominators notified of this decision:
  - a. Item 28 Wanna Wanna homestead, garden and outbuildings group, Carwoola
  - b. Item 38 Aberdeen Inn, Aberdeen
  - c. Item 40 Royal Coats of Arms, and Letter Patent Parliament House, Sydney
  - d. Item 41 Yass Gas Works Site, Yass
  - e. Item 43 Fennell Bay Fossil Forest Lake Macquarie
  - f. Item 56 Morella, Clifton Gardens
  - g. Item 122 St. John the Baptist Anglican Church, Mudgee

# 3.4 Deferred Nominations Pack – Ms Colleen Morris

Resolution 2017-59 The Heritage Council State Heritage Register Committee:

# Notice of Intention

- 1. advises the Heritage Division to pursue further consultation with the owners to develop site specific exemptions prior to the NOI for the following items:
  - a. Item 46 Mount Kembla Mine Disaster Sites, Kembla Heights (Lower Priority)
  - b. Item 57 Regentville site, Glenmore Park
  - c. Item 116 St. Patricks Catholic Church & William Davis Cottage footings, The Rocks

### Draft:

- 2. advises the Heritage Division that the following items may be of state heritage significance and to progress the nominations as a draft as they require more research/stakeholder consultation:
  - a. Item 25 PWD Building, Newcastle
  - b. Item 60 The Armidale School (main building and chapel), Armidale
  - c. Item 77 and 126 Armidale Courthouse, Armidale
  - d. Item 102 Telephone Exchange, Port Kembla
  - e. Item 108 Steam Locomotive 3830 and tender, No location supplied
  - f. Item 111 Burnside Homes Group, North Parramatta
  - g. Item 115 Horizon Apartments, Darlinghurst
  - h. Item 127 Trundle Hotel, Trundle

### Remove:

- 3. advises the Heritage Division that the following items should be removed from the deferred nominations list and the nominators notified of this decision:
  - a. Item 9 St. Paul's Anglican Church Group, Maitland
  - b. Item 50 Theatre Royal (Former), Newcastle
  - c. Item 103 Loong Yee Tong Building, Haymarket
  - d. Item 104 Kwong War Chong Building, Haymarket
  - e. Item 105 Fibro house, Bexley
  - f. Item 106 British Flats, Broken Hill
  - g. Item 107 Nelson Head Lighthouse Group, Little Beach
  - h. Item 110 John Oxley, Rozelle
  - i. Item 114 White City, Paddington
  - j. Item 117 Westbridge Migrant Hostel, Villawood
  - k. Item 118 Wickham School, Wickham
  - l. Item 119 Alumy Creek Reserve, Grafton
  - m. Pettit & Sevitt Exhibition Centre No 2 Chair has requested that this nomination be sent for redrafting to the RAIA, to be resubmitted at a later time.

### 3.5 Deferred Nominations Pack – Ms Lisa Newell

Resolution 2017-60 The Heritage Council State Heritage Register Committee:

#### Notice of Intention

- 1. advises the Heritage Division to pursue further consultation with the owners to develop site specific exemptions prior to the NOI for the following items:
  - a. Item 21 Prince of Wales Hospital Asylum Buildings, Randwick
  - b. Item 26 Art Gallery of NSW, Sydney
  - c. Item 86 Hampden Bridge, Kangaroo Valley
  - d. Item 123 Transport House, Macquarie Street, Sydney

#### Draft:

- 2. advises the Heritage Division that the following items may be of state heritage significance and to progress the nominations as a draft as they require more research/stakeholder consultation:
  - a. Item 10 Nymboida Hydro-electric Power Station and Weir, Nymboida
  - b. Item 14 The Old Australian Agricultural Company Road, Tahlee to Karuah
  - c. Item 17 Lewers Bequest & Penrith Regional Art Gallery, Emu Plains
  - d. Item 18 Betty Maloney Bush Garden, French's Forest
  - e. Item 22 Tocumwal Aircraft Hangars, Tocumwal
  - f. Item 24 Trevenna, Armidale
  - g. Item 91 Glen Lorne **Potential Archaeological Site & Plantings**, Campbelltown
  - h. Item 133 Bathurst City Uniting Church Group, Bathurst

### Remove:

- 3. advises the Heritage Division that the following items should be removed from the deferred nominations list and the nominators notified of this decision:
  - a. Item 1 First Church of Christ Scientist, Darlinghurst
  - b. Item 13 Chinese cemetery and joss house site, Mongarlowe
  - c. Item 16 Oakey Park Colliery, Lithgow
  - d. Item 19 Old Windsor Road, Parklea
  - e. Item 27 Alunite Mine (Loading Platform), Bulahdelah
  - f. Item 109 Police station residence, lock-up & stables, Emmaville
  - g. Item 130 Bob's Creek Chinese mining sites, Mongarlowe
  - h. Item 131 Regent Picture Theatre (Former), Islington

# 3.7 Deferred Nominations Pack – Ms Jenny Davis

Resolution 2017-61 The Heritage Council State Heritage Register Committee:

#### Notice of Intention

- 1. advises the Heritage Division to pursue further consultation with the owner to develop site specific exemptions prior to the NOI for the following items
  - a. Item 4 Simpson-Lee House II Mount Wilson, Mount Wilson

#### Draft:

- 2. advises the Heritage Division that the following item may be of state heritage significance and to progress the nominations as a draft as they require more research/stakeholder consultation:
  - a. Item 5 Seidler Offices and Apartments, Milsons Point
  - b. Item 7 Berrima Village, Berrima
  - c. Item 23 St. Peter's Anglican Church Group, Richmond
  - d. Item 45 Heathcote National Park, Helensburgh.
  - e. Item 52 The Newcastle Club and Claremont, Newcastle

#### Remove:

- 1. advises the Heritage Division that the following items should be removed from the deferred nominations list and the nominators notified of this decision:
  - a. Item 2 Sydney Grammar School, College Street, Sydney
     Archaeological Site, Sydney it is noted that this nomination is
     misnamed the information contained in the record is for Barham Villa,
     which is not recommended to go to draft.
  - b. Item 3 Temple Emanuel and associated buildings, Woollahra (Chair requested RAIA do future nomination for Chevra Kadisha building rather than Temple Emanuel).
  - c. Item 8 St John's Junior School, Armidale
  - d. Item 61 Birubi Point Cemetery, Anna Bay
  - e. Item 76 St. Thomas' Anglican Church and cemetery, Upper Portland Head
  - f. Item 121 Special Area 1 Roseville, Roseville

4.0	Deferred State Heritage Register Nomination Notice of Intention Priority Order
4.1	Ranking of deferred nominations with Notice of Intention action in order of priority
Discussion	The members discussed the 19 deferred nominations that were attributed the action of Notice of Intention in the above agenda items and determined their priority ranking on the list of deferred State Heritage Register nominations (see Annexure A).
Resolution	<ul> <li>2017-62 The Heritage Council State Heritage Register Committee:</li> <li>1. Requests the Heritage Division proceed to Notice of Intention to list the deferred nominations provided in Annexure A, in the order in which they are ranked.</li> </ul>

Moved by Louise Cox and seconded by Lisa Newell

#### CLOSE OF MEETING – 2.53 pm

I confirm that these minutes are an accurate reflection of the Heritage Council State Heritage Register Committee discussion and outcomes.

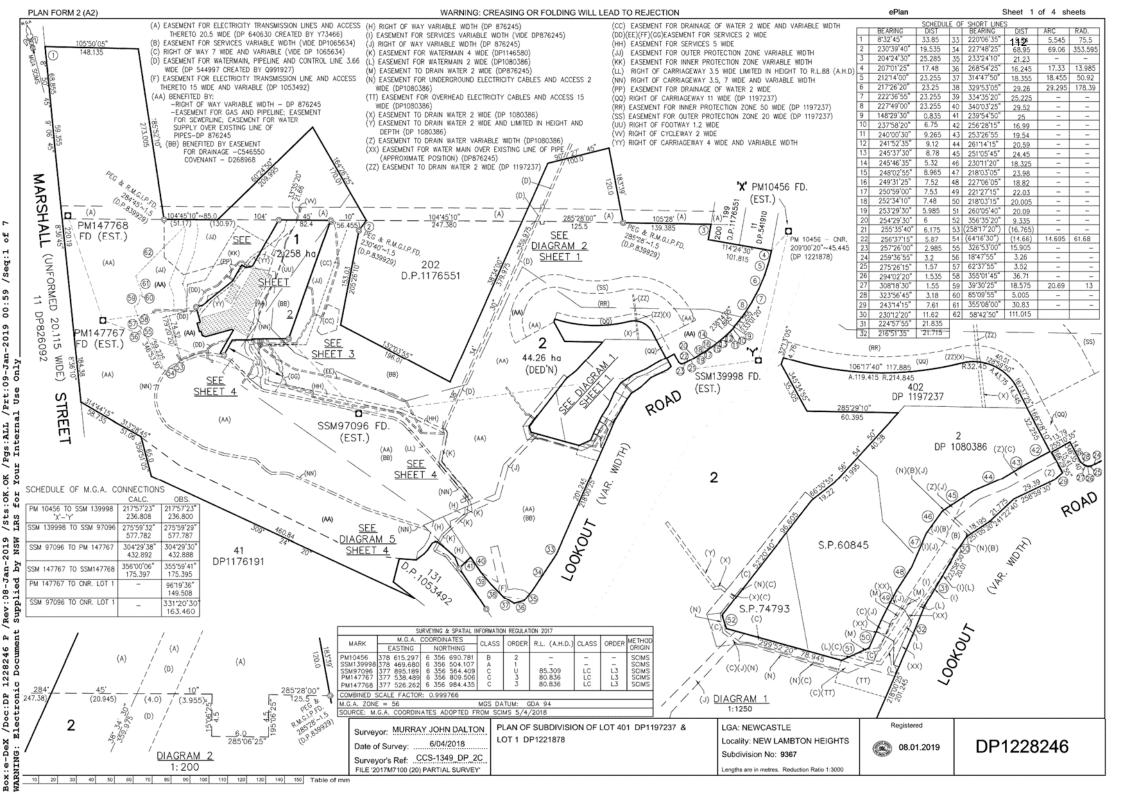


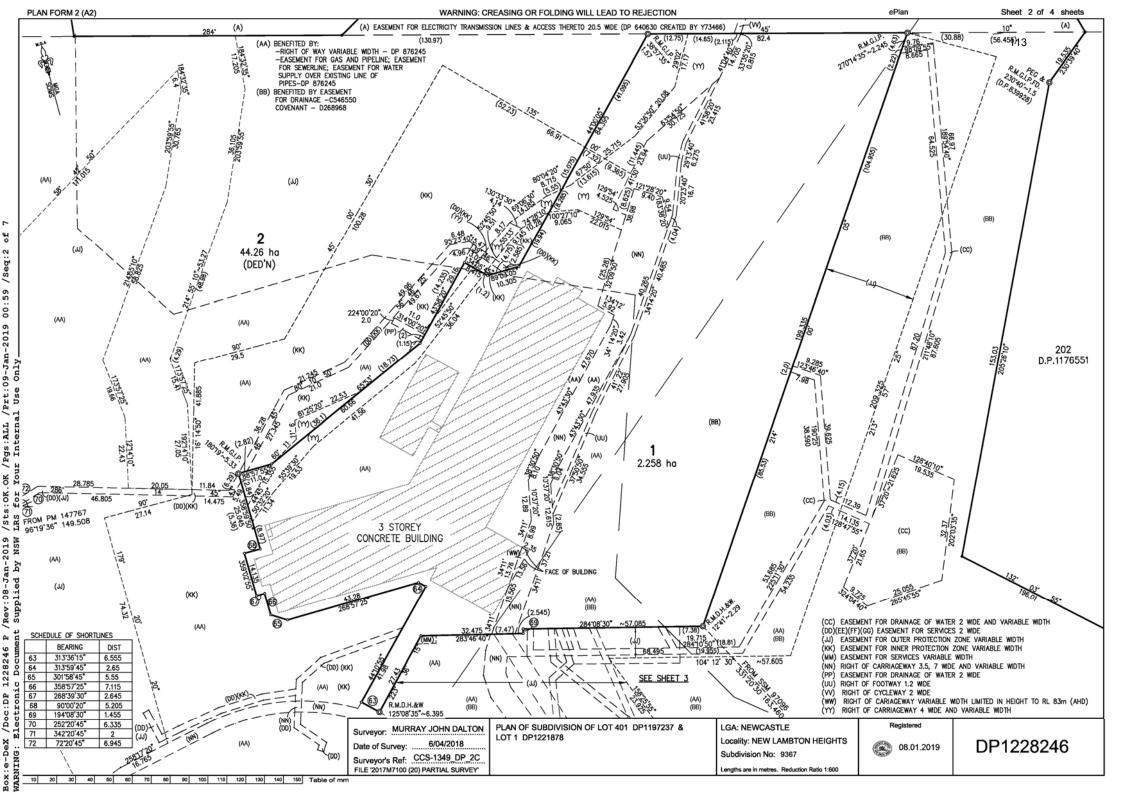
Ms Louise Cox AO

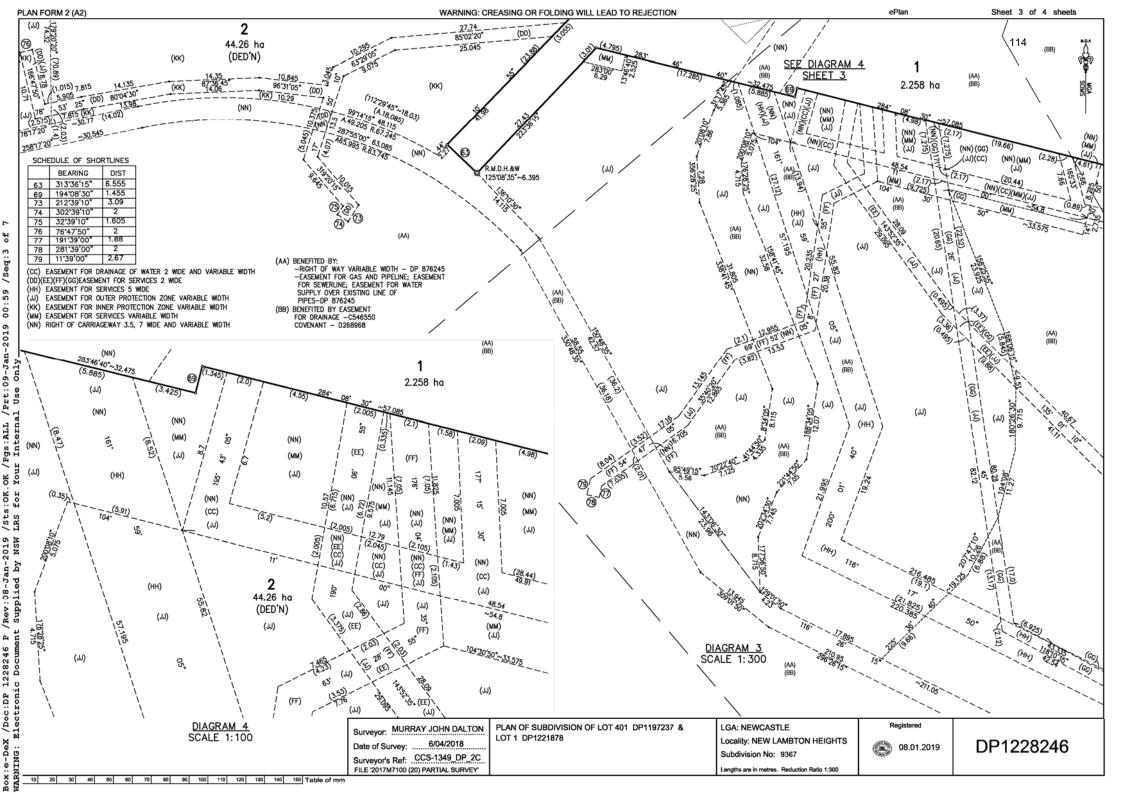
Chair, Heritage Council State Heritage Register Committee

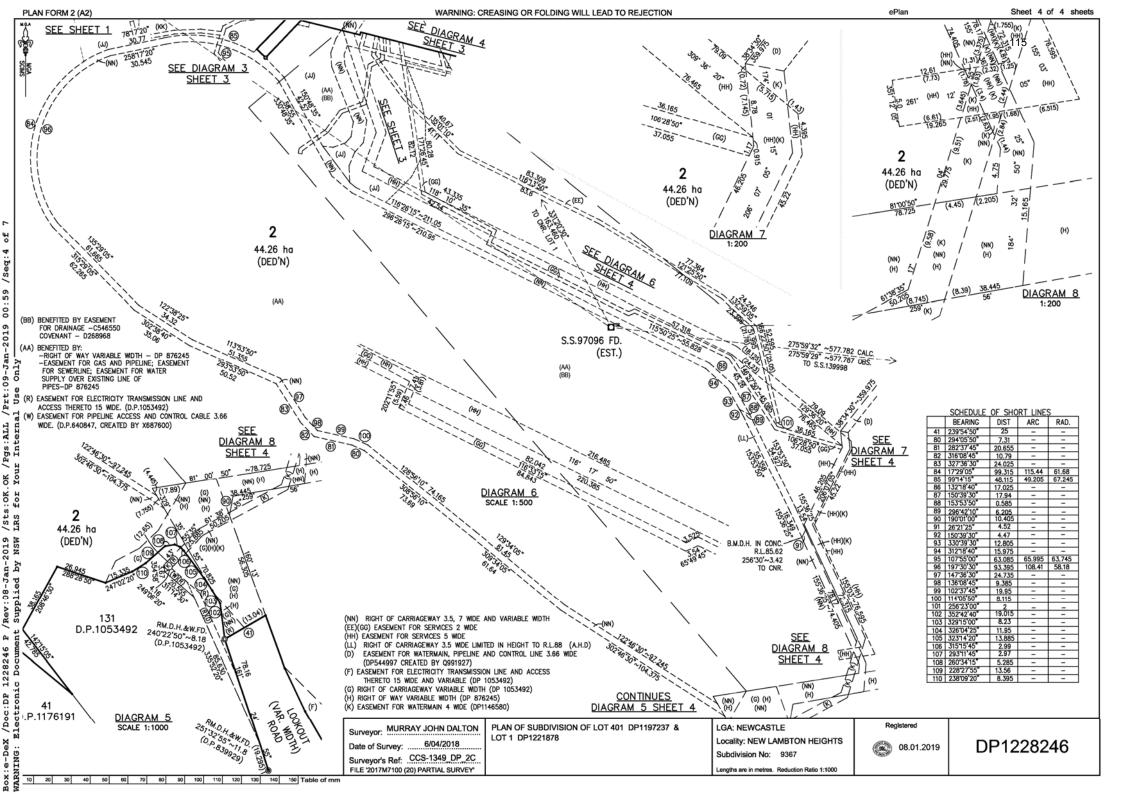
Date: 4 October 2017











<sup>116</sup> ePlan

PLAN FORM 6 (2017) DEPOSITED PLAN ADMINISTRATION SHEET  Sheet 1 of 3 sheet(s)				
Office Use Only	Office Use Only			
Registered: 08.01.2019 Title System: TORRENS	DP1228246			
PLAN OF SUBDIVISION OF LOT 401 DP1197237 & LOT 1 DP1221878	LGA: NEWCASTLE Locality: NEW LAMBTON HEIGHTS Parish: NEWCASTLE County: NORTHUMBERLAND			
Survey Certificate    MURRAY JOHN DALTON	Crown Lands NSW/Western Lands Office Approval  I			
Plans used in the preparation of survey/eempilation	*Strike through if inapplicable			
DP 541910 DP 544997 DP 640630 DP 839929 DP 876245 DP 1053492 DP 1065634 DP 1080386 DP 1146580 DP 1176191 DP 1176551 DP 1197237 DP 1221878	PURSUANT TO SECTION 88B OF THE CONVEYANCING ACT 1919 IT IS INTENDED TO CREATE:  SEE SHEET 2			
Surveyor's Reference: CCS-1349_DP_2C FILE '2017M7100 (20) PARTIAL SURVEY'	Signatures, Seals And Section 88B Statements Should Appear On PLAN FORM 6A			

Box:e-DeX /Doc:DP 1228246 P /Rev:08-Jan-2019 /Sts:OK.OK /Pgs:ALL /Prt:09-Jan-2019 00:59 /Seq:6 of 7 WARNING: Electronic Document Supplied by NSW LRS for Your Internal Use Only

Office Use Only

117 ePlan

#### PLAN FORM 6A (2017) DEPOSITED PLAN ADMINISTRATION SHEET

Sheet 2 of 3 sheet(s)

Office Use Only

Registered:

08.01.2019

#### PLAN OF SUBDIVISION OF LOT 401 DP1197237 & LOT 1 DP1221878

Subdivision Certificate No: 9367

Date of Endorsement: TH SEPTEMBER, 2018

## DP1228246

This sheet is for the provision of the following information as required:

- · A schedule of lots and addresses See 60(c) SSI Regulation 2017
- Statements of intention to create and release affecting interests in accordance with section 88B Conveyancing Act 1919
- Signatures and seals- see 195D Conveyancing Act 1919
- Any information which cannot fit in the appropriate panel of sheet
   1 of the administration sheets.

LOT	STREET NUMBER	STREET NAME	STREET TYPE	LOCALITY
1	29	KOOKABURRA	CIRCUIT	NEW LAMBTON HEIGHTS NSW 2305
2	-N/A 158	LOOKOUT	ROAD	NEW LAMBTON HEIGHTS NSW 2305



## PURSUANT TO SECTION 88B OF THE CONVEYANCING ACT 1919 IT IS INTENDED TO CREATE:

- EASEMENT FOR DRAINAGE OF WATER 2 WIDE AND VARIABLE WIDTH (CC)
- 2. EASEMENT FOR SERVICES 2 WIDE (DD)(EE)(FF)(GG)
- EASEMENT FOR SERVICES 5 WIDE (HH)
- 4. EASEMENT FOR OUTER PROTECTION ZONE VARIABLE WIDTH (JJ)
- 5. EASEMENT FOR INNER PROTECTION ZONE VARIABLE WIDTH (KK)
- 6. RIGHT OF CARRIAGEWAY 3.5 WIDE LIMITED IN HEIGHT TO RL 88 (A.H.D) (LL)
- EASEMENT FOR SERVICES VARIABLE WIDTH (MM)
- 8. RIGHT OF CARRIAGEWAY 3.5, 7 WIDE AND VARIABLE WIDTH (NN)
- EASEMENT FOR DRAINAGE OF WATER 2 WIDE (PP)
- 10. RIGHT OF FOOTWAY 1.2 WIDE (UU)
- 11. RIGHT OF CYCLEWAY 2 WIDE (VV)
- 12. RIGHT OF CARRIAGEWAY VARIABLE WIDTH LIMITED IN HEIGHT TO RL 83 (WW)
- 13. RIGHT OF CARRIAGEWAY 4 WIDE & VARIABLE WIDTH (YY)

If space is insufficient use additional annexure sheet

Surveyor's Reference: CCS-1349\_DP\_2C

FILE '2017M7100 (20) PARTIAL SURVEY'

Box:e-DeX /Doc:DP 1228246 P /Rev:08-Jan-2019 /Sts:OK.OK /Pgs:ALL /Prt:09-Jan-2019 00:59 /Seq:7 of 7 WARNING: Electronic Document Supplied by NSW LRS for Your Internal Use Only

118 ePlan

PLAN FORM 6A (2017) DEPOSITED PLAN ADMINISTRATION SHEET Sheet 3 of 3 sheet(s) Office Use Only Office Use Only 08.01.2019 Registered: DP1228246 PLAN OF SUBDIVISION OF LOT 401 DP1197237 & LOT 1 DP1221878 This sheet is for the provision of the following information as required: A schedule of lots and addresses - See 60(c) SSI Regulation 2017 Statements of intention to create and release affecting interests in accordance with section 88B Conveyancing Act 1919 Subdivision Certificate No: 9367 Signatures and seals- see 195D Conveyancing Act 1919 Any information which cannot fit in the appropriate panel of sheet Date of Endorsement: TH SEPTEMBER, 2018 1 of the administration sheets. **Executed by Hunter New England Local Health District** by: Witness Name of Witness Edwards Pirills Chief Executive: Michael Divienzo Address of Witness Print Name: 2 Lookout Road New Lawston 2305 If space is insufficient use additional annexure sheet

FILE '2017M7100 (20) PARTIAL SURVEY'

Surveyor's Reference: CCS-1349 DP 2C





Our ref: DOC20/493770

Mr Jeremy Bath Chief Executive Officer City of Newcastle Council PO Box 489 NEWCASTLE NSW 2300

mail@ncc.nsw.gov.au

Dear Mr Bath

Listing on the State Heritage Register: Notice pursuant to 37(1)(a) of the Heritage Act 1977 (NSW)

Item: Toll Cottage (formerly Rose Cottage)

Address: 51 Bolton St, Newcastle

**SHR no:** 02032

I advise that the Premier has, on the recommendation of the Heritage Council of NSW, directed the listing of the above-mentioned heritage item on the State Heritage Register (SHR). The listing, a copy of which is attached, was published on 19 June 2020 in NSW Government Gazette No. 125.

The item was listed due to its heritage significance to the people of the state of New South Wales. The details of the item, including the statement of significance, can be viewed on the SHR via the Heritage NSW website at: https://www.heritage.nsw.gov.au/search-for-heritage/.

Should you have any enquiries regarding this matter, please contact David Hoffman, Senior Heritage Operations Officer at the Heritage NSW, Department of Premier and Cabinet on (02) 9873 8582 or david.hoffman@environment.nsw.gov.au.

Yours sincerely

Ms Cheryl Brown

Manager

Regional Heritage Operations Northern

Heritage NSW

Department of Premier and Cabinet

As Delegate of the Heritage Council of NSW

26 June 2020

#### ASSOCIATIONS INCORPORATION ACT 2009

Cancellation of incorporation pursuant to section 74

TAKE NOTICE that the incorporation of the following associations is cancelled by this notice pursuant to section 74 of the *Associations Incorporation Act*, 2009.

BELLINGER VALLEY ORCHID SOCIETY INCORPORATED	Y2383812
GUYRA COMMUNITY GARDEN INCORPORATED	INC1401256
OZ LIKAMBA INC	INC1600564
PROTECTORS OF DANGAR PARK INCORPORATED	INC1700154
WOODPECKER WAY WORKSHOP INCORPORATED	INC1701341

Cancellation is effective as at the date of gazettal.

Dated this 17th day of June 2020.

Diane Duggan Delegate of the Commissioner NSW Fair Trading

Reference number:(n2020-1841)

#### HERITAGE ACT 1977

#### NOTICE OF LISTING ON THE STATE HERITAGE REGISTER UNDER SECTION 37(1)(b)

Rushcutters Bay Park and Yarranabbe Park Waratah Street, New South Head Road, Rushcutters Bay and New Beach Road, Darling Point

#### SHR No. 02041

In pursuance of section 37(1)(b) of the *Heritage Act 1977* (NSW), the Heritage Council gives notice that the item of environmental heritage specified in Schedule "A" has been listed on the State Heritage Register in accordance with the decision of the Premier made on 4 June 2020 to direct the listing. This listing applies to the curtilage or site of the item, being the land described in Schedule "B".

Heritage Council of New South Wales

#### SCHEDULE "A"

The item known as the Rushcutters Bay Park and Yarranabbe Park, situated on the land described in Schedule "B".

#### SCHEDULE "B"

All those pieces or parcels of land known as Lot 1 DP 554114, Lot 2 DP 554114, Lot 208 DP 752011, Lot 1142 DP 752011, Lot 1628 DP 752011, Lot 1666 DP 752011,

Lot 7042 DP 1073879, Lot 7321 DP 1165813, Lot 7322 DP 1165813, Lot 7328 DP 1161999, Lot 7329 DP 1161999, Lot 7330 DP 1161999 in the Parish of Alexandria, County of Cumberland shown on the plan catalogued HC 3251 in the office of the Heritage Council of New South Wales.

Reference number:(n2020-1842)

#### HERITAGE ACT 1977

## NOTICE OF LISTING ON THE STATE HERITAGE REGISTER UNDER SECTION 37(1)(b)

Toll Cottage (formerly Rose Cottage) 51 Bolton St, Newcastle

#### SHR No. 02032

In pursuance of section 37(1)(b) of the *Heritage Act 1977* (NSW), the Heritage Council gives notice that the item of environmental heritage specified in Schedule "A" has been listed on the State Heritage Register in accordance with the decision of the Premier made on 4 June 2020 to direct the listing. This listing applies to the curtilage or site of the item, being the land described in Schedule "B".

2681

NSW Government Gazette No 125 of 19 June 2020

cont.

#### Government Notices

Heritage Council of New South Wales

#### SCHEDULE "A"

The item known as the Toll Cottage (formerly Rose Cottage), situated on the land described in Schedule "B".

#### SCHEDULE "B"

All those pieces or parcels of land known as Part Lot 394 DP 747410 in Parish of Newcastle, County of Northumberland shown on the plan catalogued HC 3236 in the office of the Heritage Council of New South Wales.

Reference number:(n2020-1843)

#### HERITAGE ACT 1977

#### ORDER UNDER SECTION 57(2) TO GRANT SITE SPECIFIC EXEMPTIONS FROM APPROVAL

Toll Cottage (formerly Rose Cottage) A51 Bolton St, Newcastle

#### SHR No. 02032

I, the Minister administering the *Heritage Act 1977*, on the recommendation of the Heritage Council of New South Wales, in pursuance of section 57(2) of the *Heritage Act 1977*, do, by this my order, grant an exemption from section 57(1) of that Act in respect of the engaging in or carrying out of any activities described in Schedule "C" by the owner, mortgagee, manager or lessee of the land described in Schedule "B" on the item described in Schedule "A".

The Hon. Gladys Berejiklian MP

Premier

Dated at Sydney, 4th Day of June 2020

#### SCHEDULE "A"

The item known as Toll Cottage (formerly Rose Cottage), situated on the land described in Schedule "B".

#### SCHEDULE "B"

All those pieces or parcels of land known as Part Lot 394 of Deposited Plan 747410, Parish of Newcastle, County of Northumberland shown on the plan catalogued HC 3236 in the office of the Heritage Council of New South Wales.

#### SCHEDULE "C"

RECOMMENDED EXEMPTIONS UNDER SECTION 57(2)			
Exemptions	Reason/ comments		
<ol> <li>Change of use to the item if there is no material impact to heritage fabric, fixtures or form of the 1857 building; and</li> </ol>			
2.Works, maintenance, alterations or demolition of the 1981 facilities block, courtyard, gardens, services, facilities, and any other non-significant fabric to the existing ground level only. i.e. no ground disturbance.	To allow for minor works, maintenance etc on non- significant fabric.		

Reference number:(n2020-1844)

#### PARKING SPACE LEVY REGULATION 2009

CLAUSE 10

#### NOTICE OF BASE RATE

FINANCIAL YEAR 2020-2021

I, Andrew James Constance, Minister for Transport and Roads, in accordance with clause 11 of the Parking Space Levy Regulation 2019, specify that the base rate of the levy determined in accordance with clause 9 of the Parking Space Levy Regulation 2019, being the base rate fixed for the financial year beginning 1 July 2020, is:


- (a) \$2,530, for premises within the Category 1 areas; and
- (b) \$900, for premises within the Category 2 areas.

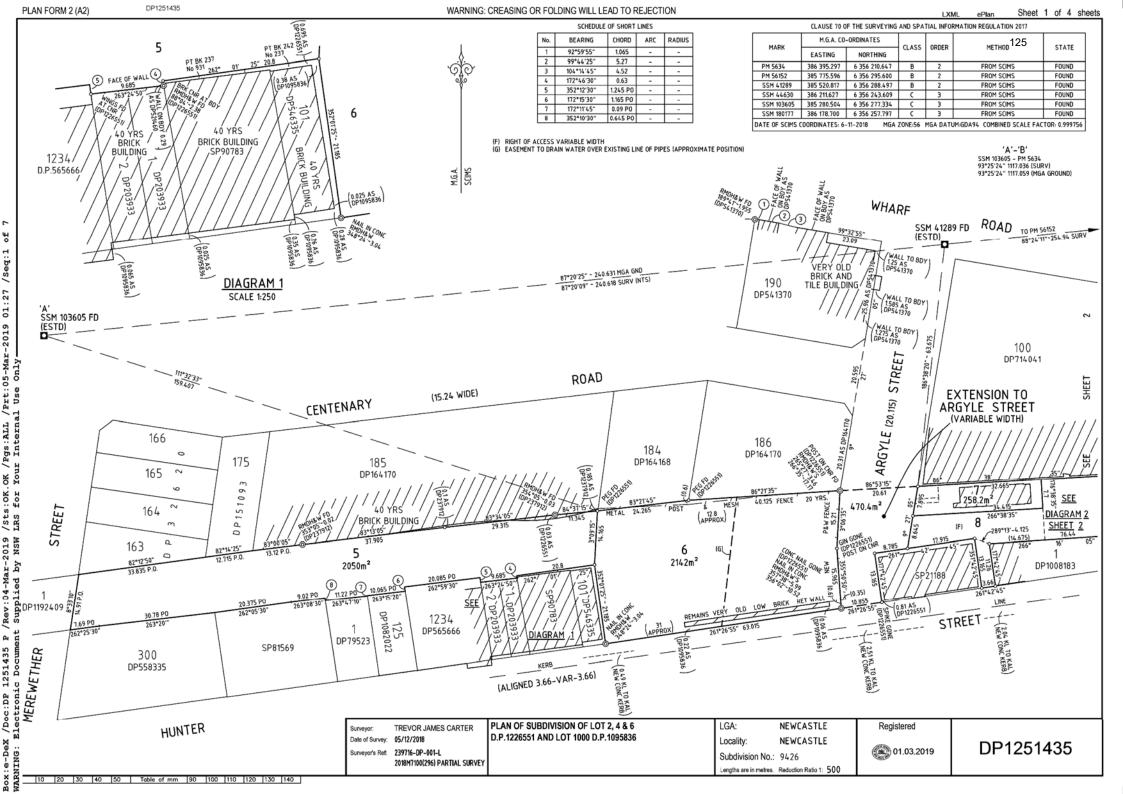
# Heritage Council of New South Wales

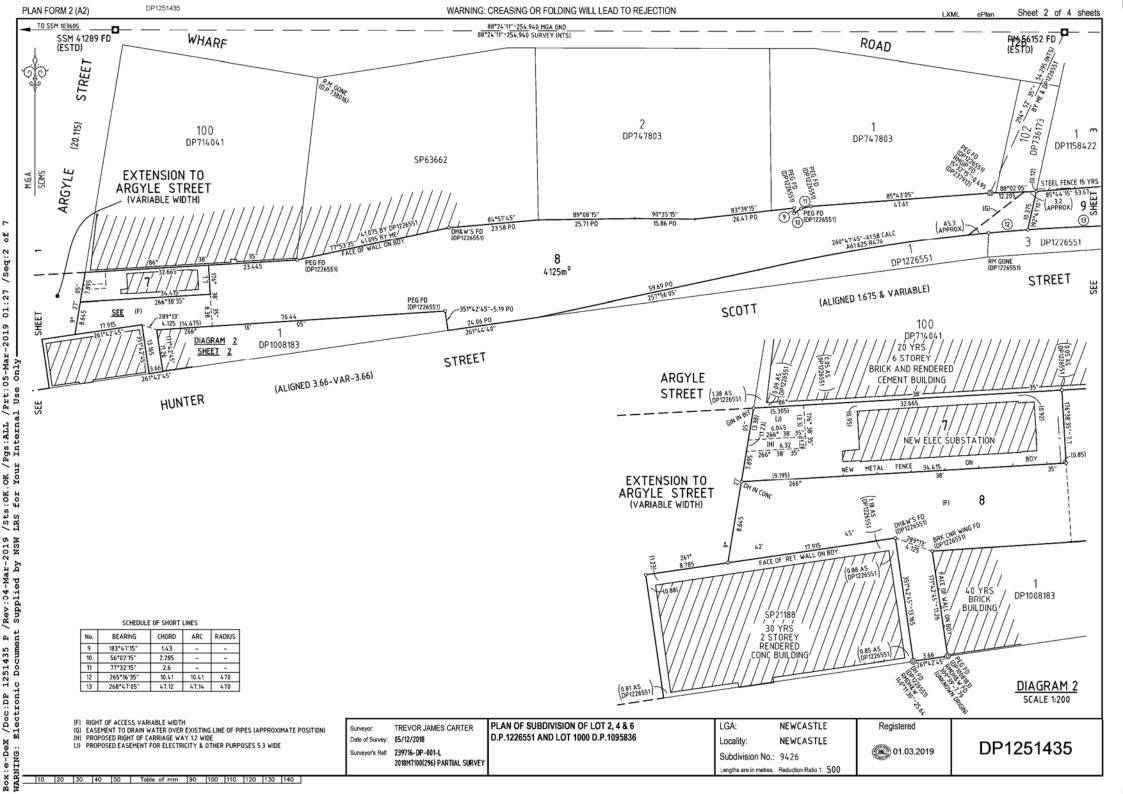


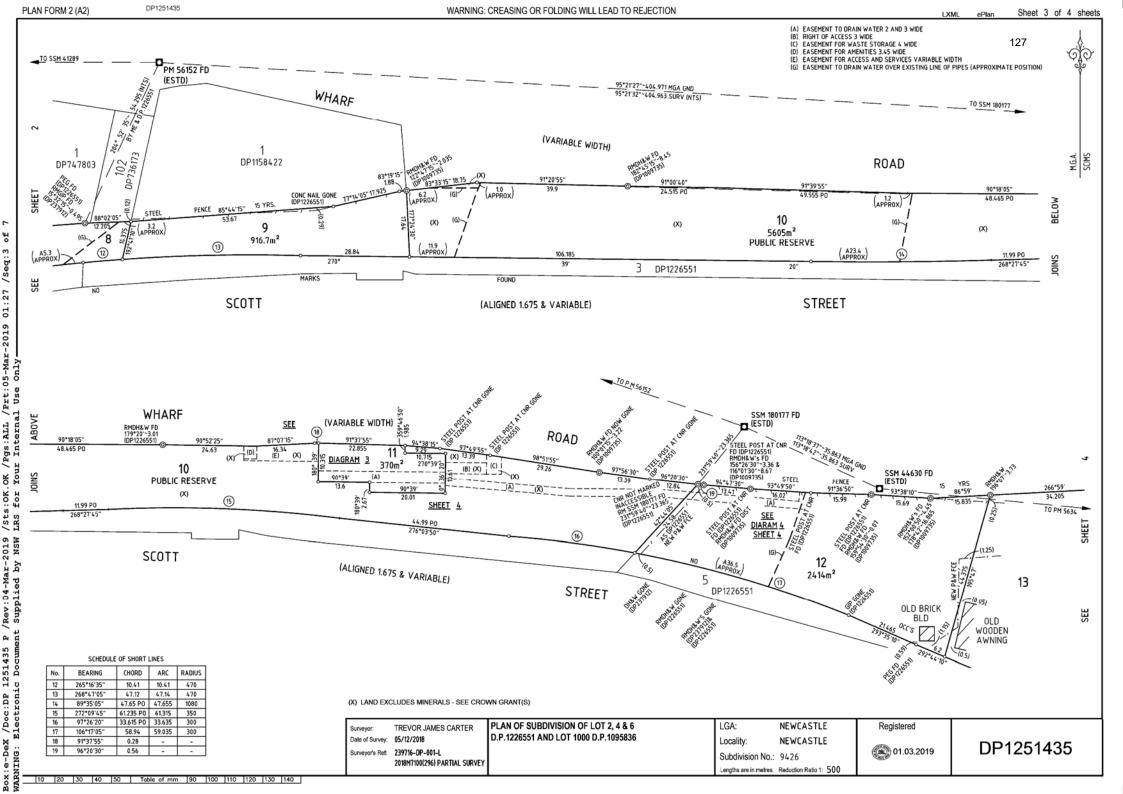


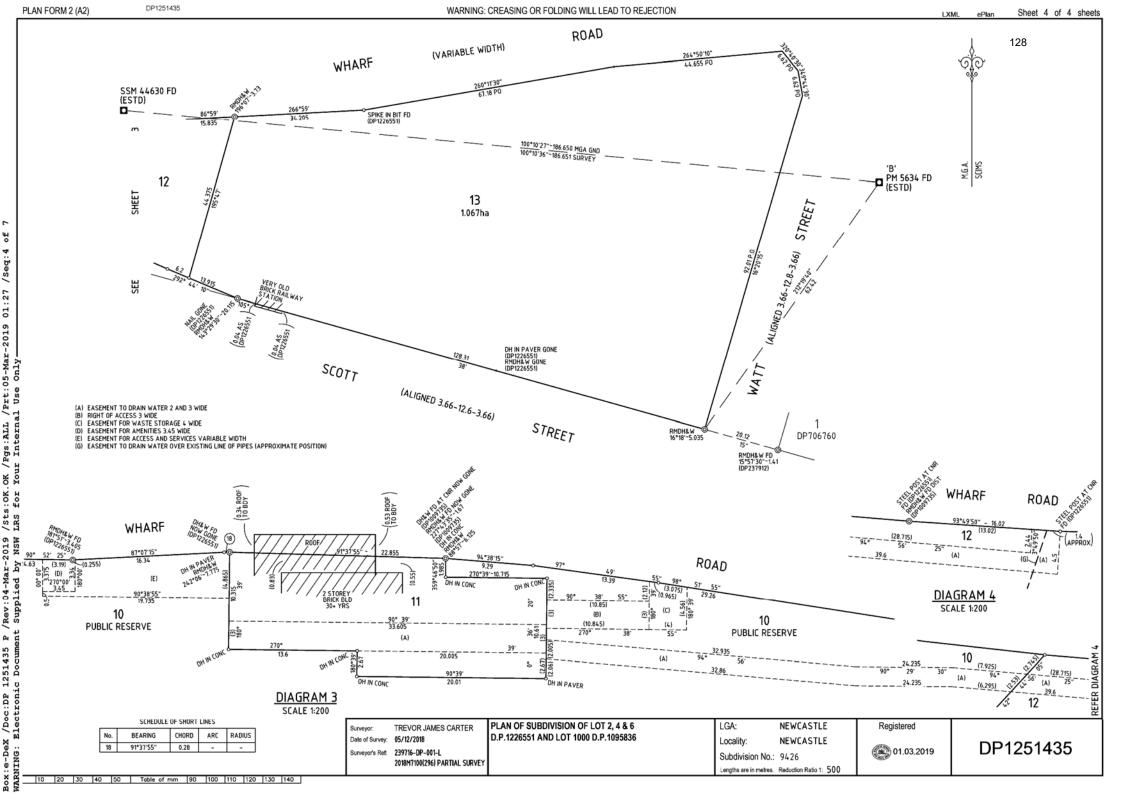
# State Heritage Register - SHR 02032. Plan 3236 Toll Cottage(formerly Rose Cottage) Newcastle Gazettal Date:19 June2020 0 5 10 15 20 Metres Scale: 1:300 Datum/Projection: GCS GDA 1994 Legend SHR Curtilage Scale: SHR Curtilage Light Shape Suburbs Land Parcels Roads











Box:e-DeX /Doc:DP 1251435 P /Rev:04-Mar-2019 /Sts:OK.OK /Pgs:ALL /Prt:05-Mar-2019 01:27 /Seq:5 of 7 WARNING: Electronic Document Supplied by NSW LRS for Your Internal Use Only SHEET 1 OF 32SHEET(S) DEPOSITED PLAN ADMINISTRATION SHEET PLAN FORM 6 (2018) Office Use Only Office Use Only 01.03.2019 Registered: DP1251435 Title System: **TORRENS** PLAN OF SUBDIVISION OF LOT 2, 4 & 6 LGA: **NEWCASTLE** D.P.1226551 AND LOT 1000 D.P.1095836 **NEWCASTLE** Locality: Parish: **NEWCASTLE** NORTHUMBERLAND County: Survey Certificate Crown Lands NSW/Western Lands Office Approval TREVOR JAMES CARTER l. (Authorised Officer) in approving this ADW JOHNSON PTY LIMITED of plan certify that all necessary approvals in regard to the allocation of the 7/335 HILLSBOROUGH ROAD, WARNERS BAY, NSW 2282 land shown herein have been given. a surveyor registered under the Surveying and Spatial Information Act 2002, certify that: \*(a) The land shown in the plan was surveyed in accordance with the -Surveying and Spatial Information Regulation 2017, is accurate and Date: -the survey was completed on ...... or File Number \*(b) The part of the land shown in the plan (\*being/\*excluding \*\* PART LOTS 5, 8,10 & 13 was surveyed in accordance with the Surveying and Spatial Subdivision Certificate Information Regulation 2017, the part surveyed is accurate and the SID9J I, Seoffrey Doyslass \*Authorised Person/\*General survey was completed on ... 5TH DEC 2018 ... the part not surveyed was compiled in accordance with that Regulation, or Manager/\*Accredited-Gertifier, certify that the provisions of section 545 \*(c) The land shown in this plan was compiled in accordance with the of the Environmental Planning and Assessment Act 1979 have been -Surveying and Spatial Information Regulation 2017. satisfied in relation to the proposed subdivision, new road or reserve set out herein. Datum Line: 'A' - 'B' Type: \*Urban/\*Rural Signature: ..... The terrain is \*Level-Undulating / \*Steep-Mountainous-Accreditation-number: Consent Authority: Newcastle City Council Date of endorsement: 19 February 2019 Surveyor Identification No: .749..... Surveyor registered under Subdivision Certificate number: 94-26 the Surveying and Spatial Information Act 2002 File number: PA 2018 / 00463 \*Strike out inappropriate words, \*\*Specify the land actually surveyed or specify any land shown in the plan that is not the subject of the survey. \*Strike through if inapplicable. Statements of intention to dedicate public roads, create public reserves Plans used in the preparation of survey / compilation. and drainage reserves, acquire/resume land. D.P.237912 D.P.541370 IT IS INTENDED TO DEDICATE THE EXTENSION OF ARGYLE D.P.1008183 STREET TO THE PUBLIC AS PUBLIC ROAD. D.P.1009735 IT IS INTENDED TO DEDICATE LOT 10 TO THE PUBLIC AS PUBLIC D.P.1095836 RESERVE. D.P.1226551 If space insufficient continue on PLAN FORM 6A Signatures, Seals and Section 88B Statements should appear on Surveyor's Reference: 239716-DP-001-L

2018M7100(296) PARTIAL SURVEY

PLAN FORM 6A

Box:e-DeX /Doc:DP 1251435 P /Rev:04-Mar-2019 /Sts:OK.OK /Pgs:ALL /Prt:05-Mar-2019 01:27 /Seq:6 of 7 WARNING: Electronic Document Supplied by NSW LRS for Your Internal Use Only \_\_\_\_\_\_\_\_ ePlan

PLAN FORM 6A (2017)

#### DEPOSITED PLAN ADMINISTRATION SHEET

SHEET 2 OF 3138HEET(S)

Registered:



01.03.2019

Subdivision Certificate Number: ... 9426.....

Date of Endorsement: .. 13. Februar 1. 2013...

Office Use Only

Office Use Only

# DP1251435

PLAN OF SUBDIVISION OF LOT 2, 4 & 6 D.P.1226551 AND LOT 1000 D.P.1095836

This sheet is for the provision of the following information as required:

- A schedule of lots and addresses See 60(c) SSI Regulation 2017
- Statements of intention to create and release affecting interests in accordance with section 88B Conveyancing Act 1919
- Signatures and seals- see 195D Conveyancing Act 1919
- Any information which cannot fit in the appropriate panel of sheet 1
  of the administration sheets.

PURSUANT TO SECTION 88B OF THE CONVEYANCING ACT 1919, AS AMENDED, IT IS INTENDED TO:

#### (A) CREATE:-

- 1. EASEMENT TO DRAIN WATER 2 AND 3 WIDE (A)
- 2. RIGHT OF ACCESS 3 WIDE (B)
- 3. EASEMENT FOR WASTE STORAGE 4 WIDE (C)
- 4. EASEMENT FOR AMENITIES 3.45 WIDE (D)
- 5. EASEMENT FOR ACCESS AND SERVICES VARIABLE WIDTH (E)
- 6. RIGHT OF ACCESS VARIABLE WIDTH (F)
- 7. EASEMENT TO DRAIN WATER OVER EXISTING LINE OF PIPES (APPROXIMATE POSITION) (G)

CLAUSE 60(C) OF THE SURVEYING AND SPATIAL INFORMATION REGULATION 2017				
LOT	STREET No.	STREET NAME	STREET TYPE	LOCALITY
5	3	MEREWETHER	STREET	NEWCASTLE
6	352	HUNTER	STREET	NEWCASTLE
7	9	ARGYLE	STREET	NEWCASTLE
8	280	HUNTER	STREET	NEWCASTLE
9	250	SCOTT	STREET	NEWCASTLE
10	150	SCOTT	STREET	NEWCASTLE
11	155	WHARF	ROAD	NEWCASTLE
12	130	SCOTT	STREET	NEWCASTLE
13	110	SCOTT	STREET	NEWCASTLE

If space insufficient use additional annexure sheet

Surveyor's Reference:

239716-DP-001-L

2018M7100(296) PARTIAL SURVEY

Box:e-DeX /Doc:DP 1251435 P /Rev:04-Mar-2019 /Sts:OK.OK /Pgs:ALL /Prt:05-Mar-2019 01:27 /Seq:7 of 7 WARNING: Electronic Document Supplied by NSW LRS for Your Internal Use Only

131 ePlan

PLAN FORM 6A (2017)

#### **DEPOSITED PLAN ADMINISTRATION SHEET**

SHEET 3 OF 3 SHEET(S)

Registered:



01.03.2019

Office Use Only

Office Use Only

#### PLAN OF SUBDIVISION OF LOT 2, 4 & 6 D.P.1226551 AND LOT 1000 D.P.1095836

Subdivision Certificate Number: ... 9426.

Date of Endorsement: 19. February. 2019....

DP1251435

This sheet is for the provision of the following information as required:

- A schedule of lots and addresses See 60(c) SSI Regulation 2017
- Statements of intention to create and release affecting interests in accordance with section 88B Conveyancing Act 1919
- Signatures and seals- see 195D Conveyancing Act 1919
- Any information which cannot fit in the appropriate panel of sheet 1 of the administration sheets.

HUNTER AND CENTRAL COAST DEVELOPMENT CORPORATION as Registered Proprietors

SIGNED for and on behalf of HUNTER AND CENTRAL COAST DEVELOPMENT CORPORATION ABN 94 688 782 063

by Michael Cassel (Chief Executive) without assuming any personal liability and in the presence of:

Signature of witness

Signature of Chief Executive

VALENTINA MISEVIKA
Print Name of Witness (BLOCK LETTERS)

If space insufficient use additional annexure sheet

Surveyor's Reference:

239716-DP-001-L

2018M7100(296) PARTIAL SURVEY





Our ref: DOC20/521176

Jeremy Bath Chief Executive Officer Newcastle City Council PO Box 489 NEWCASTLE NSW 2300

mail@ncc.nsw.gov.au

Dear Mr Bath

Listing on the State Heritage Register: Notice pursuant to 37(1)(a) of the Heritage Act 1977 (NSW)

**Item**: Segenhoe Flats

Address: 50 Wolfe Street, Newcastle

**SHR no:** 02038

I advise that the Premier has, on the recommendation of the Heritage Council of NSW, directed the listing of the above-mentioned heritage item on the State Heritage Register (SHR). The listing, a copy of which is attached, was published on 26 June 2020 in NSW Government Gazette No. 132.

The item was listed due to its heritage significance to the people of the state of New South Wales. The details of the item, including the statement of significance, can be viewed on the SHR via the Heritage NSW website at: <a href="https://www.heritage.nsw.gov.au/search-for-heritage/">https://www.heritage.nsw.gov.au/search-for-heritage/</a>.

Should you have any enquiries regarding this matter, please contact David Hoffman, Senior Heritage Operations Officer at Heritage NSW, on (02) 9873 8582 or david.hoffman@environment.nsw.gov.au

Yours sincerely

Ms Cheryl Brown

Manager

Regional Heritage Operations Northern

Heritage NSW

Department of Premier and Cabinet

As Delegate of the Heritage Council of NSW

2 July 2020

# Heritage Council of New South Wales



Legend

SHR Curtilage


Railways

Roads LGAs

Suburbs

Land Parcels





#### HERITAGE ACT 1977

# NOTICE OF LISTING ON THE STATE HERITAGE REGISTER UNDER SECTION 37(1)(b) Segenhoe Flats 50 Wolfe Street, Newcastle SHR No 02038

In pursuance of section 37(1)(b) of the Heritage Act 1977 (NSW), the Heritage Council gives notice that the item of environmental heritage specified in Schedule "A" has been listed on the State Heritage Register in accordance with the decision of the Premier made on 17 June 2020 to direct the listing. This listing applies to the curtilage or site of the item, being the land described in Schedule "B".

Heritage Council of New South Wales

#### SCHEDULE "A"

The item known as Segenhoe Flats situated on the land described in Schedule "B".

#### SCHEDULE "B"

All those pieces or parcels of land known as Part SP 19837 in Parish of Newcastle, County of Northumberland shown on the plan catalogued HC 3237 in the office of the Heritage Council of New South Wales.

Reference number (n2020-1938)

#### HERITAGE ACT 1977

# ORDER UNDER SECTION 57(2) TO GRANT SITE SPECIFIC EXEMPTIONS FROM APPROVAL Segenhoe Flats 50 Wolfe Street, Newcastle SHR No. 02038

I, the Minister administering the Heritage Act 1977, on the recommendation of the Heritage Council of New South Wales, in pursuance of section 57(2) of the *Heritage Act 1977*, do, by this my order, grant an exemption from section 57(1) of that Act in respect of the engaging in or carrying out of any activities described in Schedule "C" by the owner, mortgagee, manager or lessee of the land described in Schedule "B" on the item described in Schedule "A".

The Hon. Gladys Berejiklian MP Premier

Dated at Sydney, 26th Day of June 2020

#### SCHEDULE "A"

The item known as Segenhoe Flats situated on the land described in Schedule "B".

#### SCHEDULE "B"


All those pieces or parcels of land known as Part SP 19837 in Parish of Newcastle, County of Northumberland shown on the plan catalogued HC 3237 in the office of the Heritage Council of New South Wales.

#### SCHEDULE "C"

RECOMMENDED EXEMPTIONS UNDER SECTION 57(2)		
Exemptions	Reason/ comments	
All Standard Exemptions	These cover a full range of activities that do not require Heritage Council approval, including Standard Exemption 7 which allows consideration of additional unspecified types of minor works for exemption.	
All works permitted in the "Segenhoe – A guide for owners and residents".		
3. All works permitted in the By-Law 24 of the SP19837 Strata By-Laws (June 2019), provided the proposed works do not materially impact on the identified heritage values of the Segenhoe Flats.		


#### Government Notices

RECOMMENDED EXEMPTIONS UNDER SECTION 57(2)			
Exemptions	Reason/ comments		
4. Works and activities associated with the maintenance and upkeep of landscaped gardens and grounds including mowing, tree surgery, removal or pruning of trees considered a danger to the public or considered necessary for the health of the tree.			
5. Maintenance, repair and renewal of existing paths, steps, garden edges, lighting, retaining walls, parking spaces and gates. The work will follow a 'like for like' approach to repair in terms of materials, paint schemes and planting types, where required.			
6. Works and activities associated with the maintenance repair and renewal of services, public utilities and upgrades of services and public utilities including communications, gas and electricity where it is demonstrated that they use existing conduits and fixings where possible these activities do not materially impact on the identified heritage values of the Segenhoe Flats.			
7. Works and activities associated with the ongoing surfacing and maintenance of roadways, verges, drainage, pedestrian pathways and steps where these do not materially impact on the identified heritage values of the Segenhoe Flats.			
8. Works and activities associated with the repair of damage to the landscape within the curtilage caused by storm or other weather events. The work will follow a 'like for like' approach to the repair in terms of materials, paint schemes and planting types.			
9. Works and activities associated with the day-to-day maintenance and repair of the buildings, provided these do not materially impact on the identified heritage values of the precinct.			
10. Works and activities associated with roof maintenance, repair and renewal. The work will follow a 'like for like' approach to repair in terms of materials and paint schemes.			





Reference number:(n2020-1940)



PLAN FORM 6 (2012) WARNING: Creasing or folding will lead to rejection

139 **ePlan** 

DEPOSITED PLAN ADMINISTRATION SHEET  Sheet 1 of 1 sheet(s)			
Registered: 22.08.2016  Title System: TORRENS	DP1222338		
Purpose: CONSOLIDATION			
PLAN OF CONSOLIDATION OF LOT 128 DP 773588 & LOT 20 DP 1217043	LGA: NEWCASTLE Locality: NEWCASTLE WEST Parish: NEWCASTLE County: NORTHUMBERLAND		
Crown Lands NSW/Western Lands Office Approval	Survey Certificate		
I,	I		
Subdivision Certificate  I, *Authorised Person/*General Manager/*Accredited Certifier, perify that the provisions of s.109J of the Environmental Planning and Assessment Act 1979 have been satisfied in relation to the proposed subdivision, new road or reserve set out herein.  Signature:  Accreditation number:  Consent Authority:  Date of endorsement:  Subdivision Certificate number:  File number:  *Strike through if inapplicable	was surveyed in accordance with the Surveying and Spatial Information Regulation 2012, is accurate and the survey was completed on, the part not surveyed was compiled in accordance with that Regulation.  *(c) The land shown in this plan was compiled in accordance with the Surveying and Spatial Information Regulation 2012.  Signature: Dated: 28/6/2016  Surveyor ID: 895 Datum Line: Type: *Urban/*Rural The terrain is *Level-Undulating / *Steep-Mountainous.  *Strike through if inapplicable.  *Specify the land actually surveyed or specify any land shown in the plan that is not the subject of the survey.		
Statements of intention to dedicate public roads, public reserves and drainage reserves.  Signatures, Seals And Section 88B Statements Should Appear On	Plans used in the preparation of survey/compilation  DP 773588  DP 1217043  DP 1191992  DP 861729  If space is insufficient continue on PLAN FORM 6A		
PLAN FORM 6A	Surveyor's Reference: CCS-1257_DP 2016M7100 (383)Comp		

PLAN FORM 6A (2012) WARNING: Creasing or folding will lead to rejection

ePlan

#### **DEPOSITED PLAN ADMINISTRATION SHEET**

Office Use Only

Sheet 2 of 2 sheet(s)

Office Use Only

Registered:

22.08.2016

PLAN OF CONSOLIDATION OF LOT 128 DP 773588 & LOT 20 DP 1217043

Subdivision Certificate No:...

Date of Endorsement:.....

DP1222338

This sheet is for the provision of the following information as required:

- A schedule of lots and addresses See 60(c) SSI Regulation 2012
- Statements of intention to create and release affecting interests in accordance with section 88B Conveyancing Act 1919
- Signatures and seals- see 195D Conveyancing Act 1919
- Any information which cannot fit in the appropriate panel of sheet
   1 of the administration sheets.

LOT	STREET NUMBER	STREET NAME	STREET TYPE	LOCALITY
200	12	STEWART	AVENUE	NEWCASTLE WEST

SPARTOHORI PTY LTD ABN 60 124 439 158

> N // QX// Nikolaos Politis Director

Marigo Politis
Director

AJ196987

Montgagee under Mongage No. AK266194
Signed 21 this 15 day of July

Signed at this Charlestown NSW

2016 for National

Australia Bank Limited ABN 12 004 044 937

by MICHELLE LEA SMITH

its duly appointed Attorney under Power of

Attorney No. 39 Book 4512

Level 2 Attorney

Witness/Bank Officer

JARROD GLOVER ASSOCIATE

NATIONAL AUSTRALIA BANK

If space is insufficient use additional annexure sheet

Surveyor's Reference: CCS-1257\_DP

2016M7100 (383)Comp

Appendix K: Development application referral response letter to DA2016/2015 from Katrina Stankowski, NSW Office of Environment & Heritage, 22 July 2016



Level 6, 10 Valentine Avenue Parramatta NSW 2150 Locked Bag 5020 Parramatta NSW 2124 DX 8225 PARRAMATTA Telephone: 61 2 9873 850 Facsimile: 61 2 9873 859 heritage@heritage.nsw.go www.heritage.nsw.gov.au

TRIM Doc.s: DOC16/286392;

DOC16/357592

File no.: SF16/31083 Your ref: DA2016/2015

Mr David Lamb Development Officer Newcastle City Council P.O. Box 489 Newcastle NSW 2300

By email: mail@ncc.nsw.gov.au

Dear Mr Lamb

DEVELOPMENT APPLICATION REFERRAL RE: ALTERATIONS AND ADDITIONS TO DWELLING – LOT B DP 420523 – 18 BINGLE STREET, THE HILL, NEWCASTLE – FORMER AA COMPANY COAL PIT C ENGINE HOUSE – ST RONANS.

I refer to your letter received 10 June 2015, citing a referral of an integrated development application for this site. The Heritage Division understands the matter of an environmental protection license under the *Protection of the Environment Operations Act 1977* is the reason this matter is integrated development.

However, as the subject site is not listed on the NSW State Heritage Register and the Division has no record of it being subject to a current or past nomination for State Heritage Register. There is also no application for an Interim Heritage Order for this site to date. It is noted that the site is listed on the Newcastle Local Environmental Plan 2012 as a heritage item (555) 'St Ronans' and its statement of significance indicates it 'contributes to the state heritage significance of the wider AA Company group listing'.

The Heritage Division understands that as a local heritage item, the question of the suitability of the proposed development rests with Council to determine. However, it may be appropriate to consider whether there is potential for historical archaeological relics which may be harmed by any potential excavation proposed to facilitate this development. If excavation is proposed, the Heritage Division recommends the Applicant undertake an historical archaeological assessment to assess this potential resource and the impact to it from the proposed development activity. This assessment should be prepared by a suitably qualified and experienced historical archaeologist. If there is potential for relics (which has local or state significance) to be present on the site and they may be harmed by the proposed activity, an approval under sections 139(4) or 140 of the *Heritage Act 1977* would be required prior to any ground disturbance works. Compliance with any conditions on such an approval under the Heritage Act 1977 would also be required.


If you have any further enquiries regarding this matter, please contact Stuart Read, Heritage Division, Office of Environment and Heritage on telephone: (02) 9873 8554 or by e-mail at stuart.read@environment.nsw.gov.au.

Yours sincerely

22/07/2016

Katrina Stankowski
Acting Manager Conservation
Heritage Division
Office of Environment & Heritage

Appendix L: Heritage Impact Statement, Landscape Management Plan & Archaeological Excavation Reports for 3 Murray Dwyer Circuit, Mayfield West





Steel River Subdivision 3 Murray Dwyer Circuit Mayfield West NSW 2304 Heritage Impact Statement 13/950 Issue D | January 2014

Nominated Architect: Linda Babic, NSW ARB 6869, AIA 173 Russell Road, New Lambton NSW 2305 ABN: 13 969 355 650 T | 02 4957 8003 F | 02 4957 8004 E | mail@heritas.com.au W | heritas.com.au

## 1 Introduction

## 1.1 Background

This report represents an assessment of heritage impact for subdivision of land located within the Steel River Industrial Estate, on two sides of Murray Dwyer Circuit, Mayfield West, NSW. It was prepared by Linda Babic, B.A., B.Arch., M.Herit.Cons. for Steel River Pty Ltd.

The allotment contains a remnant garden, which is listed as a heritage item under State Environmental Planning Policy (Major Development) 2005 - Schedule 3. This report considers the impact of the proposed subdivision on the significance of the remnant garden, and on any other assessed significance of the site.

The background information on the site is taken directly from previous documents related to earlier investigations, namely An Assessment of the Historical and Archaeological Values of BHP Land at Tourle St., Newcastle (Bonhomme Craib & Associates/Sue Rosen Pty Ltd, 1996), Steel River Project: Tourle Street Site, Archaeological Excavation Report (Godden Mackay Logan, 2000), Tourle Street, Newcastle, Archaeological Excavation (Godden Mackay Logan, 2000), and Kooragang Wetland Rehabilitation Project (Williams, Watford & Balashov, 2000).



Figure 1
Location of the subject site, corner of Industrial Drive and
Tourle Street, Mayfield West, shown highlighted.
source: Google Maps

Minor stormwater drainage works are proposed for the lots to the east of Murray Dwyer Circuit only, in order to drain stormwater toward Tourle Street.<sup>1</sup>

<sup>&</sup>lt;sup>1</sup> Personal communication from Monteath & Powys, 19 December 2013.



Figure 2
The proposed subdivision on Lot 51 DP 270249 into 10 lots.
The heritage listed remnant garden is believed to be located on proposed lots 101 and 102.
source: Monteath & Powys

#### 1.2 Methodology

This report has been undertaken in accordance with the requirements of the Australia ICOMOS Burra Charter (2013), and the guidelines given in the documents Assessing Heritage Significance (2001) and Statements of Heritage Impact (2002) as issued by the NSW Heritage Council.

## 1.3 Limitations, Constraints and Comments

Vegetation overgrowth on the site restricted the investigation of onsite features.

This Statement of Heritage Impact does not address development of the land. Proposals for landscape and/or building works and the like must be assessed independently based on specific details.

# 1.4 Document Status

The current status and history of this document is described in the following table.

Issue	Date	Notes/Revisions
Issue A	19 December 2013	issued for initial client review
Issue B	22 January 2014	issued for client review
Issue C	23 January 2014	issued for DA submission
Issue D	28 January 2014	issued for DA submission, with amendments

# 2 History<sup>2</sup>

#### 2.1 Introduction

The history of the greater site has been researched for initial subdivision of the Steel River Industrial Estate in the mid-1990s, with further archaeological research undertaken in 2000. The scope of the current assessment has not allowed for any further historical investigation, and is based on the established research, which is outlined below taken directly from the above sources.

The occupation history of the site can be divided into five distinct phases:

- 1 John Laurio Platt's farm 1822 1836
- 2 The Australian Agricultural Company (AA Co) superintendent's house 1836 1933
- 3 The Catholic Church orphanage 1933 1973
- 4 BHP Refractory Service 1969 1999
- 5 Steel River Industrial Estate development 2000 present



Figure 3
Aerial view of the subject site.
source: Google Maps

<sup>&</sup>lt;sup>2</sup> The history presented here is taken directly from the documents detailed in section 1.1.

### 2.2 Timeline History

1822 John Laurio Platt occupies the site for farming and milling. 1823 John Laurio Platt granted 2000 acres (including area of the subject site) Platt's land contained dwelling house and kitchen, windmill, granary and barn, store house 1829 and dairy, and stable and sheds. 1836 John Laurio Platt dies. 1838 AA Co purchases Platt's land. 1875 AA Co constructs a brick dwelling on the site for their General Superintendent, Jesse Gregson. 1901 Brick dwelling destroyed by fire. 1902 AA Co constructs a second, more substantial dwelling for the Superintendent. 1904 2 acres of the site resumed and declared a public park (Shell Beach Park) 1933 The AA Co dwelling and surrounding 43 acres acquired by the Bishop of Maitland for use as an orphanage for boys. The land was also used for farming, including a piggery, cows, orchard and vegetable gardens. 1936 Extension constructed to the orphanage. 1938 Second extension constructed to the orphanage. 1940 BHP purchased 11 acres of the orphanage land. 1940s During WWII, orphanage evacuated and used by the Army. Orphans returned in 1946. 1950 BHP acquired 257 acres, including Platt's Channel. Commencement of the filling of Platt's Channel by BHP, eventually distancing the river bank from the original AA Co. dwelling site. 1951 New wing to orphanage constructed, to accommodate boys from England recovering from the War. 1969 BHP purchased an additional 25 acres of land and demolished the AA Co. dwelling. The eastern portion of Platt's Channel had been infilled. 1970s Remaining orphanage buildings on the site were owned and in use by BHP Refractory Service. Former two storey orphanage building later used as the BHP Health & Fitness Centre (c1990).



Figure 4
The AA Co dwelling occupied by
Superintendent Jess Gregson, n.d.
however believed to date from
ownership by Catholic Church
source: www.clan.org.au

# 3 Existing Fabric

#### 3.1 Context

The site is located on the eastern edge of Steel River Industrial Estate, and is the last of the land within the precinct to be subdivided for sale. The subject site is located on the corner of two main thoroughfares - Industrial Drive and Tourle Street - and is within an industrial context. Residential development exists across Industrial Drive to the south, although this fronts the residential Groongal Street further south.

The built industrial fabric of the context is varied, but is predominantly of concrete 'tilt-up' construction.

The researched history of the site shows how the physical nature of the site has changed, most notably at the filling in of part of the Hunter River - the section known as Platt's Channel - in the 1950s. The site that was once a riverside home with views across the Hunter River is now distanced from the water and surrounded by industrial development and busy roads.



subject site

Figure 5
The greater context of the site, showing industrial use on either side of the river, and residential use to the south, below Maitland Road. source: www

#### 3.2 Existing Landscape & Fabric

The landscape of the site is overgrown, however is also known to contain remnant plantings linked to the historical occupation by Platt and/or the AA Co. A substantial Cook Island Pine exists to the west of the junction of Murray Dwyer Circuit and McIntosh Drive, along with two seedling pines.

Visible ground surface fabric includes various concrete slabs, remnant brick and, most notably, a substantial amount of sandstone footing material believed to be from the AA Co occupation phase (1836 - 1933). The layout of a domestic ornamental garden is still evident to the north of the these sandstone footing remnants. Also visible on the site are various concrete slabs likely dating to the orphanage extensions and the later use of the site by BHP.



Figure 6
View looking north, showing (overgrown) sandstone footing, and Cook Island pine plus seedlings in background.
source: Heritas December 2013

The remnant in-ground fabric has been thoroughly investigated by archaeological excavation, including through the use of ground penetrating radar. The conclusion of the archaeological investigations by Godden Mackay Logan (2000) are stated in their report, as follows.

'The recent archaeological excavations at the Steel River Project Tourle Street site revealed an intact outline of the Gregson House, evidence by sandstone and brick footings. A stable and WC complex were also discovered and recorded.

Steel River Subdivision Heritage Impact Statement

'The house and outbuilding foundations have been severely truncated by later works and it is evident from testing, that archaeological deposits related to that period are minimal if they exist at all.'

A study of the remnant garden, undertaken in December 2013 by Moir Landscape Architecture, states 'the remaining vegetation on the site has been left, unmanaged for an extended period of time, resulting in an overgrown, inaccessible thicket which forms part of the framework of what is considered to be the remnant garden. <sup>13</sup> Tree species observed at the time of the study include African Olive, Bamboo, Cook Pine, Coral Tree and Small Leaved Privet.

<sup>&</sup>lt;sup>3</sup> Moir Landscape Architecture, Proposed subdivision Lot 51, DP 270249 Murray Dwyer Circuit, Steel River, Mayfield, Landscape Management Plan, Issue B, 21.1.2014, p8.

# 4 Existing Listings

<u>State Environmental Planning Policy (Major Development)</u> (2005) lists the remnant garden as a heritage item.

The Cook Island Pine was submitted for registration on the Register of Significant Trees under the Newcastle Division of the National Trust in 1991, however this register is not a formal classification, and is no longer maintained by the <u>National Trust of Australia</u> (NSW).

The place is not known to be listed on any other statutory or non-statutory heritage lists.

# 5 Comparative Discussion

#### 5.1 Overview

By comparing places of similar age, style, and scale the relative rarity or representativeness of an item can be more confidently determined. Such an analysis is based on the assessment criteria given by the NSW OEH, Heritage Branch related to rarity and representativeness, and on knowledge of existing similar places.

The site is multi-faceted, and therefore requires comparison on several levels.

- It was the site of John Platt, believed to be Newcastle's first free settler comparisons for which are difficult.
- It was the chosen site of residence for the Superintendent of the AA Co., at a time when the company's operations were becoming more centred in Newcastle, hence the relocation of the place of residence from Port Stephens.
- It was the site of a Catholic orphanage that operated for over 30 years.
- It was a part of the greater BHP steel-making operations in Newcastle.

The existing recorded archaeology of the site dates from c1875, and is not considered rare based solely on its age. Many dwellings from this period are extant throughout Newcastle. However, the location and the purpose of this AA Co. dwelling can be considered rare.

No known site in Newcastle is known to hold a similar varied history related to the development of the city, demonstrated by its history related to agriculture, coal mining, social welfare, steel making and recreation. The State historical themes associated with this site are all central themes to the development of Newcastle.

# 6 Significance Assessment

#### 6.1 Assessment

The NSW heritage assessment guidelines broadly encompass four possible values of heritage significance:

- 1. historical significance,
- 2. aesthetic significance,
- 3. research/technical significance, and
- 4. social significance.

These four values are encompassed into a list of seven more detailed assessment criteria which specifically address key areas of possible significance. An item will be considered to be of significance if it meets one or more of the following criteria.

The significance of the site was assessed as part of the 1996 study undertaken by Bonhomme Craib & Associates/Sue Rosen Pty Ltd, and is restated here. Archaeological investigations subsequent to the 1996 study and information available from University of Newcastle Archives give further weight to the significance of the site, and the conclusions drawn have enhanced the assessment given below. It is also noted that the definition of a relic under the NSW Heritage Act has been amended since the 1996 assessment, and is now defined as 'any deposit, artefact, object or material evidence that:

- a) relates to the settlement of the area that compromises New South Wales, not being Aboriginal settlement, and
- b) is of State or local heritage significance.'

## Historical Significance

Criterion (a) An item is important in the course, or pattern, of NSW's (or the local area's) cultural or natural history.

- The area is significant because of its association with one of the first free settlers (and possibly the first settler) in the area after Newcastle and the Hunter Valley were opened up for settlement. Its subsequent association with the Australian Agricultural Company and in the twentieth century with BHP, both major players in the development of the area, also contributes to its historic value.<sup>4</sup>
- The area and its history demonstrates the evolution of its cultural history from Aboriginal
  occupation; through European settlement, including European utilisation of natural
  resources and Aboriginal middens, to milling and coal mining; its use as a scenic and
  recreation area; and its subsequent aesthetic devaluation due to industrial development

<sup>&</sup>lt;sup>4</sup> Bonhomme Craib & Associates/Sue Rosen Pty Ltd, An Assessment of the Historical and Archaeological Values of BHP Land at Tourle St., Newcastle, February 1996, p46.

and, in the 1950s, the infilling of Platt's Channel.5

- Its association with the social welfare work of the Catholic Church, providing care for orphaned children in the region.
- The topography of the top of the hill, in the location of the footing remnants, is the only location within Steel River that is largely unaltered from its original form.
- The existing Cook Pine is historically associated with the former use of the site as a dwelling.
- Criterion (b) An item has strong or special association with the life or work of a person, or group of persons, of importance in NSW's (or the local area's) cultural or natural history.
  - Its association with John Laurio Platt, one of the first free settlers (possibly <u>the</u> first free settler) in the region.
  - Its association with Jesse Gregson, Superintendent of the AA Co. for 30 years.

## Aesthetic Significance

- Criterion (c) An item is important in demonstrating aesthetic characteristics and/or high degree of creative or technical achievement in NSW (or the local area).
  - · The Cook Pine is an established local landmark.

## Social Significance

- Criterion (d) An item has strong or special association with a particular community or cultural group in NSW (or the local area) for social, cultural or spiritual reasons.
  - Recreational activities associated with the creation of part of the site as Shell Beach Park, which was used as a place of recreation.<sup>6</sup>
  - Depression era experiences of the unemployed.<sup>7</sup>

<sup>&</sup>lt;sup>5</sup> Bonhomme Craib & Associates/Sue Rosen Pty Ltd, An Assessment of the Historical and Archaeological Values of BHP Land at Tourle St., Newcastle, February 1996, p46.

<sup>&</sup>lt;sup>6</sup> Bonhomme Craib & Associates/Sue Rosen Pty Ltd, An Assessment of the Historical and Archaeological Values of BHP Land at Tourle St., Newcastle, February 1996, p46.

<sup>&</sup>lt;sup>7</sup> Bonhomme Craib & Associates/Sue Rosen Pty Ltd, An Assessment of the Historical and Archaeological Values of BHP Land at Tourle St., Newcastle, February 1996, p46.

- Links with child welfare, particularly British child immigrants, from the 1930s to the 1970s - this is within living memory for many.<sup>8</sup>
- The colonial historic significance of the place has been recognised by Newcastle historians from at least the 1930s.<sup>9</sup>

# Research/Technical Significance

Criterion (e) An item has potential to yield information that will contribute to an understanding of NSW's (or the local area's) cultural or natural history.

- The portion of the site on which Platt's house and mill were located and under which early coal mining was undertaken and where the AA Company's superintendent's house was located in significant because of its archaeological and research potential.
- The archaeological significance of the site was subsequently assessed in the work undertaken by Godden Mackay Logan (2000), and is given thus:

'The archaeological significance of the remains is low to medium. Much of the information revealed during the archaeological work was available from historical sources.

'This level of significance does not require the retention of any of the archaeological remains in situ.

'However the nature of the occupation of the site after the Gregson period was partly revealed during the work. This material provides information available from no other resource.

'Material from the Platt period, should it be present elsewhere on the site, is still of exceptional significance.' 11

Despite the comment in the Godden Mackay Logan report, which is based on an
excavation of a limited area around the AA Company's former dwelling, the future
research potential of the site in relation to the early history of Newcastle's coal
beginnings and port, cannot be denied.

,

<sup>8</sup> Bonhomme Craib & Associates/Sue Rosen Pty Ltd, An Assessment of the Historical and Archaeological Values of BHP Land at Tourle St., Newcastle, February 1996, p46.

<sup>&</sup>lt;sup>9</sup> Bonhomme Craib & Associates/Sue Rosen Pty Ltd, An Assessment of the Historical and Archaeological Values of BHP Land at Tourle St., Newcastle, February 1996, p46.

<sup>&</sup>lt;sup>10</sup> Bonhomme Craib & Associates/Sue Rosen Pty Ltd, An Assessment of the Historical and Archaeological Values of BHP Land at Tourle St., Newcastle, February 1996, p46.

<sup>&</sup>lt;sup>11</sup> Godden Mackay Logan, Archaeological Excavation Report, Tourle Street, Newcastle, April 2000, p31.

### Rarity

Criterion (f) An item possesses uncommon, rare or endangered aspects of NSW's (or the local area's) cultural or natural history.

Its links with one of Newcastle's and the Hunter Valley's first free settlers and because of
its assessed potential to retain archaeological remains from that period. Its rarity is
enhanced by the sites amenability to the interpretation of the evolution of the area and
its ability to demonstrate its phases of development.<sup>12</sup>

## Representativeness

Criterion (g) An item is important in demonstrating the principal characteristics of a class of NSW's (or the local area's) cultural or natural places, or cultural or natural environments.

 The site is representative of the historic development along the Hunter River in outer Newcastle. The documentary evidence in conjunction with the total remaining physical evidence on the site (including the landscape) can contribute to an understanding of the natural attributes of the Newcastle area and their evolution in response to the development of the area since European occupation.<sup>13</sup>

<sup>&</sup>lt;sup>12</sup> Bonhomme Craib & Associates/Sue Rosen Pty Ltd, An Assessment of the Historical and Archaeological Values of BHP Land at Tourle St., Newcastle, February 1996, p47.

<sup>&</sup>lt;sup>13</sup> Bonhomme Craib & Associates/Sue Rosen Pty Ltd, An Assessment of the Historical and Archaeological Values of BHP Land at Tourle St., Newcastle, February 1996, p47.

# 6.2 Significant Historical Themes

The site demonstrates various historical themes as identified in the New South Wales Historical Themes (2001) as initiated and developed by the Heritage Council of NSW, including:

NSW State Theme		Demonstrated by	
3.	Agriculture	use of the site by Pratt for domestic agriculture, and milling	
3.	Environment - cultural landscape	manipulation of the site by various occupants	
3.	Mining	small mining of site by original occupant Pratt; later residential use by mining company AA Co.	
4.	Accommodation	use of the site for individual residential dwelling from 1823 (Pratt) to 1933 (AA Co.), and following orphanage use by Catholic Church 1933-1969	
6.	Educating	use of the site by Catholic Church to school orphans living on site, as well as day students	
7.	Defence	use of the site during WWII by Army	
7.	Welfare	use of the site between 1933 and 1969 for orphanage	
8.	Domestic Life	use of the site for individual residential dwelling from 1823 (Pratt) to 1933 (AA Co.), and following orphanage use by Catholic Church 1933-1969	
8.	Religion	association with occupation and development of the site between 1933 and 1969 by the Catholic Church	
9.	Persons	association with first/early free settler John Laurio Platt; association with AA Co. Superintendent Jesse Gregson	

# 7 Statement of Significance

The 1996 Assessment of Historical and Archaeological Values presented a statement of significance for the site, which is still valid today. Curiously though, the statement does not recognise any significance associated with the use of the site as an orphanage, a phase which lasted for over 30 years. Accordingly, the following statement of significance for the place is a combination of that given by Bonhomme Craib & Associates/Sue Rosen Pty Ltd and a current understanding of the site, post-archaeological investigation (Godden Mackay Logan, 2000).

'The site is regionally culturally significant because of its regional historic associations with one of the first free settlers at Newcastle and in the Hunter Valley; because of its historic associations with the Australia Agricultural Company; and because of the early industrial activities (milling and coal mining) undertaken there. The site may have research significance because of its potential as an archaeological site and its capacity to reveal information concerning the activities of one of Newcastle's first free settlers. The site has social value because of its historic links with major historic phases of Newcastle's history from free settlement through the AA Company's occupation; as a picnic and recreation area valued for its aesthetic amenity; as a site linked with the Great Depression and WWII and latterly its links with BHP.<sup>14</sup>

The site is historically and aesthetically significant for the established Cook Pine believed to be part of the ornamental garden associated with the AA Company residence occupied by Jesse Gregson, and for the largely unaltered topography of the natural hill where this dwelling once stood and a substantial amount of sandstone footings remain. The later and expanded use of the site by the Catholic Church as an orphanage is also represented by remnant footings and slabs of more recent buildings, some of which hold significance.

<sup>&</sup>lt;sup>14</sup> Bonhomme Craib & Associates and Sue Rosen Pty Ltd, An Assessment of Historical and Archaeological Values of BHP Land at Tourle St., Newcastle, 1996, p47.

# 8 Statement of Heritage Impact

#### This is a statement of heritage impact for:

Proposed subdivision of the land known as Lot 1, DP 270249 located within the Steel River Industrial Estate, Mayfield West, NSW 2304. The proposal is for subdivision of the land into 10 lots, and includes minor earthworks for stormwater drainage.

#### Date:

January 2014

#### Reference:

The site contains a heritage item (remnant garden) defined under the State Environmental Planning Policy (Major Development) 2005 - Schedule 3.

The material upon which this statement has been based is the following documents:

- Site Survey, Proposed Subdivision of Lot 51, DP 270249 Steel River, Mayfield, Rev 3, Sheet 1, Monteath & Powys Pty Ltd.
- An Assessment of the Historical and Archaeological Values of BHP Land at Tourle St., Newcastle, Bonhomme Craib & Associates and Sue Rosen Pty Ltd, February 1996.
- Archaeological Excavation Report, Tourle Street, Newcastle, Godden Mackay Logan, April 2000.
- Archaeological Excavation, Steel River Project: Tourle Street Site, Godden Mackay Logan, November 2000.
- Moir Landscape Architecture, Proposed Subdivision Lot 51, DP 270249 Murray Dwyer Circuit, Steel River, Mayfield, Landscape Management Plan, unpublished report for Steel River Pty Ltd, January 2014.

#### Prepared by:

Heritas Architecture (Linda Babic, B.A., B.Arch., M.Herit.Cons.) 173 Russell Road, New Lambton, NSW 2305, (ph) 4957 8003.

#### Prepared for:

Monteath & Powys, 125 Bull street, Newcastle NSW 2300, as agents for Steel River Pty Ltd.

The following aspects of the proposal respect or enhance the heritage significance of the item for the following reasons:

- There are no proposed works to known relics or landscape items for the current proposal
  of subdivision. Some ground work to enhance stormwater drainage on the site will occur
  on the lots to the east of Murray Dwyer Circuit only.
- The existing Murray Dwyer Circuit preserves the topography of the land around the heritage focus of the AA Company dwelling remnants and Cook Pine.
- The subdivision boundaries to lots 101-104 allow known remnant fabric, including the Cook Pine, the AA Company dwelling, and the orphanage extension, to be contained within lots (and not crossing boundaries).

The following aspects of the proposal could detrimentally impact on the heritage significance of the item:

The exact extent of archaeological remnants on the site is not clear. Although a
substantial amount of sandstone footing from the AA Company dwelling has been
uncovered in relation to the 2000 archaeological excavation (and that fabric has been
recently surveyed by Monteath & Powys), further fabric may still exist.

The following sympathetic solutions have been considered and discounted for the following reasons:

None noted.

The following recommendations are made:


- Retention of the AA Company dwelling remnants and the mature Cook Pine (and smaller established Cook Pines adjacent) within one allotment.
- Retention of the Cook Pine trees and implementation of the tree management recommendations detailed in the 2014 report by Moir Landscape Architecture (refer to bibliography).

# **Bibliography**

- Bonhomme Craib & Associates and Sue Rosen Pty Ltd, An Assessment of the Historical and Archaeological Values of BHP Land at Tourle St., Newcastle, unpublished report for BHP Newcastle, February 1996.
- Godden Mackay Logan, *Archaeological Excavation, Steel River Project: Tourle Street Site*, unpublished report for Bonhomme Craib & Associates and the NSW Heritage Council, November 2000.
- Godden Mackay Logan, Archaeological Excavation Report, Tourle Street Newcastle Historic Site, unpublished report for Bonhomme Craib & Associates, April 2000.
- Moir Landscape Architecture, *Proposed Subdivision Lot 51, DP 270249 Murray Dwyer Circuit, Steel River, Mayfield, Landscape Management Plan*, unpublished report for Steel River Pty Ltd, January 2014.
- NSW Catchment Management Authority Hunter-Central Rivers, A list of dates relevant to the change of wetland habitats at Kooragang Island and elsewhere in the lower Hunter River, www.hcr.cma.nsw.gov.au.

# PROPOSED SUBDIVISION

Lot 51, DP 270249 Murray Dwyer Circuit, Steel River, Mayfield



Prepared for:

# STEEL RIVER Pty Ltd

Revision: B - 21.01.14

Prepared by:











Moir Landscape Architecture

120 Elder Street I PO Box 81 Lambton NSW 2299 Phone(02)4957 2400 Fax (02)4957 4400 admin@moirlandscapearchitecture.com.au www.moirlandscapearchitecture.com.au

LANDSCAPE MANAGEMENT PLAN

# Contents

INTRODUCTION	p.3
1.1 Background	p.3
1.2 Purpose of the report	p.3
	10.00
THE SITE	p.4
2.1 Site Description	p.4
THE PROPOSAL	p.5
3.1 Description of the proposal	p.5
HERITAGE ASSESSMENT	p.6
4.1 Site History	p.6
4.2 Significance	p.6
	·
DISCUSSION	p.8
5.1 Existing Vegetation	p.8
5.2 Remnant Gardens	p.10
5.3 Tree Species	p.11
·	·
RECOMMENDATIONS	p.12
6.1 Recommendations	p.12
	•
TREE MANAGEMENT	p.13
7.1 Management of Retained Cook Pines	p.13
BIBLIOGRAPHY	p.14
	,
NDIX 1 Tree Protection Specification	p.15
	1.1 Background 1.2 Purpose of the report  THE SITE 2.1 Site Description  THE PROPOSAL 3.1 Description of the proposal  HERITAGE ASSESSMENT 4.1 Site History 4.2 Significance  DISCUSSION 5.1 Existing Vegetation 5.2 Remnant Gardens 5.3 Tree Species  RECOMMENDATIONS 6.1 Recommendations  TREE MANAGEMENT 7.1 Management of Retained Cook Pines  BIBLIOGRAPHY

# 1.0 Introduction

## 1.1 Background

Moir Landscape Architecture Pty Ltd have been commissioned by Steel River Pty Ltd to prepare a Landscape Management Plan that deals with the protection, enhancement and ongoing maintenance of the 'Remnant Gardens' associated with the former ownership and uses of The Site located at Murray Dwyer Circuit and afforded Local Heritage Significance.

A desktop review of the available literature, specific to the site, was undertaken in the preparation of this report. The reports collectively provide a detailed account of The Site and it's history. The historical inventory focuses primarily on the built environment and its occupancy with little reference to the natural or garden landscape. Cultivated crops and agricultural ventures undertaken by John Laurio Platt are documented however planting associated with the garden surrounding Gregson House (a later addition) receive little mention.

The report includes a summary of the key aspects of relevant reports and assessments prepared for The Site as well as local and state government legislation, Development Control Plans (DCP) and relevant standards and guidelines.

## 1.2 Purpose of the report

The purpose of report is to assess the heritage significance of the remnant garden and to provide advice on how its key values and character could be managed in the context of the proposed works.

Options available for managing the existing remaining vegetation on The Site are discussed and evaluated in this report. The remaining vegetation forms a small part of what was likely to be a more substantial landscaped garden. The fact that the majority of the species present on The Site are major environmental weeds places a number of constraints on the retention and future management of the remaining vegetation.

A balance of vegetation removal and retention would secure the best long term outcome in terms of identified heritage, cultural and environmental values and ongoing management of The Site. The report provides detailed recommendations for the retention of identified significant trees and selective removal of environmental weeds located within The Site.

# 2.0 The Site

## 2.1 Site Description

The Site for the purposes of this report focuses on the area of land formerly occupied by Gregson House, and later the Murray Dwyer Orphanage. The Site is located on a prominent rise referred to as the natural hill and located on land north west of the Industrial Drive - Tourle Street intersection and south of the Hunter River.

The area of land containing the footings of the former house and the Remnant Garden is bound by Murray Dwyer Circuit to the east and south, the CSIRO Energy Centre to the west and McIntosh Drive to the north.

Grass coverage is dense and existing trees are concentrated on land immediately north of the former house. A detailed description of the existing vegetation on The Site is provided in Section 5.0 of this report.

The land currently forms part of the Steel River Industrial development and it is proposed that the site and surrounding land be subdivided for these industrial purposes.



Figure 1. Site Locality Plan (Source: Six Maps).

# 3.0 The Proposal

# 3.1 Description of The Proposal

It is proposed to subdivide the existing lot (Lot 51 DP 27000249) into a 10 lot Torrens title industrial subdivision with any associated works and infrastructure. Easements for water, electricity, industrial services and drainage are identified on the proposed plan (See Figure 2).

The majority of the proposed lots are rectangular, with the exception of two on the inside bend of Murray Dwyer Circuit. Each lot will have frontage to Murray Dwyer Circuit and some are bounded by Tourle Street and Industrial Drive. No direct access is proposed to these classified roads.

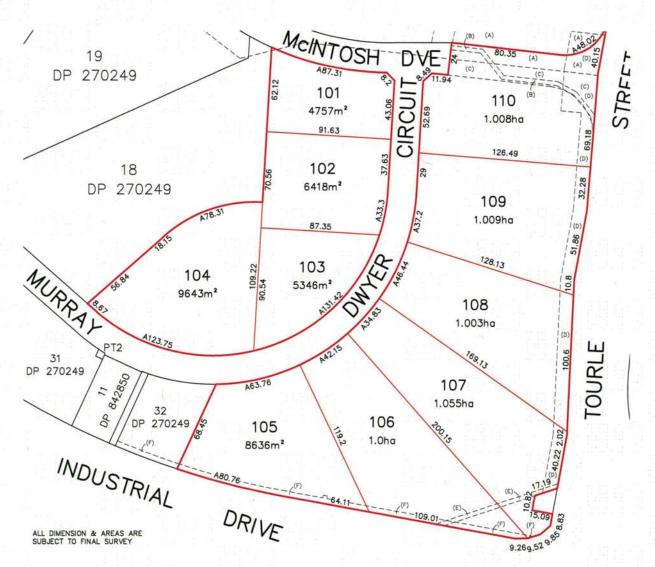


Figure 2. The Proposal (Source: Monteath and Powys).

# 4.0 Heritage Assessment

Discussion as part of this section of the report focuses on the Remnant Garden, the relationship of the existing trees to the former house and the landscape setting they form part of. Although the focus is on the Remnant Garden it is important to mention the heritage values of the property as a whole, a summary of which is provided below.

## 4.1 Site History

The historical research establishes the main characteristics of the occupants of The Site. Four major phases of occupation have been documented. These are:

- 1. John Laurio Platt's Farm 1822-1836.
- 2. The Australian Agricultural (AA) Company houses 1836-1933.
- 3. The orphanage structure 1933-1973.
- 4. BHP use 1969-Present.

According to Godden Mackay Logan (2000) European reshaping of the floodplain area (and Orphanage Hill) had already begun in around 1822 with clearing of ground for temporary buildings. In 1822 John Laurio Platt occupied the river side site for the purposes of farming and milling. In 1823 he was granted 2000 acres, including the area of the subject site. Some 30 acres of wheat were planted but, due to a shortage of labour, cultivated areas were overrun with weeds by 1825. Platt died in 1836.

In 1838 Platt's Estate was brought by the Australian Agricultural Company. In 1875 the Australian Agricultural Company erected a Superintendent's House. Bonhomme Craib and Associates (1996) states 'by August 1876 Gregson, the AA Company's Superintendent, had moved into the house which was a very comfortable one and is charmingly situated on a slight elevation overlooking the Hunter River. The house was destroyed by fire in 1901 and was rebuilt as before in 1902.

By the early twentieth century the mill paddock and river bank became a popular picnic and recreation area. It is understood that establishment of gardens likely followed Platt's Phase.

In 1993 the house and surrounding land were acquired by the Roman Catholic Diocese of Maitland who established the Murray Dwyer Orphanage which was run by the Daughters of Charity of St Vincent de Paul. By 1939 the orphanage ran a piggery, orchards and a large vegetable garden. The physical nature of the river has been modified including the filling of a section known as Platt's Channel in the 1950s.

The estate was purchased in stages by BHP between 1940 and 1969. The house was purchased by BHP in 1969 and was demolished in 1970.

# 4.0 Heritage Assessment

## 4.2 Significance

The top of the remaining natural hill (the subject of this report) retains footings of Gregson House (1865) which was later occupied by the Murray Dwyer Orphanage and more recently by BHP (Bonhomme Craib and Associates, 1996). This is believed to be the only part of the Steel River site which retains its original topography.

It is also understood that the archaeological excavations did not locate any cultural material relating to occupation of the site associated with the first European occupant of the site J.L. Platt (1822-1840).

As much of the infrastructure (the Gregson House and associated buildings) has been demolished and only the footings remain the existing vegetation and natural topography are the few remaining historical elements on The Site.

Within the historical reports there is little mention of any gardens or significant trees related to The Site or house. The 'Remnant Garden' is listed as a heritage item under State Environmental Planning Policy (Major Development 2005) - schedule 3 (Heritas, 2013).

Bonhomme Craib and Associates (1996) states 'the distinctive Cook Island Pine within the grounds of the site was placed on the National Trust Register of Significant Trees in 1991'. However this register is not a formal classification and is no longer maintained by the National Trust of Australia, NSW (Heritas 2013). The tree is primarily of historical significance due to its age, its association with the former occupancy of The Site and its location on top of the natural hill providing a landmark element for The Site.

## 5.1 Existing Vegetation

It is evident that the remaining vegetation on The Site has been left, unmanaged for an extended period of time. This has resulted in an overgrown, inaccessible thicket which forms part of the framework of what is considered to be the Remnant Garden. All major vegetation remaining is located on the northern side of the former house. All other areas appear to have been cleared and are dominated by tall, dense grasses and pioneering species such as Wattles.

Remaining vegetation on The Site varies in its size, age, condition, health and species mix. Of the species present the majority are environmental weeds, the exception being the Cook Pines.

Tree species observed as part of the Remnant Garden include:

African Olive (Olea europea ssp. cuspidata).

Bamboo (Bambusa sp.).

Cook Pine (Araucaria columnaris).

Coral Tree (Erythrina X sykessi).

Small Leaved Privet (Ligustrum sinense).


As previously mentioned the age of the vegetation is unknown. The general arrangement and species present provides clues to the reason why some of the species were planted. The African Olives and Small Leaved Privet occur in a linear formation forming a rectangular perimeter to land north of the former dwelling. Both species were historically grown as hedges. It is possible, through lack of maintenance, the hedges were left to grow into small trees. Coral Trees occur in random locations within the thicket. Bamboo is interspersed throughout and has spread widely to form dense stands.



View of existing mature Cook Pine.
 Note smaller Pine to the right.



2. View of invasive Bamboo thicket.



3. Existing Cook Pines in the context of the Remnant Garden.



4. View of overgrown Small Leaved Privet and African Olive in linear formation.

#### 5.2 Remnant Gardens

It is difficult to ascertain what exactly comprise the 'Remnant Garden'. Existing mature trees are limited to the north of the former house. Godden Mackay Logan (2000) states 'virtually nothing of the Gregson occupation survives, other than the extent subsurface building remains and possible evidence of gardens along the west side of the house'. This indicates that gardens were situated to the west of the house.

From analysis of the limited photographs available it is evident that other major trees occurred on the site. Photographs included as part of the historical reports dated indicates other mature landmark trees forming part of the landscape surrounding the house. The photographs provide evidence that the area of the site surrounding the house was well treed.

In Mrs Lanes account of the property in the 1930s she recalls 'the main gates to the property were at the (present day) Maude Street lights. Beautiful trees surrounded the dwellings' Bonhomme Craib and Associates (1996).

The mature Cook Pine now provides a landmark for The Site, however it is likely that it formed part of an assemblage of other vegetation, including other mature trees. The remaining vegetation appears to be just part of what the overall landscape surrounding the house once was.

The species present provide potential clues to broad times as to when trees might have been planted. A brief summary of the history and cultivation of the main tree species on The Site is provided below.



4. View of southern side of the Orphanage. Note what appears to be a Norfolk Island Pine in the right of the photograph. (Source: http://uonccmayfield.files.word-press.com).



4. View of southern side of the Gregson House. Note what appears to be a Bunya Pine in the far left of the photograph. (Source: http://uonccmayfield.files.word-press.com).

## 5.3 Tree species

The Cook Pine (Araucaria columnaris) is a species of conifer native to New Caledonia. It is a distinctive, narrowly conical tree to 60 metres tall. It is commonly mistaken with Norfolk Island Pine (Araucaria heterophylla), especially when young.

Several representatives of the Araucaria genus has been in cultivation in Australia from early times. There is evidence of a Norfolk Island Pine being planted in the Royal Botanic Gardens in Sydney as early as 1816. Several veteran Cook Pines, Norfolk Island Pines, Hoop Pines, and Bunya Pines (all belonging to the Araucaria genus) exist in the Newcastle-Hunter region and are commonly associated with late ninetieth and early twentieth century buildings. DOP (1990) identifies there are trends in street tree planting. Araucaria species were extensively planted between 1870 and 1900. It should be noted that this era is not definitive and did not necessarily mark a start and end to the planting of Araucarias.

African Olive was first introduced to Australian in the mid 19th Century as an ornamental and hedging plant. In the mid 1970s it was found to have major weed potential and is no longer grown commercially or available in the nursery trade. African Olive is not declared a noxious weed by Newcastle City Council however is listed in a number of Sydney Local Government Areas (LGA) as a class 4 Noxious Weed where the growth of the plant must be managed in a manner that reduces its spread. There is a strong case for African Olive to be declared a noxious weed in the Hunter Valley region (Cuneo et al 2006).

Historically, Small Leaved Privet was also widely used as a hedging plant. Like African Olive, Privet is now considered a major environmental weed and declared noxious is many LGAs. Both Coral Trees and Running Bamboo are also highly invasive and considered environmental weeds.

# 6.0 Recommendations

#### 6.1 Recommendations

In order to undertake an assessment of the heritage impact it is important to 'consider the significance of the trees and the degree to which they constitute important components of the surrounding environment' (DOP, 1990).

In the context of the landscape setting, the siting of the former house on a ridge overlooking the Hunter River and the absence of a complete garden it is unknown what the intention of the original planting scheme was.

It is important to establish if there was a reason as to why the trees were planted. It is likely the Privet and African Olive were planted as they occur in a linear formation. It is likely, as the former house formed part of a larger rural property and given the trees occur in a linear formation, that they were planted for purely functional considerations such as a hedge or a windbreak. Whether the Coral Trees or Bamboo were planted or naturalised is unknown.

The trees observed on The Site were planted at a time when little was known of their weed potential and associated negative impacts on the surrounding natural environment. African Olives, Coral Trees, Bamboo and Privet are all considered major environmental weeds and a threat to the natural heritage of the region.

Once a riverside home with views across the Hunter River, views from the vantage point are now somewhat obscured by vegetation. This reinforces the case that the privet and African Olive were originally planted as hedges which have been left unmaintained to grow into small trees.

In the absence of the dwelling and other landscape elements, such as lawn area, ornamental and productive gardens, and other significant trees it is difficult to understand and interpret the original landscape scheme, especially to the public who's views to The Site are limited to major roads such as Industrial Drive and Tourle street. It is recommended that for the above reasons, coupled with the weed status of the majority of remaining vegetation that the African Olives, Privet, Coral Trees and Bamboo be removed to facilitate the proposed subdivision and future use of The Site.

In the registration of significant trees the Cook Pine was placed in the following categories of significance:

- 1. Important contribution to the landscape / townscape; and
- 2. Historical associations or commemorative tree.

Additionally it is stated 'the tree was in the gardens of the Old Murray Dwyer Orphanage in the 1930s and was originally the site of land grant to L.T. Platt in the early 1800s.

An assessment of the impact on the aesthetic value of the tree also requires an assessment of its visibility, especially when viewed from key publicly accessible areas. The Cook Pine would be classified as having aesthetic significance as an established local landmark located on what is considered the natural hill or the only part of Platt's land which is largely unaltered by earthworks.

# 7.0 Tree Management

## 7.1 Management of retained Cook Pine

For the purposes of this assessment dimensions of the diameter at breast height (DBH at 1.4m) and the diameter of the trunk at ground level were taken. The dimensions were used to calculate the tree protection zone (TPZ) and the structural root zone (SRZ) for trees to be retained. The purpose of providing these dimensions was to establish best practice for establishing tree protection zones based on the criteria of Australian Standard 4970 (2009) 'Protection of Trees on Development Sites'.

Generally the TPZ is the area required for the viability of the tree and the SRZ is the minimum area required for tree stability. In accordance with the Standard a maximum encroachment of 10% into the TPZ is considered acceptable provided the area is offset elsewhere. There must not be any encroachment into the SRZ.

The assessment of the Cook Pine has been prepared in accordance with Section 4.10.6 and 4.10.7 of the NCC Development Control Plan (DCP 2005) and in accordance with the guidelines of The Newcastle Urban Forest Technical manual (2007). The most current Australian Standards have been utilised to determine tree protection zones to ensure successful future retention.

The veteran pine was identified as a mature Cook Pine in average health and condition. The height of the tree is approximately 30 metres. The tree has a diameter at breast height (DBH at 1.4m) of 0.9m and a diameter at ground level of 1.1m. The spread of the canopy is approximately 6m in diameter.

Measurements of the smaller Cook Pine were not taken as dense bamboo restricted access. The TPZ for the smaller pine will need to take into account the potential future mature size of the tree with allowances for development of the canopy and root system.

A tree Protection specification is included as an appendices to this report. It is recommended that an AQF Level 5 Arborist be engaged prior to sit establishment to establishment tree protection zones and monitor trees throughout the development of The Site.

# 8.0 Bibliography

## **Publications**

Cuneo, P. and Leishmen, M. (2006) African Olive (*Olea europea subsp. cuspidata*) as an environmental weed in eastern Australia - a review. Botanic Gardens Trust, Sydney.

Department of Planning (1990) Street Trees in NSW - Guidelines for Conservation and Management. Sydney, NSW.

Godden Mackay Logan (2000) Archaeological Excavation - Steel River Project, Tourle Street, Newcastle.

Godden Mackay Logan (2000) Archaeological Excavation Report - Tourle Street, Newcastle, Historic Site.

Heritas Heritage and Conservation (2013) Heritage Impact Statement - Steel River Subdivision, 3 Murray Dwyer Circuit Mayfield West, NSW.

Newcastle City Council. (2007) Urban Forest Policy and Background Paper. King St, Newcastle.

Newcastle City Council. (2005) Development Control Plan (DCP). http://www.ncc.nsw.gov.au/building\_and\_development/DCP.

Standards Australia (2009) AS 4970-2009 Australian Standard – Protection of trees on development sites. Standards Association of Australia.

# Appendix A - Tree Protection Specification

EXTRACT – AS 4970-2009 Australian Standard – Protection of trees on development sites. Standards Association of Australia.

#### 3.1 Tree Protection Zone (TPZ)

The tree protection (TPZ) zone is the principal means of protecting trees on development sites. It is a combination of root area and crown area requiring protection. It is an area isolated from construction disturbance so that the tree remains viable.

The TPZ incorporates the structural root zone (SRZ) (refer to Clause 3.3.5)

#### 3.2 Determining the TPZ

The radius of the TPZ is calculated for each tree by multiplying its DBH x 12.

TPZ = DBH x 12 (where DBH is the trunk diameter measured at 1.4m above ground).

Radius is measured from the centre of the stem at ground level.

A TPZ should not be less than 2m nor greater than 15m (except where crown protection is required). Clause 3.3 covers variations to the TPZ.

The TPZ of palms, other monocots, cycads and tree ferns should not be less than 1m outside the crown projection.

#### 3.3 Variations to the TPZ

#### 3.3.1 General

It may be possible to encroach into or make variations to the standard TPZ. Encroachment includes excavation, compacted fill and machine trenching

#### 3.3.2 Minor Encroachment

If the proposed encroachment is less than 10% of the area of the TPZ and is outside the SRZ (see Clause 3.3.5), detailed root investigations should not be required. The area lost to this encroachment should be compensated for elsewhere and contiguous with the TPZ. Variations must be made by the project arborist considering relevant factors listed in Clause 3.3.4.

#### 3.3.3 Major Encroachment

If the proposed encroachment is greater than 10% of the TPZ or inside the SRZ (see Clause 3.3.5), the project arborist must demonstrate that the tree(s) would remain viable. The area lost to this encroachment should be compensated for elsewhere and contiguous with the TPZ. This may require root investigation by non-destructive methods and consideration of relevant factors listed in Clause 3.3.4.

3.3.4 (omitted)

#### 3.3.5 Structural Root Zone

The SRZ is the area required for tree stability. A larger area is required to maintain a viable tree. The SRZ only needs to be calculated when major encroachment into a TPZ is proposed. There are many factors that affect the size of the SRZ (eg. tree height, crown area, soil type, soil moisture). The SRZ may also be influenced by natural or built structures, such as rocks and footings. An indicative SRZ radius can be determined using an equation which takes into account the trunk diameter measured immediately above the root buttress.

# Appendix 5 - Tree Protection Specification

#### **SECTION 4 TREE PROTECTION MEASURES**

#### 4.1 General

Tree protection measures include a range of activities and structures. Structures are used to identify and isolate the TPZ (refer to Section 3). These measures are identified in the arboricultural impact assessment and tree protection plan. The TPZ is a restricted area usually delineated by protective fencing (or use of an existing structure such as an existing fence or wall). It is installed prior to site establishment and retained intact until completion of the works.

Some works and activities within the TPZ may be authorized by the determining authority. These must be supervised by the project arborist. Any additional encroachment that becomes necessary as the site works progress must be reviewed by the project arborist and be acceptable to the determining authority before being carried out. Approved tree removal and pruning should be carried out before the installation of tree protection measures.

## 4.2 Activities restricted in the TPZ

Activities generally excluded from the TPZ include but are not limited to-

- (a) machine excavation including trenching;
- (b) excavation for silt fencing;
- (c) cultivation;
- (d) storage;
- (e) preparation of chemicals, including preparation of cement products;
- (f) parking of vehicles and plant;
- (g) refuelling;
- (h) dumping of waste;
- (i) wash down and cleaning of equipment;
- (j) placement of fill;
- (k) lighting of fires;
- (I) soil level changes;
- (m) temporary or permanent installation of utilities and signs, and
- (n) physical damage to the tree.

#### 4.3 Protective fencing

Fencing should be erected before any machinery or materials are brought onto the site and before the commencement of works including demolition. Once erected, protective fencing must not be removed or altered without approval by the project arborist. The TPZ should be secured to restrict access. AS 4687 specifies applicable fencing requirements. Shade cloth or similar should be attached to reduce the transport of dust, other particulate matter and liquids into the protected area. Fence posts and supports should have a diameter greater than 20 mm and be located clear of roots. Existing perimeter fencing and other structures may be suitable as part of the protective fencing.

#### 4.4 Signs


Signs identifying the TPZ should be placed around the edge of the TPZ and be visible from within the development site (refer Figure 3). The lettering on the sign should comply with AS 1319.



# Steel River Estate, Mayfield West, NSW Excavation Report

Prepared for Steel River Estate Pty Ltd

July 2017



### **DOCUMENT TRACKING**

Item	Detail		
Project Name	Steel River Estate, Excavation report		
Project Number	SYD16 5512		
Project Manager	Karyn McLeod (02) 8536 8673 Suite 1 level 1 101 Sussex Street, Sydney		
Prepared by	Karyn McLeod		
Reviewed by	Alistair Grinbergs		
Approved by	Alistair Grinbergs		
Status	DRAFT		
Version Number	1		
Last saved on	19 July 2017		

This report should be cited as 'Eco Logical Australia July 2017. Steel River Estate Archaeological Excavation Report. Prepared for Steel River Estate Pty Ltd'

#### Disclaimer

This document may only be used for the purpose for which it was commissioned and in accordance with the contract between Eco Logical Australia Pty Ltd and Steel River Estate Pty Ltd. The scope of services was defined in consultation with Steel River Estate Pty Ltd, by time and budgetary constraints imposed by the client, and the availability of reports and other data on the subject area. Changes to available information, legislation and schedules are made on an ongoing basis and readers should obtain up to date information.

Eco Logical Australia Pty Ltd accepts no liability or responsibility whatsoever for or in respect of any use of or reliance upon this report and its supporting material by any third party. Information provided is not intended to be a substitute for site specific assessment or legal advice in relation to any matter. Unauthorised use of this report in any form is prohibited.

Template 29/9/2015

# Contents

Execu	ıtive summary	. iv
1	Background	1
1.1	Introduction	1
1.2	Study area	1
1.3	Methodology	1
1.4	Authorship	2
2	Historical Overview	4
2.1	Phasing	5
2.2	Site description	6
3	Physical Evidence	8
3.1	Previous reports	8
3.2	Previous archaeological investigation	8
3.3	Archaeological potential	9
3.4	Excavation strategy	9
3.5	Excavation	9
3.5.1	Recording	10
3.6	Results	11
4	Archaeological Research Potential	15
4.1	Broad research questions	15
4.2	Site specific research questions	15
4.3	Additional information required by OEH	17
5	Conclusion	18
Refere	ences	19
Apper	ndix A – Conditions of Approval (2016/s140/36)	20
Lis	t of figures	
Figure	1 Location of the study area	2
Figure	2 Allotment subdivision and location of former Superintendent's house and part of orphanage.	3
Figure	3 Areas of levelling and impact in regard to existing archaeological remains	3
Figure	4 Superintendent Gregson's House prior to the fire in 1901 (Newcastle Library)	5

Figure 5 Superintendent Gregson's House after the fire in 1901 (Newcastle Library)5
Figure 6 Location of the area of works showing the garden and remains of the orphanage in the ground (Colliers)
Figure 7 Remains of the orphanage concrete path7
Figure 8 Bitumen and gravel surface across much of the site – former car park7
Figure 9 Bitumen surface and dumped rubbish7
Figure 10 Entrance to Murray Dwyer Circuit from the southern part of the site7
Figure 11 Road adjacent to Murray Dwyer Circuit in the eastern part of the site7
Figure 12 Removal of the gabion wall on the eastern boundary of the site for new access7
Figure 13 Location of area subject to disturbance due to clearing and levelling10
Figure 14 Removal of fill and demolition rubble from the cellar12
Figure 15 Remains of the cellar and concrete footings12
Figure 16 Some of the very few artefacts identified on the site12
Figure 17 Hand cut stone, sandstock and dry pressed bricks with cement and lime mortar12
Figure 18 Section showing stone foundation of the Superintendent's house constructed onto natural clay bedrock
Figure 19 Concrete and brick foundations and remains of the cellar of the Superintendent's house12
Figure 20 Removal of vegetation (bamboo) in the northern part of the site13
Figure 21 Removal of the bamboo and a maximum of 30cm of top soil13
Figure 22 Excavation through topsoil and bedrock for the access driveway to Murray Dwyer Circuit on the eastern boundary
Figure 23 View west at the top of the access driveway and remnant stand of bamboo13
Figure 24 View east driveway to Murray Dwyer Circuit13
Figure 25 Clean topsoil after removal of vegetation13

# **Executive summary**

This report documents the archaeological fieldwork undertaken by Eco Logical Australia (ELA) on land located within the Steel River Industrial Estate, Murray Dwyer Circuit, Mayfield West, NSW. It is proposed to subdivide part of the site into four community title lots for industrial development. The proposal includes addition of a driveway, site levelling, vegetation clearing and ground disturbance for services supply.

The entire allotment is a local heritage item listed as 'Remnant Garden' (1692), under Schedule 5 of the Newcastle Local Environment Plan (LEP) 2012. The remnant garden has been assessed as having low significance (Moir Landscape Architecture 2014, ELA 2016a) and has been mostly removed.

The site has undergone a number of phases of development and demolition associated with an early land grant and farm (1821-1836), the Australian Agricultural Company (1836-1933), a Catholic Church orphanage (1933-1973) and the BHP Refractory Service (1969-1999). These archaeological remains were not listed items and had previously been partially investigated (GML 2000). Much of the information revealed during previous archaeological work was available from historical sources. According to GML (2000:31) the level of significance afforded the excavated remains of the Superintendent's house (1875-1969) did not require the retention of any of the archaeological remains *in situ*.

The archaeological assessment and research design prepared for the study area by ELA (2016b) identified that the area of proposed impact had not been completely archaeologically investigated, and therefore there may be potential for sub-surface features and deposits to survive. The archaeological potential for the study area varied from low for the early evidence of the farm, mill and associated features and deposits, high for the remains of the AA & Co and Orphanage phases and medium for the BHP phase. If present, the archaeological resource of the study area was assessed as being of local significance for its historical, associative and research values as well as its rarity.

### Results

Archaeological monitoring of levelling, vegetation removal and construction of a driveway access to the site was undertaken as per the conditions of approval (2016/s140/36) and according to the archaeological research design and methodology (ELA 2016b).

The surviving archaeological evidence comprised of the stone and concrete foundations of the Superintendent's house and later phases of its conversion to an orphanage. The soil profile suggests the excavated area was undisturbed prior to the construction of the Superintendent's house. There was no evidence of the first farm house, mill or early occupation deposits. Occupation deposits relating to the AA Co. phase of occupation and orphanage were not located during this excavation. The almost complete removal of the former buildings in the study area and the paucity of artefacts suggests systematic and concentrated demolition and removal of materials and levelling of the site for use by BHP in the 1970s. The site does not contain any additional information about the use and development of the area. The archaeological remains still present on the site are assessed as having no significance and it is unlikely that any further significant archaeological features or deposits will be present on the site.

Little of the site now remains intact or undisturbed and there are no recommendations for the future management of the site. The site has been levelled and the overgrown garden removed, apart from the Cook Island Pine. The site has been subdivided and properties sold for industrial use.

# 1 Background

#### 1.1 Introduction

In 2016 Eco Logical Australia (ELA) prepared a statement of heritage impact and archaeological assessment for subdivision and clearing of land located within the Steel River Industrial Estate, Murray Dwyer Circuit, Mayfield West, NSW (ELA 2016a). The entire allotment is a local heritage item listed as 'Remnant Garden' (I692), under Schedule 5 of the Newcastle Local Environment Plan (LEP) 2012. The remnant garden has been assessed as having low significance (Moir Landscape Architecture 2014).

The study area was subject to a number of phases of development and demolition of buildings associated with an early farm and land grant (1822-1836), the Australian Agricultural Company (AA Co), (1836-1933), a Catholic Church orphanage (1933-1973) and the BHP Refractory Service (1969-1999). The study area had been partially investigated previously (GML 2000), however the archaeological assessment (ELA 2016b) found there was potential for additional sub-surface features and deposits to survive in less disturbed areas of the site. The integrity and ability of the site to demonstrate archaeological evidence of the development and occupation of the area may have been compromised by the impact of demolition work undertaken on the site during the twentieth century. The extent of this impact could not be precisely predicted from the available evidence. The potential archaeological resource of the study area was assessed as of local significance for its historical, associative and research values as well as its rarity.

An application for an Excavation Permit, under section 140 of the *Heritage Act 1977*, was submitted to the Heritage Division, Office of Environment and Heritage (OEH) accompanied by an Archaeological Research Design and Excavation Methodology (ELA November 2016b). The S140 application for an archaeological excavation permit was approved 16 January 2017 (Application number 2016/s140/36).

A monitoring strategy was proposed for the site which would include monitoring of the bulk excavation, levelling and removal of vegetation in the study area with provision to record any significant archaeological relics revealed during the course of that work, documentation of the program, curation of artefacts and interpretation of the results. This report presents the results of the archaeological excavation of the site.

#### 1.2 Study area

Mayfield is located in the Newcastle Local Government Area (LGA) to the north west of Newcastle CBD. The study area is located on the western side of Murray Dwyer Circuit, Mayfield between the Hunter River (south Channel) and the Pacific Highway. The site is identified as 3 Murry Dwyer Circuit, Lot 51, DP 270249 (study area).

### 1.3 Methodology

The methodology used in the preparation of this report is consistent with;

- 'Assessing Significance for Historical Archaeological Sites and 'Relics' (NSW Heritage Branch, Department of Planning 2009);
- 'Historical Archaeology Code of Practice' (NSW Heritage Office Department of Planning 2006);
- New South Wales Historical Themes' (NSW Heritage Office 2001);
- City of Sydney Local Environmental Plan 2012 and the City of Sydney Development Control Plan 2012;
- The philosophy and process of the 'Australia ICOMOS Burra Charter' 1999 (revised 2013).

All works were undertaken as per the conditions of approval (2016/s140/36) and according to the archaeological research design and methodology (ELA 2016b).

### 1.4 Authorship

This report was prepared by ELA Senior Archaeologist, Karyn McLeod (BA Hons Archaeology, University of Sydney, MA Cultural Heritage, Deakin University). The report was reviewed by ELA Senior Archaeologist Alistair Grinbergs (BA Hons Archaeology, ANU, Graduate Certificate, Environmental Law, Australian National University).



Figure 1 Location of the study area

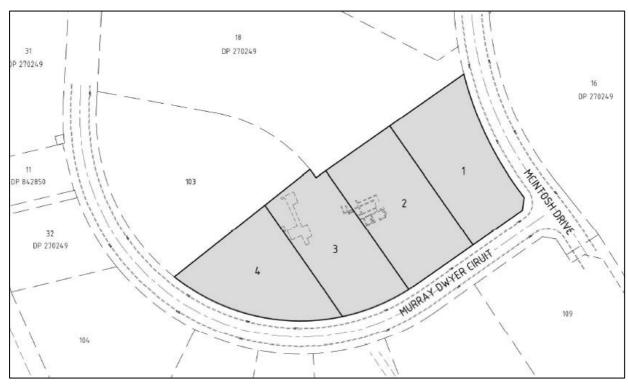


Figure 2 Allotment subdivision and location of former Superintendent's house and part of orphanage

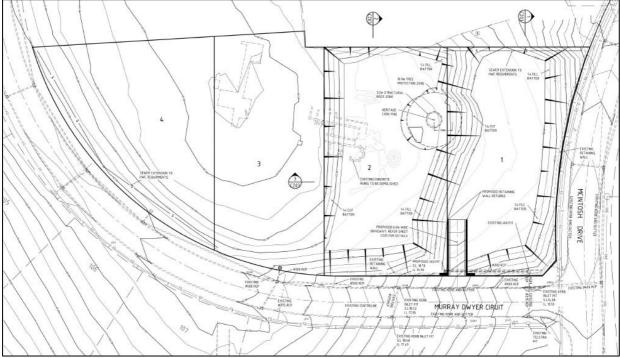


Figure 3 Areas of levelling and impact in regard to existing archaeological remains

# 2 Historical Overview

The study area is located on part of a 2,000-acre land grant to John Laurio Platt in June 1823. He had occupied the land to the north of the Newcastle settlement from 1822 when he had set up a farm and milling operation. Platt was a free settler and sought land which carried timber and with deep water frontage to facilitate shipping of the processed timber to England. The dominant tree species on the grant he selected was ironbark, and Platt named his property Ironbark Hill (Bonhomme Craib Rosen 1996:13). Platt, unlike many large land owners, was not wealthy, and could not support convicts, however the local authorities temporarily supplied him with a number of labourers and, in 1823, land was cleared, crops were planted and timber accommodation was constructed for him.

In 1824 a fire destroyed Platt's barn, containing a crop of wheat from some thirty acres, as well as poultry, pigs and livestock, however the house was saved. His second crop was unable to be harvested due to the lack of labourers and additional crops were destroyed by local Aboriginal people. Platt also built a modest sized windmill, but without the correct martials or mechanics it was not able to be completed. The mill appears to have been out of use for at least a year and had begun to deteriorate through lack of use as it was difficult to find a millwright (Bonhomme Craib Rosen 1996:16).

In 1829 Platt's property was described as comprising of dwelling house and kitchen (probably timber), a wind mill for grinding grain, a granary and barn, store house and dairy, stable and sheds, two and a quarter miles of fencing, 250 acres of cleared land, two horses and 170 head of cattle (Bonhomme Craib Rosen 1996:17). It is also likely that there was accommodation for the men employed there.

Coal was being mined on Platt's land in 1829, the windmill was back in use and Platt appeared to be in a position to prosper. However, a serious of misfortunes including the loss of staff, theft and the death of two sons resulted in discussions with Col. Dumaresq of the Australian Agricultural Company (AA Co) for the sale of the property. Platt died in May 1836, aged 54 and his son Frederick finalised the sale in 1838, at which time a number of tenants occupied the land (GML 2000b:1). The land appears to have been more valuable for its agricultural resourced than its minerals and in 1840 Platt's farm was leased on a yearly basis with the AA Co reserving land for its own use (Bonhomme Craib Rosen 1996:23).

The AA Co was formed 'for the cultivation and improvement of waste lands in the colony of New South Wales, with its primary interest being the production of fine wool. In addition, the AA & Co received a two thousand acre grant at Newcastle and control of the government coal mines. The company commenced mining in 1831. AA Co were keen to purchase Platt's land as the quality of the coal was excellent and the vein was close to the surface (Bonhomme Craib Rosen 1996:23).

The part of the property on the top of the hill was not mined and remained tenanted. The mill was still standing in 1854, a dairy was functioning and a number of sheds were present, however other buildings were dilapidated. It is not known where on the 2000 acre property the original house stood, but there is suggestion that it was on a high point to the north of the road to Maitland (Bonhomme Craib Rosen 1996:25).

In 1875 the AA Co. constructed their Superintendent's house on top of the hill built of brick with sandstone foundations and shingled roof. The stone was reportedly sourced from the property. A number of outbuildings were also constructed including coach house, a slab workman's cottage, stables, cart house and a coal house. In August 1876, Superintendent Gregson moved into the house which overlooked the Hunter River. The house was destroyed by fire in 1901, however by late 1902 a new largely similar structure was completed (Bonhomme Craib Rosen 1996:26). The house was surrounded by gardens and the mill paddock to the east of the house was well known to local residents as an area for picnics and

other outings. It appears that the mill was no longer standing at this time. There is also no mention of Platts house or outbuildings.



Figure 4 Superintendent Gregson's House prior to the fire in 1901 (Newcastle Library)



Figure 5 Superintendent Gregson's House after the fire in 1901 (Newcastle Library)

In 1933 the AA Co. Superintendent's house and surrounding 43 acres were acquired by the Bishop of Maitland for use as a boy's orphanage. The surrounding land was also used for training the boys in farming practices and included a piggery, dairy and beef cattle, an orchard and vegetable gardens. Three years later, the building was extended and a second wing added in 1938 described as a two-storey brick building with concrete foundations. A school was located in the old stables and was attended by local boys as well as the orphans. There was also a caretaker's cottage behind the house (Bonhomme Craib Rosen 1996:30).

BHP purchased 11 acres of the orphanage land in 1940 and during World War II, the orphanage was evacuated for use by the Army. The orphanage reopened in 1946. In 1950 BHP acquired a further 257 acres of the AA Co land and an additional accommodation wing was added to the orphanage to accommodate 30 additional boys from England, bringing to total to 100. In 1969 BHP acquired the remaining 25 acres of the orphanage land and filled in the eastern part of Platt's Channel. The boys were relocated and the AA Co. dwelling was demolished in 1970. The remaining orphanage buildings on the site were in use by BHP Refractory Service up until the 1990s (Bonhomme Craib Rosen 1996:32). The 1950s brick wing was still being used in 1996 and was demolished sometime before 1999.

GML carried out archaeological excavations in two phases during 1999 and 2000 to expose the full extent of the AA Co. residence and record associated structures. The excavations exposed the sandstone foundations of the AA Co residence, which had been cut to the lowest course, and associated structures including a stable and two above ground water closets.

### 2.1 Phasing

- Phase 1 Farm, house, mill and outbuildings 1822-1870
- Phase 2 AA Co Superintendent's residence and garden 1875-1933
- Phase 3 Orphanage, multiple buildings 1933 -1969
- Phase 4 BHP ownership and major demolition works 1969 to present

### 2.2 Site description

The study area is located within an industrial context bounded by Macintosh Drive to the north and Murray Dwyer circuit to the east and south. The study area is located on the eastern edge of Steel River Industrial Estate and is the last of the land within the precinct to be subdivided for sale. The siting of the former Superintendent's house is on top of a hill originally overlooking the Hunter River. The land slopes down to the north and east and significant areas of river foreshore have been reclaimed.

There are no extant historical structures standing within the study area. The remains of the Superintendent's house and outbuilding foundations had been severely truncated by later additions for the orphanage and the demolition process (GML 2000:5). Significant land use disturbance is noted across much of the of the study area west of Murray Dwyer Circuit in the form of a gravel and bitumen surface which reflects the BHP operations between 1969 and 1999. The construction of Murray Dwyer Circuit resulted in the addition of a gabion retaining wall around the eastern and northern boundaries of the study area.

Visible ground surface fabric includes various concrete slabs, flat gravel car parking areas, asphalt roads, and remnant brick foundations that are likely to date to the orphanage extensions and the later use of the site by BHP (Figure 6 & 7). Sandstone foundations relating to the Superintendent's house (1875 - 1933) are also visible on the site. The remnant in-ground fabric of the Superintendent's house had been thoroughly investigated by archaeological excavation (GML 2000) and back filled.

The remnants of a garden is evident to the north of the sandstone foundations in the form of plantings of African Olive, Bamboo, Coral Tree and Small Leaved Privet. A 30-meter-high Cook Island Pine, in average health and condition, exists in the midst of the 'garden' along with two seedling pines. These are associated with the AA Co. period and planted around 1875 in association with the construction of the house. The remaining vegetation on the site has been left unmanaged for an extended period of time, resulting in an overgrown, inaccessible thicket (Moir Landscape Architects 2014:8). The remainder of the study area is cleared and contains tall, dense grasses or hard surfaces. The study area is predominantly disturbed and impacted by numerous phases of building and development.



Figure 6 Location of the area of works showing the garden and remains of the orphanage in the ground (Colliers)



Figure 7 Remains of the orphanage concrete path



Figure 8 Bitumen and gravel surface across much of the site – former car park



Figure 9 Bitumen surface and dumped rubbish



Figure 10 Entrance to Murray Dwyer Circuit from the southern part of the site



Figure 11 Road adjacent to Murray Dwyer Circuit in the eastern part of the site



Figure 12 Removal of the gabion wall on the eastern boundary of the site for new access

# 3 Physical Evidence

### 3.1 Previous reports

- Bonhomme Craib and Associates and Sue Rosen 1996 Assessment of Historical and Archaeological Values, BHP land at Tourle Street Newcastle for BHP NSW
- Theresa Bonhomme 1996, Archaeological Survey for Aboriginal Sites at Tourle Street, Newcastle for BHP NSW
- Godden Mackay Logan 2000, *Archaeological Excavation Report, Tourle Street, Newcastle*, prepared for Bonhomme Craib and Associates
- Heritas 2014, Steele River Subdivision, 3 Murray Dwyer Crescent, Heritage Impact Statement, prepared for Monteath & Powys
- Moir Landscape Architects 2014, Proposed Subdivision, Murray Dwyer Circuit, Mayfield, prepared for Baudinet Group
- ELA 2016 Steel River Estate, Mayfield, Statement of Heritage Impact, prepared for Baudinet Group
- ELA 2016 Steel River Estate, Mayfield, Archaeological Assessment and Research Design, prepared for Baudinet Group.

### 3.2 Previous archaeological investigation

In 1999 GML undertook archaeological test excavation prior to redevelopment of the Steel River site at Tourle Street, Newcastle. Murray Dwyer Circuit had not been constructed at that time. The excavation exposed the remains of the AA Co Superintendent's house, but did not locate cultural material relating to occupation of the site during or prior to that period. Subsequent excavation in 2000 fully exposed the known remains of the Superintendent's house and recorded ancillary structures. Excavation work compromised a mixture of open area excavation and sampling trenches to achieve this (GML 2000).

The foundations of the Superintendent's house and stable, with one exception, had been cut down to the bottom course of the footings. Only pre-existing soil remnants were found within the main building. A cellar was located under the rear of the house, built of brick, cement mortar and cement rendered. The remains of a timber stair entry to the cellar was also present. A pair of privies adjoining the stable were found to have been above ground water closets without cesspits and therefore held no artefacts. The front of the main house exhibited cement foundations in the location of the bay window and the front steps. It is possible that the cellar and the front of the house were remodelled/rebuilt as a result of the fire in 1901.

Because of the extent of the disturbance resulting from demolition, the excavations identified no associated occupational deposits from any phase of occuation. It was noted that the soil deposits under the house and within the interior of the foundations were natural and undisturbed and therefore no structural or artefact remains belonging to the Platt period were identified (GML 2000:31).

The archaeological significance of the remains of the house was assessed as low to medium (GML 2000:31). Much of the information revealed during the archaeological work was available from historical sources. This level of significance does not require the retention of any of the archaeological remains in situ. GML stated that total removal of all surviving fabric was consistent with the established significance of the site (GML 2000:31).

### 3.3 Archaeological potential

The archaeological assessment (ELA 2016) concluded that;

- Archaeological features and deposits associated with phase 1 (1822-1870) farming and
  occupation could include below ground structural evidence such as footings of the farm house,
  mill footings, cess pits, well and rubbish dumps. It is unknown where the original farm buildings
  were located and widespread disturbance of the study area suggests that the archaeological
  potential for the survival of relics associated with phase 1 is low.
- The potential for archaeological features and deposits associated with the phase 2 (1875-1933)
  AA Co Superintendent's house and garden is medium to high. The sandstone footings and exotic
  plantings are still present on the site. Due to previous archaeological excavation, the presence of
  additional below ground features including cess pits, well and rubbish dumps and the foundations
  of associated out buildings is low.
- The potential for archaeological features and deposits associated with Phase 3 (1933 -1969)
   Orphanage use is high. The footings of additional wings, concrete and bitumen surfaces, and
   exotic plantings are still present on the site. Evidence for changes over time, services and the
   location of temporary or undocumented structures may also be present.
- The potential for archaeological features and deposits associated with Phase 4 (1969 to present) BHP occupation includes demolition of a few buildings, the reuse of others and widespread levelling for the use as a car park. Archaeological evidence for this phase is medium to high.

The integrity of the archaeological resource across the site was envisaged to have been compromised by the impact of a number of phases of demolition and later levelling as use for the BHP car park post 1969.

The site was not expected to contain Aboriginal cultural objects as the clearing and levelling of the land prior to the construction of the Superintendent's house and the orphanage is likely to have removed such items.

#### 3.4 Excavation strategy

The project aim was to undertake an archaeological monitoring of the bulk excavation of the site to confirm its archaeological potential and to record any significant archaeological relics revealed during the course of that work.

#### 3.5 Excavation

- A heritage induction was conducted on site with the contractors before excavation work commenced.
- The archaeological monitoring program was directed by ELA Senior Archaeologist Karyn McLeod
  and assisted by ELA Senior Archaeologist Lyndon Patterson. The archaeologists were present
  on the site during mechanical disturbance of the site and remained until satisfied that excavation
  could proceed without further archaeological input.
- Mechanical excavation was undertaken around the foundations of the Superintendents' house and garden to remove stone, brick and vegetation.
- It was intended that hand excavation would be used for detailed work and exposure of unexcavated archaeological structural remains and deposits, however none were uncovered.

### 3.5.1 Recording

- Where possible or appropriate, artefacts and significant soil units or contexts identified during monitoring were recorded, described and photographed by the archaeologist.
- A photographic record was completed.
- No features were considered substantial or significant enough to have detailed archaeological scale plans and sections drawn.
- Context sheets were used for recording purposes. Site phasing was completed for contexts where possible.
- Measurements were not made nor were levels taken as no significant features were identified.
- No significant occupation deposits were present and therefore none were collected. No artefacts were catalogued or reported on.
- This report has been prepared to address the results of the archaeological program and response to the research questions.



Figure 13 Location of area subject to disturbance due to clearing and levelling

#### 3.6 Results

The purpose of the excavation was to monitor the levelling and clearing of structural remains and vegetation in order to subdivide the property for industrial use. All above ground structural material had been removed in the past, however multiple hard surfaces and foundations of a number of buildings were still present. The remains of the Superintendent's house, stable and privies had been archaeologically excavated, recorded and backfilled in 2000 (GML 2000).

An area of approximately 96m x 85m was subject to levelling or ground clearance. The soil horizon comprised of a dark brown/grey sandy loam topsoil up to 400mm in depth that graded into a light brown silty sand approximately 200mm deep overlying mottled orange sandstone bedrock. The topsoil around the foundations of the house was disturbed due to previous excavation and was not as deep as that to the north and east, suggesting the topsoil had been, at least partially, stripped from the top of the hill. Bedrock was encountered 500-600mm below the surface across the site.

Removal of the foundations of the Superintendent's house began at the northern façade (front) of the building and here the foundations were observed to be non-reinforced concrete comprising of cement and river pebbles, poured into trenches without the use of formwork. Concrete foundations were also present at the rear of the house in the location of the cellar. The concrete foundations were 600mm deep and 350mm wide and cut directly into natural undisturbed soils. These foundations are likely to date to the post fire rebuilding of the house in 1901.

The stone foundations of the Superintendent's house were not bonded and there was no evidence of damp coursing. It is likely that such evidence may have been present in the upper courses which had been removed. The surviving base course stone foundations of the Superintendent's house were cut into the topsoil and were bedded directly onto the silty sand that overlies bedrock, cutting the upper topsoil deposit.

The brick cellar was still *in situ* comprising of predominantly machine made brick bonded and rendered with cement. It also appeared that the cellar may have been modified during the post fire phase of construction with one wall directly butting up to the concrete foundations. No previously unexcavated structural features or occupation deposits were identified during the levelling works. Levelling of the site did not require the removal of all previously excavated structural material and some foundations and parts of the cellar remain in the ground.

Clearance of the vegetation comprised of mechanical scraping of the ground with a toothed bucket up to a depth of approximately 200mm-300mm to remove above and below ground trunks, roots and rhizomes. The majority of the northern part of the site was overgrown with bamboo and African Olive which was removed and placed in piles around the site. The soil profile was the same as that surrounding the Superintendent's house with around 400mm of dark brown topsoil overlying light brown silty sand. No structural features or occupation deposits were identified during the vegetation removal works. There was no evidence of former paths or garden edging.

Excavation of the driveway access to and from Murry Dwyer Circuit on the eastern boundary of the site was undertaken mechanically and measured approximately 8m wide and 24m in length and a maximum of 1.5m in depth. Excavation of the driveway required the removal of a gabion wall on the eastern boundary of the site that acted as a retaining wall when the Murray Dwyer Circuit was constructed cutting into the slope. The soil profile was the same as that across the rest of the site and appeared undisturbed apart from approximately 2m of fill behind the gabion wall. No structural features or occupation deposits were identified during the excavation of the driveway.

Despite the volume of soil removed, the site was completely devoid of structural features and occupation deposits. Around 12 reasonably undiagnostic ceramic pieces and bottle glass were recovered from the entire site. Overall the northern and eastern part of the site appeared to be reasonably undisturbed.



Figure 14 Removal of fill and demolition rubble from the cellar



Figure 15 Remains of the cellar and concrete footings



Figure 16 Some of the very few artefacts identified on the site



Figure 17 Hand cut stone, sandstock and dry pressed bricks with cement and lime mortar



Figure 18 Section showing stone foundation of the Superintendent's house constructed onto natural clay bedrock



Figure 19 Concrete and brick foundations and remains of the cellar of the Superintendent's house



Figure 20 Removal of vegetation (bamboo) in the northern part of the site



Figure 21 Removal of the bamboo and a maximum of 30cm of top soil



Figure 22 Excavation through topsoil and bedrock for the access driveway to Murray Dwyer Circuit on the eastern boundary



Figure 23 View west at the top of the access driveway and remnant stand of bamboo



Figure 24 View east driveway to Murray Dwyer Circuit



Figure 25 Clean topsoil after removal of vegetation

The central part of the site contained the Superintendents house and later phases of the orphanage and was disturbed up to 60cm below current ground level due to the foundations of the various buildings. The southern part of the site was not investigated, but has previously been subject to disturbance due to levelling for roads and a car park.

Building material stockpiled on the site belonging to the demolished structures, demonstrates that sandstock brick and lime mortar were probably the main materials used for the construction of the Superintendent's house and the later phases of building, post 1900, was undertaken using machine made bricks and cement mortar.

# 4 Archaeological Research Potential

Archaeological research potential is the ability of archaeological evidence, through analysis and interpretation, to provide information about a site that could not be derived from any other source and which contributes to the archaeological significance of that site and its 'relics' (Heritage Branch, Department of Planning 2009:11).

Archaeological Research Potential attempts to consider the importance of archaeological remains and how the archaeological resource can contribute knowledge through archaeological methodology.

### 4.1 Broad research questions

One of the main objectives of the archaeological investigation was to recover information from that site that is not available through any other source. The following questions were posed in the research design.

What is the extent of the surviving archaeological evidence?

The archaeological resource in the area excavated was is limited to the previously excavated foundations of the Superintendent's house on the top of the hill approximately in the centre of the study area and the overgrown garden to the north.

What is the nature of extant archaeological features?

The surviving archaeological evidence comprised of the stone and concrete foundations of the Superintendent's house and later phases of its conversion to an orphanage. The soil profile was consistent across the study area and appeared undisturbed by activities predating the construction of the house in 1875. No evidence of paths or garden structures was uncovered during vegetation removal and no other structures, features or deposits from any phase of site occupation was uncovered in the area excavated.

· What is the date of the identified elements?

The Superintendent's house and garden date from 1875 and additions to the house are likely to postdate the fire of 1901. The garden also dates from 1875.

· What physical evidence of former activities survives on the site?

There was no evidence of former activities in the study area.

• What can the material culture contribute to our knowledge about this site or other sites?

There is no surviving material culture remaining on the site apart from the partial remains of the Superintendent's house. No occupation deposits, rubbish pits or cess pits were uncovered.

### 4.2 Site specific research questions

A number of site specific questions were devised which are related to the research themes and can provide more precise understanding of the nature of the archaeological resource that survives on the site.

 Is there evidence of the earliest phases of land clearance and agricultural activities discernible in the archaeological resource? The soil profile suggests the excavated area was undisturbed prior to the construction of the Superintendent's house. Documentary evidence suggests that the earliest house in the area was constructed of timber and that a nearby barn had been burnt. The loam topsoil and underlying silty sand contained no evidence of buried or remnant timber structures or burning. It seems most likely that if any earlier structures were located on the top of the hill or in the location of the garden prior to the construction of the Superintendent's house, they would have been removed to facilitate the building and planting program. Below ground features, such as rubbish pits and cess pits, could have survived the demolition process, but none were uncovered during the excavation works.

• Is there evidence of the location of the first farm house, mill and occupation deposits associated with them?

There was no evidence for the location of the first farm house, mill and occupation deposits associated with them.

• Is there any evidence of additional structures, for example, out houses, sheds, paths, rubbish dumps, wells, fencing, services etc that have not been previously documented for any historical phase?

It is not known where the first farm house was located in the original 2000 acre land grant. The Superintendent's phase of occupation was limited to the central and northern parts of the site, some of which had previously been excavated. Excavation did not uncover any evidence of additional structures, paths, rubbish dumps, wells, fencing or services from any historical phase.

 Are occupation deposits associated with the Superintends' occupation of the site present? Previous excavation failed to locate such a resource.

Occupation deposits associated with the Superintends' occupation of the site were not located during the previous excavation in 2000 and were not located during this phase of excavation.

Is there evidence of specific activities or specific people on the site?

There was no evidence of specific activities or specific people on the site uncovered during excavation.

Is there evidence of status or standard of living?

There was no evidence of status or standard of living apart from the scale and size of the Superintendent's house, which appeared to be quite grand for the period. It appears that the AA Co. Superintendent was held in high regard, having a large house and garden in a commanding position at his disposal.

 Do the remains of any historical phase of building exhibit evidence of alteration or additions?

The Superintendent's house contained several sections of concrete foundations that are likely to post-date the fire in 1901 when the house was rebuilt. The cellar may also date to this phase as the bricks are bonded with cement not lime mortar.

Does the archaeological resource confirm the assessment of local significance?

The archaeological resource has been re assessed as having no significance.

• Does the site contain information not predicted by the archaeological assessment about the use and development of the site?

The site does not contain any additional information about the use and development of the area.

### What is the extent of the disturbance across the site? Is it consistent or are areas less disturbed?

The area around the Superintendent's house is heavily disturbed due to the demolition process and previous archaeological excavation. The northern and eastern part of the study area appear to be relatively undisturbed apart from a few meters around the existing retaining walls to Murray Dwyer Circuit and McIntosh Drive. The southern part of the site appears to be the most disturbed with carpark and other hard surfaces, concrete slabs and building foundations still in place.

### 4.3 Additional information required by OEH

# 1) The estimated total cost of the archaeological investigations (both in the field and laboratory), including GST;

The archaeological investigations including archaeological assessment, field work and reporting is estimated to be \$20,000.

### 2) The estimated total cost of the development/redevelopment, including GST;

The estimated cost of development is \$150k + GST for developing stage 1 only (land clearance and subdivision).

# 3) Whether this project creates new long term jobs (for example through providing a new service or facility);

The land is being subdivided only. It is likely that the purchasers of land will build warehouses that will create jobs.

### 4) If this project creates new long term jobs, how many?

No.

# 4) How many construction and professional workers will be engaged on this project during the life of the project?

One head civil contractor had been engaged to undertake all works. We do not have any information about how many workers will be on site however it is unlikely to be more than five.

# 5 Conclusion

Archaeological monitoring of levelling, vegetation removal and construction of a driveway access to the site was undertaken as per the conditions of approval (2016/s140/36) and according to the archaeological research design and methodology (ELA 2016b).

The surviving archaeological evidence comprised of the stone and concrete foundations of the Superintendent's house and later phases of its conversion to an orphanage. The soil profile suggests the excavated area was undisturbed prior to the construction of the Superintendent's house. There was no evidence for the location of the first farm house, mill and occupation deposits associated with them. Occupation deposits relating to the AA Co. phase of occupation or orphanage were not located during this excavation. The almost complete removal of the former buildings in the study area and the paucity of artefacts suggests systematic and concentrated demolition and removal of materials and levelling of the site for use by BHP in the 1970s. The site does not contain any additional information about the use and development of the area. The archaeological remains still present on the site are assessed as having no significance and it is unlikely that any further significant archaeological features or deposits will be present on the site.

Little information was gained that could contribute to the community's understanding of the history and development of the site from the earliest land grant to the present time. Little of the site now remains intact or undisturbed and as it is not considered to be significant, there are no recommendations for the future management of the site.

The limited archaeological resource did not warrant an open day, production of brochures or publicly disseminated information. A copy of this report will be offered to the or archives of the Newcastle City Council Library local history collection.

The site has been levelled and the overgrown garden removed apart from the Cook Island Pine. The site has been subdivided and properties sold for industrial use.

# References

Australia ICOMOS Burra Charter 1999- http://australia.icomos.org/publications/charters/

Bonhomme, T 1996, Archaeological Survey for Aboriginal Sites at Tourle Street, Newcastle for BHP NSW

Bonhomme Craib & Associates/Sue Rosen Pty Ltd 1997 *Historical Assessment of BHP Land at Tourle Street, Newcastle* prepared for BHP Newcastle

ELA 2016a Steel River Estate, Mayfield, Statement of Heritage Impact, for Baudinet Group

ELA 2016b Steel River Estate, Mayfield, Archaeological Assessment and Research Deisign for Baudinet Group

Environmental Planning and Assessment Act 1979 (NSW)

http://www.legislation.nsw.gov.au/xref/inforce/?xref=Type%3Dact%20AND%20Year%3D1979%20AND%20no%3D203&nohits=y

GML 2000a, *Archaeological Excavation Report, Tourle Street Newcastle,* prepared for Bonhomme Craib & Associates April 2000

GML 2000b, *Archaeological Excavation Report, Tourle Street Newcastle,* prepared for Bonhomme Craib & Associates November 2000

Heritage Act NSW 1977

http://www.legislation.nsw.gov.au/maintop/view/inforce/act+136+1977+cd+0+N

Heritas 2014, Steel River Subdivision Heritage Impact Statement prepared for Steel River Pty Ltd

Moir Landscape Architecture January 2014, *Proposed Subdivision Lot 51, DP 270249 Murray Dwyer Circuit, Steel River, Mayfield, Landscape Management Plan,* prepared for Steel River Pty Ltd,.

Newcastle History and Heritage www.newcastle.nsw.gov.au/Library/Heritage-History

Newcastle LEP

http://www.legislation.nsw.gov.au/#/view/EPI/2012/255

Office of Environment and Heritage 2002. *Statement of Heritage Impact guidelines*. http://www.environment.nsw.gov.au/resources/heritagebranch/heritage/hmstatementsofhi.pdf

# Appendix A – Conditions of Approval (2016/s140/36)

Condition	Discussion
01. All works shall be in accordance with the approved research design and methodology prepared by Ecological Australia, dated November 2016, and Revised Steel River Estate, Mayfield West, NSW Archaeological Assessment and Research Design, prepared by Ecological Australia, dated December 2016.	Complies
02. This permit covers recording and removal of locally significant relics, only. Relics of State heritage significance relating to the use of the site from 1800 to 1839 cannot be removed.	No state significant relics were uncovered or removed.
03. This archaeological approval is valid for five (5) years from the date of approval. Requests for extensions beyond this time must be made in writing prior to expiry of the permit.	No extension is required.
04.A minimum of two weeks prior to the commencement of excavation works the Heritage Division must be provided with mapping showing the correct Lot divisions and impact areas for the project.	Provided 03/06/17 and 07/07/17
05. The Heritage Council of NSW or its delegate must be informed of the commencement and completion of the archaeological program at least 5 days prior to the commencement and within 5 days of the completion of work on site. The Heritage Council and staff of the Heritage Division, Office of Environment & Heritage authorised under section 148(1) of the <i>Heritage Act, 1977</i> , reserve the right to inspect the site and records at all times and to access any relics recovered from the site.	The Heritage Division, Office of Environment & Heritage was informed of the commencement and completion of the archaeological program at least 5 days prior to the commencement and within 5 days of the completion of work on site. No staff visited the site.
06. The Applicant must ensure that if substantial intact archaeological deposits and/or State significant relics not identified in 'Steel River Estate, Mayfield West, NSW Archaeological Assessment and Research Design', prepared by Ecological Australia, dated November 2016, are discovered, work must cease in the affected area(s) and the Heritage Council of NSW must be notified. Additional assessment and approval may be required prior to works continuing in the affected area(s) based on the nature of the discovery.	No substantial intact archaeological deposits and/or State significant relics were identified. Additional assessment and approval was not required.

07. Should any Aboriginal objects be uncovered by the work, excavation or disturbance of the area is to stop immediately and the Office of Environment & Heritage (Enviroline 131 555) is to be notified in accordance with Section 89A of the *National Parks and Wildlife Act, 1974* (NPW Act). Aboriginal objects in NSW are protected under the NPW Act. Unless the objects are subject to a valid Aboriginal Heritage Impact Permit, work must not recommence until approval to do so has been provided by the Office of Environment & Heritage.

No Aboriginal objects were uncovered by the work nor were any Aboriginal objects expected to be uncovered.

08. The Heritage Council of NSW must approve any substantial deviations from the approved research design outlined in Steel River Estate, Mayfield West, NSW Archaeological Assessment and Research Design, prepared by Ecological Australia, dated November 2016, including extent and techniques of excavations, as an application for the variation or revocation of a permit under section 144 of the *Heritage Act*, 1977.

There were no deviations from the approved research design.

09. The Applicant must ensure that the approved Primary Excavation Director Karyn McLeod and Secondary Director Mr Lyndon Patterson nominated in the section 140 application 2016/s140/36, is present at the site supervising all archaeological fieldwork activity likely to expose significant relics.

Excavation Director and Secondary Excavation Director were present at the site supervising all archaeological fieldwork activity likely to expose significant relics.

10. The Applicant must ensure that the approved Primary and Secondary Excavation Director nominated in the section 140 application 2016/s140/36, Ms Karyn McLeod and Mr Lyndon Patterson, takes adequate steps to record in detail relics, structures and features discovered on the site during the archaeological works in accordance with current best practice. This work must be undertaken in accordance with relevant Heritage Council guidelines.

The Primary and Secondary Excavation Directors took adequate steps to record what little archaeological features were discovered on the site This work was undertaken in accordance with relevant Heritage Council guidelines.

11. The Applicant must ensure that the nominated Excavation Directors brief all personnel involved in the project about the requirements of the NSW *Heritage Act, 1977* in relation to the proposed archaeological program. This briefing should be undertaken prior to the commencement of on-site excavation works.

The Excavation Directors briefed all personnel involved in the project prior to the commencement of on-site excavation works and provided detailed heritage induction sheets which remained on site for reference.

12. The Applicant must ensure that the nominated Excavation Director and the excavation team is given adequate resources to allow full and detailed recording to be undertaken to the satisfaction of the Heritage Council.

The Excavation Director was given adequate resources to allow full recording to be undertaken.

13. The Applicant must ensure that the site under archaeological investigation is made

The site under archaeological investigation is made secure. No

secure and that the unexcavated artefacts, unexcavated artefacts, structures or structures and features are not subject to features were present on the site and deterioration, damage, destruction or theft therefore not subject to deterioration, during fieldwork. damage, destruction or theft during fieldwork. 14. The Applicant is responsible for the safe-No artefacts were found in situ and keeping of all relics recovered from the site. therefore no relics were recovered from the site. 15. The Applicant must ensure that the No relics were recovered from the site approved Primary Excavation Director or an and therefore artefact cleaning and appropriate specialist, cleans, stabilises, labels, cataloguing was not undertaken. analyses, catalogues and stores any artefacts recovered from the site in a way that allows them to be retrieved according to both type and provenance. 16. The Applicant must ensure that a summary A summary of the results of the field of the results of the field work, up to 500 words work, was prepared by the Excavation in length, prepared by the approved Primary Director and submitted to the Heritage Excavation Director nominated in the section Council of NSW for approval within one 140 form, Ms Karyn McLeod, is submitted to the (1) month of completion of Heritage Council of NSW for approval within one archaeological field work.date. (1) month of completion of archaeological field Provided 19/07/17 work. This information is required in accordance with section 146(b) of the Heritage Act, 1977. 17. The Applicant must ensure that a final This report has been written by the excavation report is written by the approved approved Primary Excavation Director Primary Excavation Director nominated in the within one (1) year of the completion of section 140 application 2016/s140/36 Ms Karyn the field based archaeological activity. McLeod, to publication standard, within one (1) year of the completion of the field based archaeological activity unless an extension of time or other variation is approved by the Heritage Council of NSW in accordance with section 144 of the Heritage Act, 1977. 18. The Applicant must ensure that one (1) One electronic copy and two printed electronic copy of the final excavation report is copies of this report have been submitted on CD to the Heritage Council of submitted to the Heritage Council of NSW together with two (2) printed copies of the NSW. final excavation report. These reports are In addition, a copy has been lodged required in accordance with section 146(b) of with the Newcastle Local history Library the Heritage Act, 1977. The Applicant must also digital resources (including reports, ensure that further copies are lodged with the context and artefact data, scanned field local library and/or another appropriate local notes, other datasets and repository in the area in which the site is located. documentation) has been lodged with It is also required that all digital resources University of York online and open-(including reports, context and artefact data, access repository scanned field notes, other datasets and documentation) should be lodged with a sustainable, online and open-access repository.









#### **HEAD OFFICE**

Suite 2, Level 3 668-672 Old Princes Highway Sutherland NSW 2232 T 02 8536 8600 F 02 9542 5622

### **CANBERRA**

Level 2 11 London Circuit Canberra ACT 2601 T 02 6103 0145 F 02 9542 5622

### **COFFS HARBOUR**

35 Orlando Street Coffs Harbour Jetty NSW 2450 T 02 6651 5484 F 02 6651 6890

### **PERTH**

Suite 1 & 2 49 Ord Street West Perth WA 6005 T 08 9227 1070 F 02 9542 5622

#### **DARWIN**

16/56 Marina Boulevard Cullen Bay NT 0820 T 08 8989 5601 F 08 8941 1220

#### SYDNEY

Suite 1, Level 1 101 Sussex Street Sydney NSW 2000 T 02 8536 8650 F 02 9542 5622

### **NEWCASTLE**

Suites 28 & 29, Level 7 19 Bolton Street Newcastle NSW 2300 T 02 4910 0125 F 02 9542 5622

### **ARMIDALE**

92 Taylor Street Armidale NSW 2350 T 02 8081 2685 F 02 9542 5622

### **WOLLONGONG**

Suite 204, Level 2 62 Moore Street Austinmer NSW 2515 T 02 4201 2200 F 02 9542 5622

### **BRISBANE**

Suite 1, Level 3 471 Adelaide Street Brisbane QLD 4000 T 07 3503 7192 F 07 3854 0310

#### **HUSKISSON**

Unit 1, 51 Owen Street Huskisson NSW 2540 T 02 4201 2264 F 02 9542 5622

### **NAROOMA**

5/20 Canty Street Narooma NSW 2546 T 02 4302 1266 F 02 9542 5622

### MUDGEE

Unit 1, Level 1 79 Market Street Mudgee NSW 2850 T 02 4302 1234 F 02 6372 9230

### **GOSFORD**

Suite 5, Baker One 1-5 Baker Street Gosford NSW 2250 T 02 4302 1221 F 02 9542 5622

### **ADELAIDE**

2, 70 Pirie Street Adelaide SA 5000 T 08 8470 6650 F 02 9542 5622

1300 646 131 www.ecoaus.com.au Appendix M: Plan of Subdivision of Lot 51 DP270249, Registered 21.09.2017 & Plan of Subdivision of Lot 105 DP270249, Registered 2.03.2018

ORIGIN

SCIMS

SCIMS

SCIMS

SCIMS

SCIMS

19

DP 270249

SSM 122723 FD

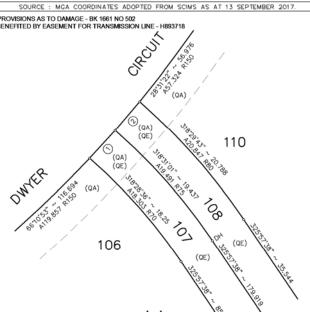
211

RMDH&W

PMID

316 16 25"~9.635

RMDH&W 280\*25\*50"~6.5



SHORT LINE TARLE

SHOW! CINC INDEC						
LINE BEARING DISTANCE ARC RADIUS						
1	42'20'08"	5	5	150		
2	40'25'33"	5	5	150		

#### SCHEDULE OF REFERENCE MARKS

REF.	BEARING	DISTANCE	DESCRIPTION	REMARKS
RM1	324"15"40"	2.825	RMGIP	
RM2	116"29'45"	4.804	RMGIP FD	DP 1022687
RM3	10"19"45"	0.455	RMCB FD	DP 230015
RM4	280'19'45"	0.455	RMCB FD	DP 230015
RM5	216'53'45"	1.02	RMCB FD	DP 523584
RM6	343*45'45"	1.02	RMCB FD	DP 523584
RM7	276*30*45"	0.8 (0.7 DEEP)	RMCB FD	DP 602309
RM8	276'30'	0.455	RMCB FD	DP 230015
RM9	195"12'20"	2.65	RMGIP	
RM10	97*28'	0.455	RMCB FD	DP 602309
RM11	92*35'30"	11.185	RMGIP FD	DP 874109
RM12	204'49'56"	4.91 & 18.7	RMDH&W's FD	DP 270249
RM13	186"18'30"	17.74	RMDH&W'S FD	DP 270249
	186'52'	4.34		

- (QA) EASEMENT FOR ENVIRONMENTAL SERVICES 5 WIDE
- EASEMENT FOR ACCESS, DRAINAGE OF WATER AND SERVICES (KK) - EASEMENT FOR DRAINAGE 3.05 WIDE (VIDE BOOK 1868 No.34)
- (XX) EASEMENT FOR DRAINAGE 3 WDE (DP 1066904)
- FASEMENT FOR FOR INDUSTRIAL SERVICES 10 WIDE, 25 WIDE
- AND VARIABLE (DP 1022687) - EASEMENT FOR DRAINAGE OF WATER VARIABLE WIDTH (DP 270249 DOC 9)
- (LL) EASEMENT FOR SLOPE (BOOK 2910 No. 768)

THIS IS SHEET 57 OF DP 270249 AND IT REPLACES SHEET 55 AS REGARDS LOT 105 AND IS AN ADDITIONAL SHEET

DP 270249 SEE SHEET 2 STREET 111 CIRCUIT 103 1.919Ha 18 DP 270249 DP 270249 SEE DIAGRAM 'C' 102 SHEET 2 DP 270249 প্ SSM 28484 FD 10.799 101 Ś DP 270249 110 5956m<sup>2</sup> ONKER SEE DIAGRAM 'A' RMGIP/ 273'58'30"~1.49 MURRAY 109 842850 5861m TOURLE DP 270249 106 1.513Ha 108 7103m SEE DIAGRAM 'B' SSM 44486 107 SHEET 2 5183m² -DP 524584 (Y) (AA) INDUSTRIAL SSM 14304 FD DETAIL PLAN SHEET 1 OF 2 SHEETS SURVEYOR PLAN OF SUBDIVISION OF LOT 105 DP 270249 LGA: NEWCASTLE REGISTERED Name: DAVID LUKE SULLIVAN DP270249 Locality: MAYFIELD WEST Date: 06/12/2017 2.3.2018 Reduction Ratio: 1:1250 Reference: 160365DPB ADDITIONAL SHEET 57

MCINTOSH

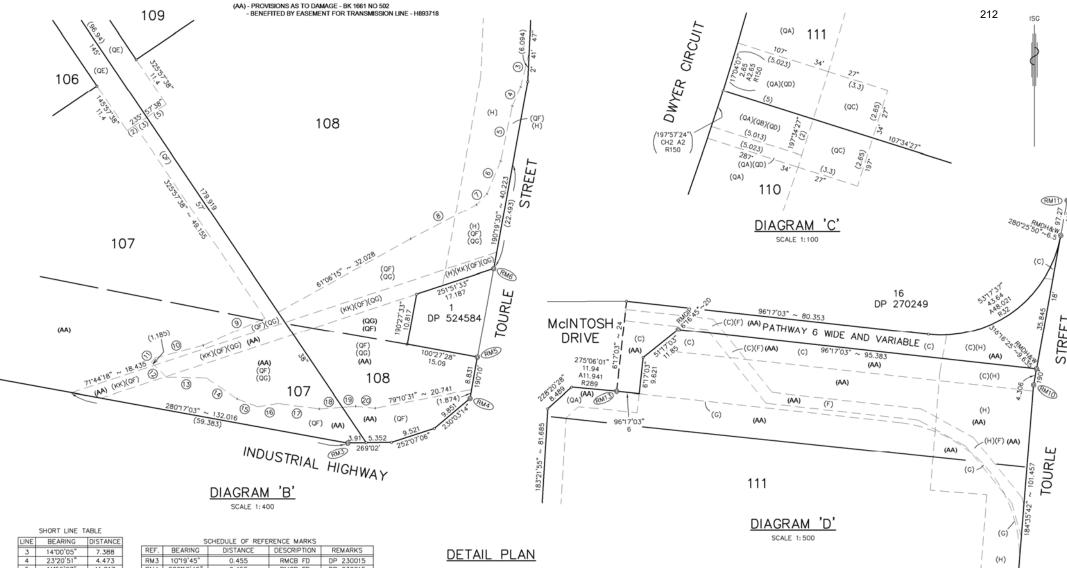
16

DRIVE

DP 270249<sub>6</sub>

SEE DIAGRAM 'D'

SHEET 2



LINE	BEARING	DISTANCE
3	14'00'05"	7.388
4	23'20'51"	4.473
-5	11'56'07"	11.817
6	22*34'29"	7.515
7	44'05'24"	3.206
8	62"27"40"	15.735
9	245'57'14"	17.361
10	25513'11"	10.544
11	219'05'45"	1.185
12	134*30'54"	4.43
13	91"15'53"	8.444
14	123'44'51"	7.855
15	110'32'46"	4.715
16	80"32"23"	4.29
17	97"35'50"	8.811
18	85*50'12"	4.876
19	85*50'12"	2.866
20	95*38'35"	4.142

REF.	BEARING	DISTANCE	DESCRIPTION	REMARKS	
RM3	10*19'45"	0.455	RMCB FD	DP 230015	
RM4	280'19'45"	0.455	RMCB FD	DP 230015	
RM5	216'53'45"	1.02	RMCB FD	DP 523584	
RM6	343'45'45"	1.02	RMCB FD	DP 523584	
RM10	97*28'	0.455	RMCB FD	DP 602309	
RM11	92*35'30"	11.185	RMGIP FD	DP 874109	
RM13	186'18'30"	17.74	RMDH&W'S FD	DP 270249	
	186'52'	4 34			

# SHEET 2 OF 2 SHEETS

- (QA) EASEMENT FOR ENVIRONMENTAL SERVICES 5 WIDE
- (QB) EASEMENT FOR ELECTRICITY AND OTHER PURPOSES 2 WIDE
- (QC) EASEMENT FOR ELECTRICITY AND OTHER PURPOSES 5.3 WIDE
- RIGHT OF WAY 5.3 WIDE
- EASEMENT FOR ACCESS, DRAINAGE OF WATER AND SERVICES
- EASEMENT FOR DRAINAGE OF WATER 3 WIDE & VARIABLE WIDTH
- (QG) RESTRICTION ON THE USE OF LAND

- EASEMENT FOR OVERHEAD SERVICES AND RELATED STRUCTURES 30 WDE AND VARIABLE (DP 1034764)
- EASEMENT FOR WATERMAIN 3 WIDE (DP 270249 DOC2)
- EASEMENT FOR INDUSTRIAL SERVICES 10 WIDE, 25 WIDE AND VARIABLE (DP 1022687)
- EASEMENT FOR UNDERGROUND ELECTRICITY CABLE AND ACCESS THERETO OVER EXISTING LINE OF CABLE (DP 270249 - DOC1)
- (KK) EASEMENT FOR DRAINAGE 3.05 WDE (VIDE BOOK 1868 No.34)

THIS IS SHEET 58 OF DP 270249 AND IT REPLACES SHEET 56 AS REGARDS LOT 105 AND IS AN ADDITIONAL SHEET

SURVEYOR Name: DAVID LUKE SULLIVAN Date: 06/12/2017 Reference: 160365DPB

PLAN OF SUBDIVISION OF LOT 105 DP 270249

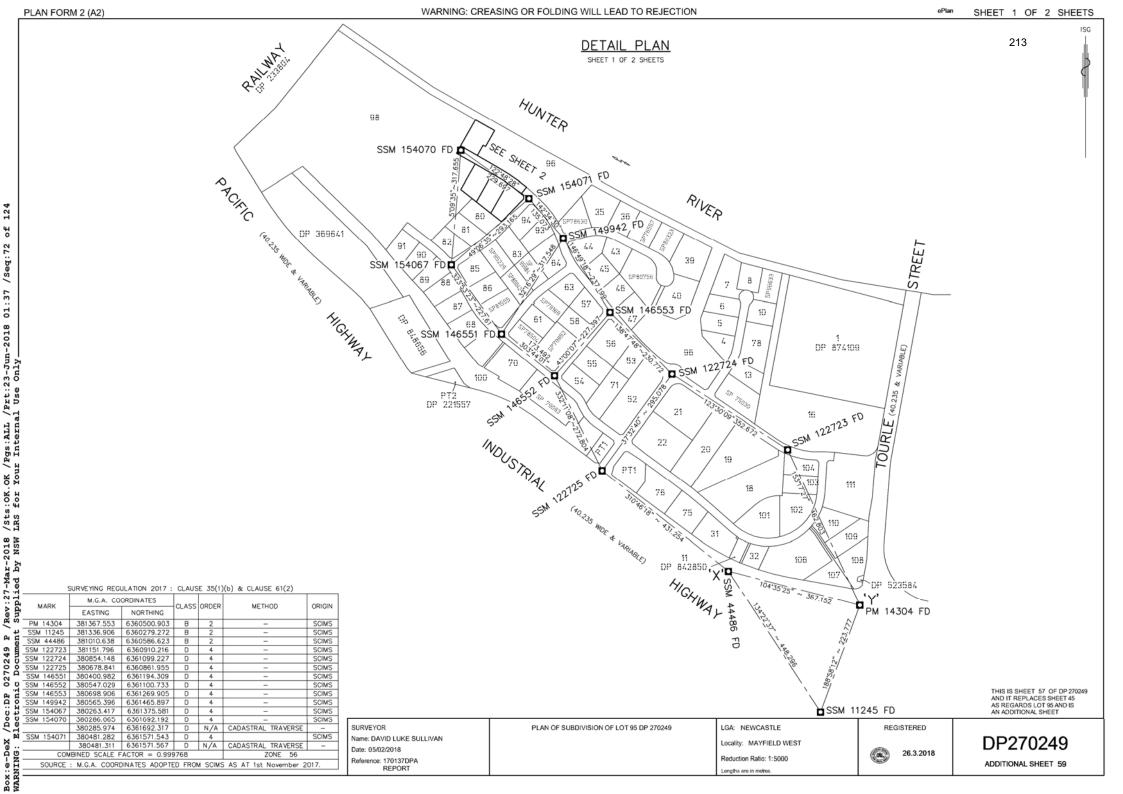
LGA: NEWCASTLE Locality: MAYFIELD WEST Reduction Ratio: 1:1250

REGISTERED 2.3.2018

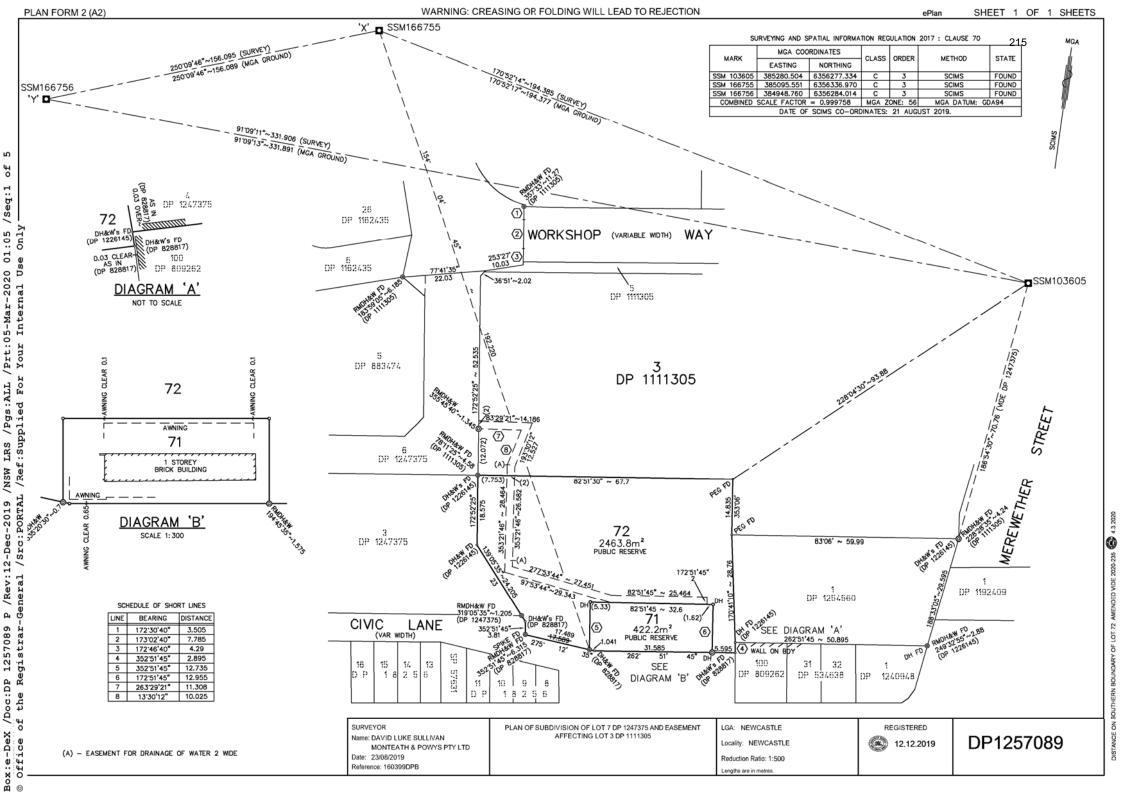
DP270249

STREET

ADDITIONAL SHEET 58



Plan of Subdivision of Lot 71 DP1257089 and Lot 72, DP1257089, Registered 12.12.2019. Appendix N:



Sheet 1 of 4 sheet(s) PLAN FORM 6 (2017) DEPOSITED PLAN ADMINISTRATION SHEET Office Use Only Office Use Only 12.12.2019 Registered: DP1257089 Title System: **TORRENS** PLAN OF SUBDIVISION OF LOT 7 DP1247375 LGA: Newcastle AND **EASEMENT** AFFECTING LOT Locality: Newcastle DP1111305 Parish: Newcastle County: Northumberland Survey Certificate Crown Lands NSW/Western Lands Office Approval I, David Luke Sullivan of Monteath & Powys Pty Ltd, a surveyor approving this plan certify that all necessary approvals in regard to the registered under the Surveying and Spatial Information Act 2002, certify allocation of the land shown herein have been given. that: \*(a) The land shown in the plan was surveyed in accordance with the Signature: Surveying and Spatial Information Regulation 2017, is accurate and Date: the survey was completed on 23 August 2019. \*(b) The part of the land shown in the plan (\*being/\*excluding) was File Number: ...... surveyed in accordance with the Surveying and Spatial Information Regulation 2017, the part surveyed is accurate and the survey was Office: completed on ..... the part not surveyed was compiled in accordance with that Regulation, or \*(c) The land shown in this plan was compiled in accordance with the Subdivision Certificate Surveying and Spatial Information Regulation 2017. FIONA DOWLER Datum Line: 'X' - 'Y' \*Authorised Person/\*General Manager/\*Accredited Cortifier, certify that Type: \*Urban/\*Rural the provisions of s.109J of the Environmental Planning and Assessment Act 1979 have been satisfied in relation to the proposed subdivision, new The terrain is \*Level-Undulating / \*Steep-Mountainous. road or reserve set out herein. Signature: Adulhuan Dated: 25/9/19 Signature: .... Accreditation number: Surveyor Identification No: 8621 Consent Authority: Newcastle City Council Surveyor registered under the Surveying and Spatial Information Act 2002 Date of endorsement: 25th OCTOBER 2019 Subdivision Certificate number: 9532 File number: DA2018/00578 \*Strike out inappropriate words. \*\*Specify the land actually surveyed or specify any land shown in the plan that is not the subject of the survey. \*Strike through if inapplicable. Plans used in the preparation of survey/compilation. Statements of intention to dedicate public roads, create public reserves and drainage reserves, acquire/resume land. DP1240948 Pursuant to Section 88B of the Conveyancing Act 1919, it is intended DP1111305 to create: DP828817 Easement for Drainage of Water 2 Wide. DP1226145 IT IS INTENDED TO DEDICATE LOT 71 AND 72 TO THE PUBLIC AS PUBLIC RESERVE Signatures, Seals and Section 88B Statements should appear on Surveyor's Reference: 160399DPB PLAN FORM 6A

PLAN FORM 6A (2017)

## **DEPOSITED PLAN ADMINISTRATION SHEET**

Sheet 2 of 4 sheet(s)

Office Use Only

Registered:



12.12.2019

Office Use Only

DP1257089

PLAN OF SUBDIVISION OF LOT 7 DP1247375 AND EASEMENT AFFECTING LOT 3 DP1111305

Subdivision Certificate number: 9532

Date of Endorsement: 25th OCTOBER 2019

This sheet is for the provision of the following information as required:

- A schedule of lots and addresses See 60(c) SSI Regulation 2017
- Statements of intention to create and release affecting interests in accordance with section 88B Conveyancing Act 1919
- Signatures and seals- see 195D Conveyancing Act 1919
- Any information which cannot fit in the appropriate panel of sheet 1 of the administration sheets.

### **Schedule of Street Addresses**

Lot	Street Number	Street Name	Street Type	Suburb
71		Hunter	Street	Newcastle
72	430	Hunter	Street	Newcastle
3/1111305	N/A	Workshop	Way	Newcastle

If space is insufficient use additional annexure sheet

Surveyor's Reference: 160399DPB

ePlan

PLAN FORM 6A (2017) **DEPOSITED PLAN ADMINISTRATION SHEET** Sheet 3 of 4 sheet(s) Office Use Only Office Use Only 12.12.2019 Registered: DP1257089 PLAN OF SUBDIVISION OF LOT 7 DP1247375 **EASEMENT AFFECTING** DP1111305 This sheet is for the provision of the following information as required: A schedule of lots and addresses - See 60(c) SSI Regulation 2017 Subdivision Certificate number: 9533 Statements of intention to create and release affecting interests in Date of Endorsement: 25th October 2019 accordance with section 88B Conveyancing Act 1919 Signatures and seals- see 195D Conveyancing Act 1919 Any information which cannot fit in the appropriate panel of sheet 1 of the administration sheets. Signed for and on behalf of Hunter and Central Coast Development Corporation (ABN: 94 14 688 782 063) by delegation without assuming any personal liability and I hereby certify that I have no such notice of the revocation of such delegation and ) in the presence of: Signature of Witness Print Name of Witness Hone Ysuckle Or Newcostle 2300 If space is insufficient use additional annexure sheet Surveyor's Reference: 160399DPB

ePlan

PLAN FORM 6A (2017)

## **DEPOSITED PLAN ADMINISTRATION SHEET**

Sheet 4 of 4 sheet(s)

Registered:



12.12.2019

Office Use Only

Office Use Only

# DP1257089

PLAN OF SUBDIVISION OF LOT 7 DP1247375 **EASEMENT AFFECTING** DP1111305

Subdivision Certificate number: 9532

Date of Endorsement: 25th COORER 2019

This sheet is for the provision of the following information as required:

- A schedule of lots and addresses See 60(c) SSI Regulation 2017
- Statements of intention to create and release affecting interests in accordance with section 88B Conveyancing Act 1919
- Signatures and seals- see 195D Conveyancing Act 1919
- Any information which cannot fit in the appropriate panel of sheet 1 of the administration sheets.

**Executed** on behalf of **Newcastle City Council** by its Authorised Delegate pursuant to Section 377 of Local Government Act 1993 in the presence of an eligible witness.

Jracey Webb Signature of Witness

TRACEY WESS
Full Name of Witness

FIONA DOWLER

Full Name of Authorised Delegate

C/- 12 STEWART AVE NEWCASTLE

Address of Witness

DEVELOPMENT OFFICER Newcastle City Council

Authority of Authorised Delegate

If space is insufficient use additional annexure sheet

Surveyor's Reference: 160399DPB